

Agreement No. CE 60/2017 (EP)

Environmental Team for Tung Chung New Town Extension (East) -Design and Construction

Monthly Environmental Monitoring & Audit Report for May 2022

ERM

2509, 25/F One Harbourfront 18 Tak Fung Street Hunghom, Kowloon Hong Kong T: 2271 3000 F: 3015 8052 www.erm.com



Agreement No. CE60/2017 (EP) Environmental Team for Tung Chung New Town Extension (East) – Design and Construction

Monthly Environmental Monitoring & Audit Report for May 2022

Revision 1

Document Code: 0445700_Monthly EM&A May 2022_v1.docx

Environmental Resources Management

2509, 25/F, One Harbourfront 18 Tak Fung Street Hunghom, Kowloon Hong Kong Telephone: (852) 2271 3000 Facsimile: (852) 3015 8052 E-mail: post.hk@erm.com http://www.erm.com

Client:		Project	No:		
Civil Eng	gineering and Development Department	04457	00		
Summary		Date:			
		14 Jur	ne 2022		
		Approv	ed by:		
This document presents the Monthly EM&A Report for May 2022 for Environmental Team for Tung Chung New Town Extension (East) – Design and Construction (Agreement No. CE 60/2017 [EP]).		1-li			
		Craig Partne	A. Reid r		
1	Monthly EM&A Report (for May 2022)	KS	RC	CAR	14/6/22
Revision	Description	By	Checked	Approved	Date
This report has been prepared by Environmental Resources Management the trading name of 'ERM Hong-Kong, Limited', with all reasonable skill, care and diligence within the terms of the Contract with the client, incorporating our General Terms and Conditions of Business		Distribu	tion		BSI
and taking account of the resources devoted to it by agreement with the client.		Internal		CT IC.	AS 18001:2007
We disclaim any responsibility to the client and others in respect of any matters outside the scope of the above.			Public	Certificat	e No. OHS 515956
This report is confidential to the client and we accept no responsibility of whatsoever nature to third parties to whom this report, or any part thereof, is made known. Any such party relies on the report at their own risk.			Confidentia		9 9001 : 2008 ate No. FS 32515





Tung Chung New Town Extension

Environmental Certification Sheet for Environmental Permit No. EP-519/2016

Reference Document/Plan

Document/Plan to be Certified:	Monthly Environmental Monitoring & Audit Report for May 2022 (Revision 1)
Date of Report:	14 June 2022

Reference EP Condition

Environmental Permit Condition:

Condition 3.5

The Permit Holder shall submit 4 hard copies and 1 electronic copy of Monthly EM&A Reports for the construction stage of the Project to the Director, within 2 weeks after the end of the reporting month. The monthly EM&A Reports shall include an executive summary of all environmental audit results, together with actions taken in the event of non-compliance (exceedances) of the environmental quality performance limits (Action and Limit Levels), complaints received and emergency events relating to violation of environmental legislation (such as illegal dumping and landfilling). The submissions shall be certified by the ET Leader and verified by the IEC as having complied with the requirements as set out in the updated EM&A Manual before submission to the Director. Additional copies of the Monthly EM&A Reports shall be provided upon request by the Director.

ET Certification

I hereby certify that the above referenced document/plan complies with the above referenced condition of EP-519/2016

Kelvin So Environmental Team Leader

felinto

Date:

14 June 2022



Your Ref.

Our Ref. 198377-0517

Date 14 June 2022

Sustainable Lantau Office Civil Engineering and Development Department 13/F, North Point Government Offices 333 Java Road, North Point Hong Kong

Attention: Mr. Vincent CHOW/ Mr. K.T. WO

Dear Sir,

Agreement No. CE 59/2017 (EP) Independent Environmental Checker for Tung Chung New Town Extension – Investigation Monthly Environmental Monitoring & Audit Report for May 2022 for TCE

We refer to the Monthly Environmental Monitoring & Audit Report for May 2022 for Tung Chung New Town Extension (East) (TCE) dated June 2022 and certified by the Environmental Team (ET) Leader of TCE on 14 June 2022. Please note the submission is hereby verified, in accordance with the requirement stipulated in Condition 3.5 of EP-519/2016.

Should you have any query, please feel free to contact the undersigned at 2608 7314 (<u>chuawo@binnies.com</u>) or our Edward Lau at 6848 5737 (<u>iec.tcnte@gmail.com</u> or <u>lauky@binnies.com</u>).

Yours faithfully, for and on behalf of BINNIES HONG KONG LIMITED

MANUEL CHUA INDEPENDENT ENVIRONMENTAL CHECKER

cc: ET Leader / TCE – ERM (Attn: Mr. Kelvin So) [by Email: <u>Kelvin.So@erm.com</u>] PM / TCE – AECOM (Attn: Mr. Chris Cheung) [by Email: <u>crec1@tce-aecom.com</u>]

(a)

binnieshk@binnies.com

 Binnies Hong Kong Limited
 43/F, AIA Kowloon Tower, 100 How Ming Street, Kwun Tong, Kowloon, Hong Kong 賓尼斯工程顧問有限公司
 香港九龍觀塘巧明街 100 號友邦九龍大樓 43 樓

+852 2601 3988



Member of the Association of Consulting Engineer of Hong Kong

By Post



+852 2601 1000

	ABBREVIATIONS	1
	EXECUTIVE SUMMARY	1
1	INTRODUCTION	1
1.1	BACKGROUND	1
1.2	SCOPE OF THE EM&A REPORT	2
1.3	ORGANIZATION STRUCTURE	2
1.4	SUMMARY OF CONSTRUCTION WORKS	4
1.5	SUMMARY OF EM&A PROGRAMME REQUIREMENTS	7
1.6	STATUS OF STATUTORY ENVIRONMENTAL COMPLIANCE WITH THE	
	Environmental Permit	10
1.7	STATUS OF OTHER STATUTORY ENVIRONMENTAL REQUIREMENTS	10
2	EM&A RESULTS FOR TUNG CHUNG EAST	11
2.1	AIR QUALITY	11
2.2	NOISE MONITORING	12
2.3	WATER QUALITY MONITORING	15
2.4	PRESERVED/TRANSPLANTED PLANT SPECIES OF CONSERVATION IMPORTAN	CE
	Monitoring	17
2.5	SOFT SHORE ECOLOGICAL MONITORING	18
2.6	EM&A SITE INSPECTION	18
2.7	WASTE MANAGEMENT STATUS	22
2.8	IMPLEMENTATION STATUS OF ENVIRONMENTAL MITIGATION MEASURES	22
2.9	SUMMARY OF EXCEEDANCES OF THE ENVIRONMENTAL QUALITY PERFORMA	NCE
	LIMIT	22
2.10	SUMMARY OF COMPLAINTS, NOTIFICATION OF SUMMONS AND SUCCESSFUL	
	PROSECUTIONS	23
3	FUTURE KEY ISSUES	24
3.1	CONSTRUCTION PROGRAMME FOR THE COMING MONTH	24
3.2	MONITORING SCHEDULE FOR THE COMING MONTH	28
4	CONCLUSION AND RECOMMENDATION	29

ANNEXES

- ANNEX A PROJECT ORGANISATION
- ANNEX B ENVIRONMENTAL MITIGATION IMPLEMENTATION SCHEDULE
- ANNEX C STATUS OF SUBMISSIONS AND IMPLEMENTATION STATUS OF MITIGATION MEASURES UNDER EP
- ANNEX D STATUS OF STATUTORY ENVIRONMENTAL REQUIREMENTS
- ANNEX E AIR QUALITY
- ANNEX E1 CALIBRATION CERTIFICATES
- ANNEX E2 MONITORING SCHEDULE
- ANNEX E3 MONITORING RESULTS
- ANNEX E4 EVENT AND ACTION PLAN
- ANNEX F NOISE
- ANNEX F1 CALIBRATION CERTIFICATES
- ANNEX F2 MONITORING SCHEDULE
- ANNEX F3 MONITORING RESULTS
- ANNEX F4 EVENT AND ACTION PLAN
- ANNEX G WATER QUALITY
- ANNEX G1 CALIBRATION CERTIFICATES
- ANNEX G2 MONITORING SCHEDULE
- ANNEX G3 MONITORING RESULTS
- ANNEX G4 EVENT AND ACTION PLAN
- ANNEX H PRESERVED/TRANSPLANTED PLANT SPECIES OF CONSERVATION IMPORTANCE MONITORING
- ANNEX H1 PRESERVED PLANT SPECIES OF CONSERVATION IMPORTANCE MONITORING
- ANNEX H2 TRANSPLANTED PLANT SPECIES OF CONSERVATION IMPORTANCE MONITORING
- ANNEX I CUMULATIVE STATISTICS ON EXCEEDANCES, ENVIRONMENTAL COMPLAINTS, NOTIFICATION OF SUMMONS AND STATUS OF PROSECUTIONS
- ANNEX J MONITORING SCHEDULE FOR THE NEXT REPORTING PERIOD

ABBREVIATIONS

C&D	Construction and Demolition		
CAP	Contamination Assessment Plan		
CEDD	Civil Engineering and Development Department		
CWD	Chinese White Dolphin		
DCM	Deep Cement Mixing		
DO	Dissolved Oxygen		
EIA	Environmental Impact Assessment		
EIAO	Environmental Impact Assessment Ordinance		
EIS	Ecologically Important Stream		
EM&A	Environmental Monitoring and Audit		
EP	Environmental Permit		
EPD	Environmental Protection Department		
ER	Engineer's Representative		
ERM	ERM-Hong Kong, Limited		
ET	Environmental Team		
HVS	High Volume Sampler		
IEC	Independent Environmental Checker		
PDA	Planned Development Area		
PME	Powered Mechanical Equipment		
QPME	Quality Powered Mechanical Equipment		
RAP	Remediation Action Plan		
RR	Remediation Report		
RTTM	Real Time Tracking and Monitoring		
SS	Suspended Solid		
ТСВ	Tung Chung Bay		
TCE	Tung Chung East		
TCNTE	Tung Chung New Town Extension		
TCW	Tung Chung West		
The Project	Tung Chung New Town Extension (East)		
THW	Tai Ho Wan		
TSP	Total Suspended Particulate		
	Updated Environmental Monitoring and Audit Manual		
Updated for Tung Chung New Town Extension prepared by			
EM&A Manual	under Agreement No. CE 60/2017 (EP) and deposited to		
	EPD under Environmental Permit No. EP-519/2016		

EXECUTIVE SUMMARY

Tung Chung New Town Extension (TCNTE) is one of the major initiatives under the Government's multi-pronged approach to increase land supply to meet Hong Kong's medium- to long-term needs for housing, economic and social developments. The Environmental Impact Assessment (EIA) Report for TCNTE (Register No. AEIAR-196/2016) was approved on 8 April 2016 and the Environmental Permit (EP) No. EP-519/2016, covering the construction and operation of TCNTE, was granted on 9 August 2016. The EIA Report and EP cover both Tung Chung East (TCE) and Tung Chung West (TCW). ERM-Hong Kong, Limited (ERM) is commissioned to undertake the role of Environmental Team (ET) for the construction and operation of TCE Project ("the Project") in accordance with the requirements specified in the EP, Updated Environmental Monitoring and Audit (EM&A) Manual, EIA Report of the TCNTE project and other relevant statutory requirements.

The construction of the Contract No. NL/2017/03 - Tung Chung New Town Extension – Reclamation and Advance Works ("Contract 1") at TCE commenced on 9 July 2018.

The construction of the Contract No. NL/2020/02 - Tung Chung New Town Extension – Salt Water Supply System ("Contract 2") at TCE commenced on 4 September 2021.

The construction of the Contract No. NL/2020/03 - Tung Chung New Town Extension – Major Infrastructure Works in Tung Chung East ("Contract 3") at TCE commenced on 5 November 2021.

The construction of the Contract No. NL/2020/07 - Tung Chung New Town Extension – Tai Ho Interchange ("Contract 7") at TCE commenced on 15 March 2022.

This is the Monthly EM&A report presenting the EM&A works carried out during the period from 1 to 31 May 2022 for the TCE Project in accordance with the Updated EM&A Manual.

A summary of monitoring and audit activities conducted in the reporting period is listed below:

Air Quality Monitoring	5 sessions
Noise Monitoring	5 sessions
Water Quality Monitoring	13 sessions
Preserved Plant Species Monitoring	1 session
Transplanted Plant Species Monitoring	4 session

Environmental Site Inspection

-	Contract 1	4 sessions
-	Contract 2	4 sessions
-	Contract 3	4 sessions
-	Contract 7	5 sessions

Environmental Management Meeting

-	Contract 1	1 session
-	Contract 2	1 session
-	Contract 3	1 session
-	Contract 7	1 session

Environmental auditing works, including weekly site inspections of construction works conducted by the ET, audit of works vessels, audit of implementation of Complaint Management Plan, Dolphin Watching Plan, Works Vessel Travel Route Plan, Silt Curtain Deployment Plan, Spill Response, Waste Management Plan and Detailed Preservation and/or Translocation of Plant Species of Conservation Importance were conducted in the reporting period. Based on the audit results and the observation for the reporting period, environmental pollution control and mitigation measures for the Project were properly implemented.

Breaches of Action and Limit Levels for Air Quality

No exceedance of Action and Limit Levels was recorded for construction air quality monitoring in the reporting period.

Breaches of Action and Limit Levels for Noise

No exceedance of Limit Levels was recorded for construction noise monitoring in the reporting period. However, two (2) Action Level were triggered from two (2) environmental complaints related to noise nuisance in the reporting period. Investigations were conducted for the exceedances in accordance with the Event and Action Plan.

Breaches of Action and Limit Levels for Water Quality

No exceedance of Action and Limit Levels was recorded for water quality impact monitoring in the reporting period.

Soft Shore Ecological Monitoring

No impact soft shore ecological monitoring at Tung Chung Bay and Tai Ho Wan was scheduled during the reporting period.

Environmental Complaints, Non-compliance & Summons

There was no notification of summons or prosecution recorded in the reporting period.

Three (3) environmental complaints related to Contract 3 were received in the reporting period. Investigations were conducted for the environmental complaints in accordance with the complaint handling process as stated in the Complaint Management Plan.

Reporting Change

There was no reporting change in the reporting period.

Key Issues For The Coming Month

Potential environmental impacts arising from the upcoming construction activities in the next reporting period of June 2022 are mainly associated with dust emission, noise from barge and plant operation during normal working hours and restricted hours, elevation in SS due to marine filling works, disturbance to Chinese White Dolphin (CWD) during marine works, handling and storage of C&D materials generated from construction activities, efficiency of wastewater and drainage management and tree protection. The ET will keep track on the construction works to confirm compliance of environmental requirements and the proper implementation of all necessary mitigation measures. The ET will also recommend to the Contractor about the environmental toolbox topics on the abovementioned key issues for the coming month.

1 INTRODUCTION

1.1 BACKGROUND

Tung Chung New Town Extension (TCNTE) is one of the major initiatives under the Government's multi-pronged approach to increase land supply to meet Hong Kong's medium- to long-term needs for housing, economic and social developments. The Environmental Impact Assessment (EIA) Report for TCNTE (Register No. AEIAR-196/2016) was approved on 8 April 2016 and the Environmental Permit (EP) No. EP-519/2016, covering the construction and operation of TCNTE, was granted on 9 August 2016. The EIA Report and EP cover both Tung Chung East (TCE) and Tung Chung West (TCW).

ERM-Hong Kong, Limited (ERM) is commissioned to undertake the role of Environmental Team (ET) for the construction and operation of TCE Project ("the Project") in accordance with the requirements specified in the EP, Updated Environmental Monitoring and Audit (EM&A) Manual ⁽¹⁾, EIA Report of the TCNTE project ⁽²⁾ and other relevant statutory requirements.

The TCNTE comprises the following elements:

- (a) TCE Project
- 1. Reclamation of the seabed by a non-dredged method at TCE to form a total of about 130 hectares of land;
- 2. Construction of about 4.9 kilometers of seawalls, with an eco-shoreline, three drainage box culvert outfalls, three circulation drains and a seawater intake at TCE;
- 3. Provision of infrastructure for Tung Chung Area 58, including construction of a single two-lane road with a footpath and the associated utility works;
- 4. Construction of proposed open space;
- Construction of roads, footpaths, cycle tracks and the associated junction / road improvement works;
- 6. Engineering infrastructure works covering drainage, sewerage, waterworks (including a fresh water service reservoir, a salt water service reservoir and a salt water pumping station), common utility tunnels and landscaping works; and

ERM (2018a). Updated Environmental Monitoring and Audit Manual for Tung Chung New Town Extension. Deposited to EPD under EP-519/2016

⁽²⁾ Arup (2015). Environmental Impact Assessment Report for Tung Chung New Town Extension. Deposited to EPD under Register No. AEIAR-196/2016

- 7. Implementation of environmental mitigation measures and environmental monitoring and audit programme for the works.
- (b) TCW Project
- 1. Site formation works at TCW;
- 2. Construction of proposed open space;
- 3. Construction of the River Park including a visitor centre at TCW; and
- 4. Construction of sustainable urban drainage systems at TCW.

The locations of Contracts 1, 2, 3 and 7 are shown in *Figure 1.1* to *1.4*. The construction and the reclamation related marine works of Contract 1 commenced on 9 and 13 July 2018, respectively. The construction of Contracts 2, 3 and 7 commenced on 4 September 2021, 5 November 2021 and 15 March 2022, respectively.

1.2 SCOPE OF THE EM&A REPORT

This is the Monthly EM&A Report for the TCE Project which summarises the key findings of the EM&A programme during the reporting period from 1 to 31 May 2022 for the construction works.

1.3 ORGANIZATION STRUCTURE

The organization structure of the Project is shown in *Annex A*. The key personnel contact names and contact details are summarized in *Table 1.1* below.

Table 1.1Contact Information of Key Personnel

Party	Position	Name	Telephone
Environmental Team	ET Leader	Kelvin So	3894 9504
(ET)	Deputy ET Leader	Raymond Chow	3894 9509
(ERM-Hong Kong,	Deputy ET Leader	Candy Wong	3894 9508
Limited)			
Independent	IEC	Manuel Chua	3894 9501
Environmental Checker	Deputy IEC	Edward Lau	3894 9502
(IEC)			
(Binnies Hong Kong			
Limited)			
Contract No. NL/2017/03	- Tung Chung New Tov	vn Extension – Reclama	tion and Advance
Works (Contract 1)			
Civil Engineering and	Senior Geotechnical	C H Yan	3894 9702
Development	Engineer		
Department			
	Marine Conservation	Wo King Tai	3894 9707
	Officer		

Engineer's	Principal Resident	Frankie Fan	3894 9603
Representative	Engineer		
(ER)	Chief Resident	Chris Cheung	3894 9604
(AECOM Asia Company	Engineer		
Limited)	Senior Resident	Chris Chow	3894 9651
	Engineer		
	Senior Resident	Edwin Fu	3894 9644
	Engineer		
	Resident Engineer	Nelson Ling	3894 9647
	Senior Inspector of	C K Liu	3894 9733
	Works		
Contractor	Site Agent	David Wong	9653 8635
(Build King - SCT Joint	Civil Division Head	Marco Chan	9257 7033
Venture)	Environmental Officer	Issac Wong	9873 8968
	24-hour Complaint	-	9862 2910
	Hotline		

Contract No. NL/2020/02 - Tung Chung New Town Extension – Salt Water Supply System (Contract 2)

(Contract 2)			
Civil Engineering and	Senior Engineer	Patrick C Y Yeung	2231 4435
Development	Electrical &	Samson K L Yip	2231 4460
Department	Mechanical Engineer		
Engineer's	Principal Resident	Frankie Fan	3894 9603
Representative	Engineer		
(ER)	Senior Resident	Sunny Ng	3894 9605
(AECOM Asia Company	Engineer		
Limited)	Senior Resident	Vincent Leung	3894 9645
	Engineer		
	Resident Engineer	Terence Chan	3894 9683
	Senior Inspector of	Wong Ting Yu	3894 9706
	Works		
Contractor	Construction Manager	Ambrose Kwong	6198 7787
(China Geo-Engineering	Site Agent	Timothy Lo	9661 2662
Corporation)	Construction Team	Edward Mok	6498 4306
	Leader		
	Environmental Officer	Dixon Lee	6100 1005
	24-hour Complaint	-	5484 9233
	Hotline ^(a)		

Contract No. NL/2020/03 - Tung Chung New Town Extension – Major Infrastructure Works	
in Tung Chung East (Contract 3)	

In rung chung Lust (Con	in act of		
Civil Engineering and	Senior Engineer	Eddie W C Lam	2231 4445
Development	Engineer	Timothy H M Chan	2231 4473
Department			
	Senior Engineer	Vincent S H Chow	2231 4426
	Engineer	Colin K C Wong	2231 4417
	Engineer	Wing Chen	3894 9704
Engineer's	Principal Resident	Frankie Fan	3894 9603
Representative	Engineer		
(ER)	Senior Resident	Boris Lo	3894 9650
(AECOM Asia Company	Engineer		
Limited)	Resident Engineer	David Li	3894 9684
·	0		
	Resident Engineer	Carl Yu	3894 9671
	0		

	Senior Inspector of Works	Douglas Ng	3894 9737
Contractor	Construction Manager	Cheung Siu Lun	2272 3680
(Build King Civil	Site Agent	Paul Lui	9095 7922
Engineering Limited)	Deputy Site Agent	Aldous Lo	9225 0368
	Construction Team	Ken Yau	9197 2219
	Leader		
	Environmental Officer	Allen Wong	6012 2643
	24-hour Complaint	-	9806 0726
	Hotline ^(a)		

Contract No. NL/2020/07 - Tung Chung New Town Extension – Tai Ho Interchange					
(Contract 7)					
Civil Engineering and	Senior Engineer	Phoebe Tang	2231 4423		
	г ·		0001 4440		

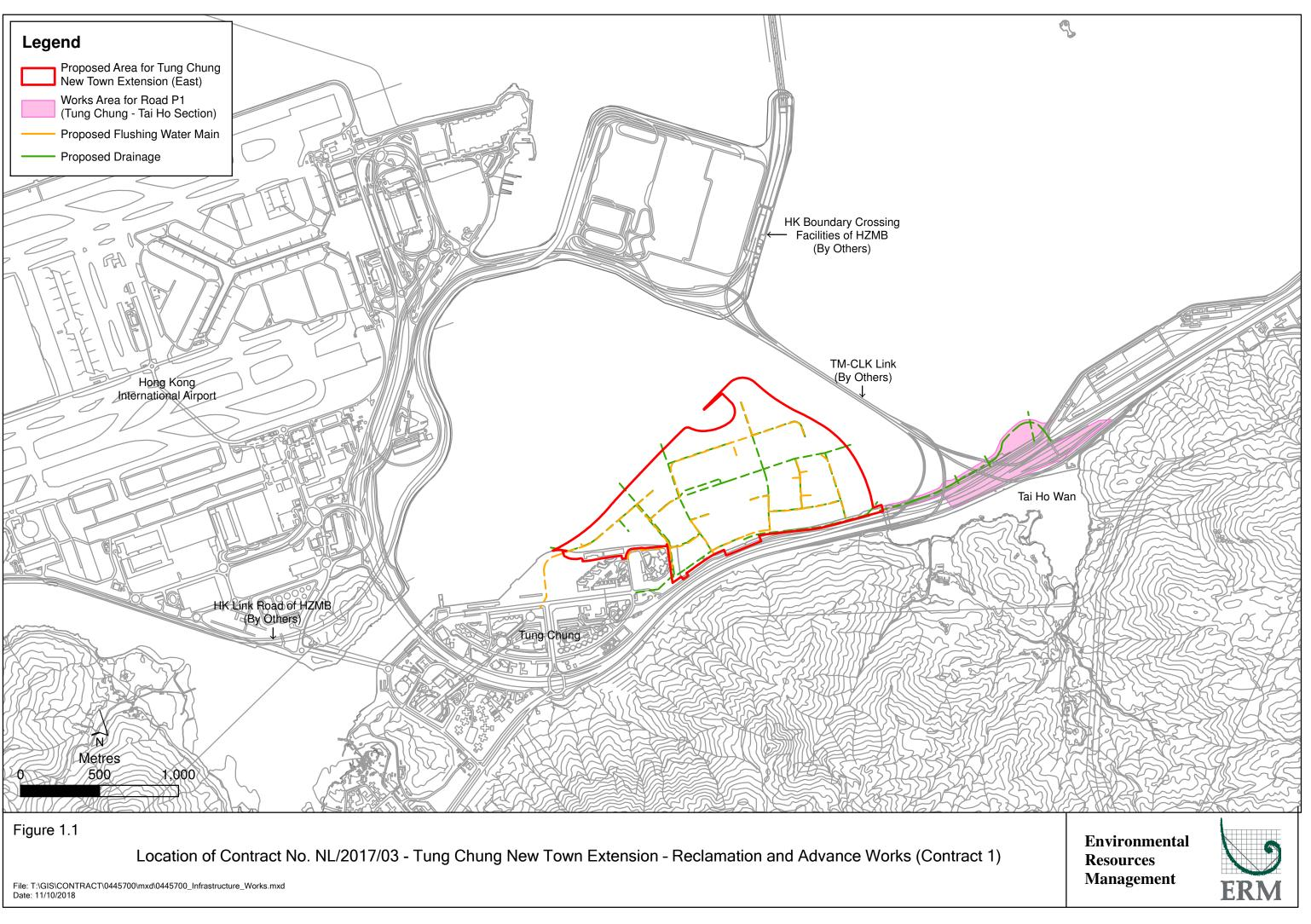
	Berner Engineer	1 1100000 1 11116	
Development	Engineer	Matthew Ng	2231 4449
Department	Engineer	Candy Lau	2231 4420
Engineer's	Principal Resident	Frankie Fan	3894 9603
Representative (ER)	Engineer		
(AECOM Asia Company Limited)	Senior Resident Engineer	Kelvin Kwan	3894 9641
,	Senior Resident Engineer	Brian Li	3894 9556
	Resident Engineer	Kingsley Ho	3894 9552
	Resident Engineer	Carl Yu	3894 9671
	Senior Inspector of	Douglas Ng	3894 9554
	Works	0 0	
Contractor	Site Agent	Hon Yee	9090 3109
(Build King Civil	Deputy Site Agent	Vincent Kwan	9833 1313
Engineering Limited)	Construction Team	Vincent Lo	9883 9229
	Leader		
	Environmental Officer	Nash Wong	9810 1946
	24-hour Complaint	-	5976 1853
	Hotline ^(a)		

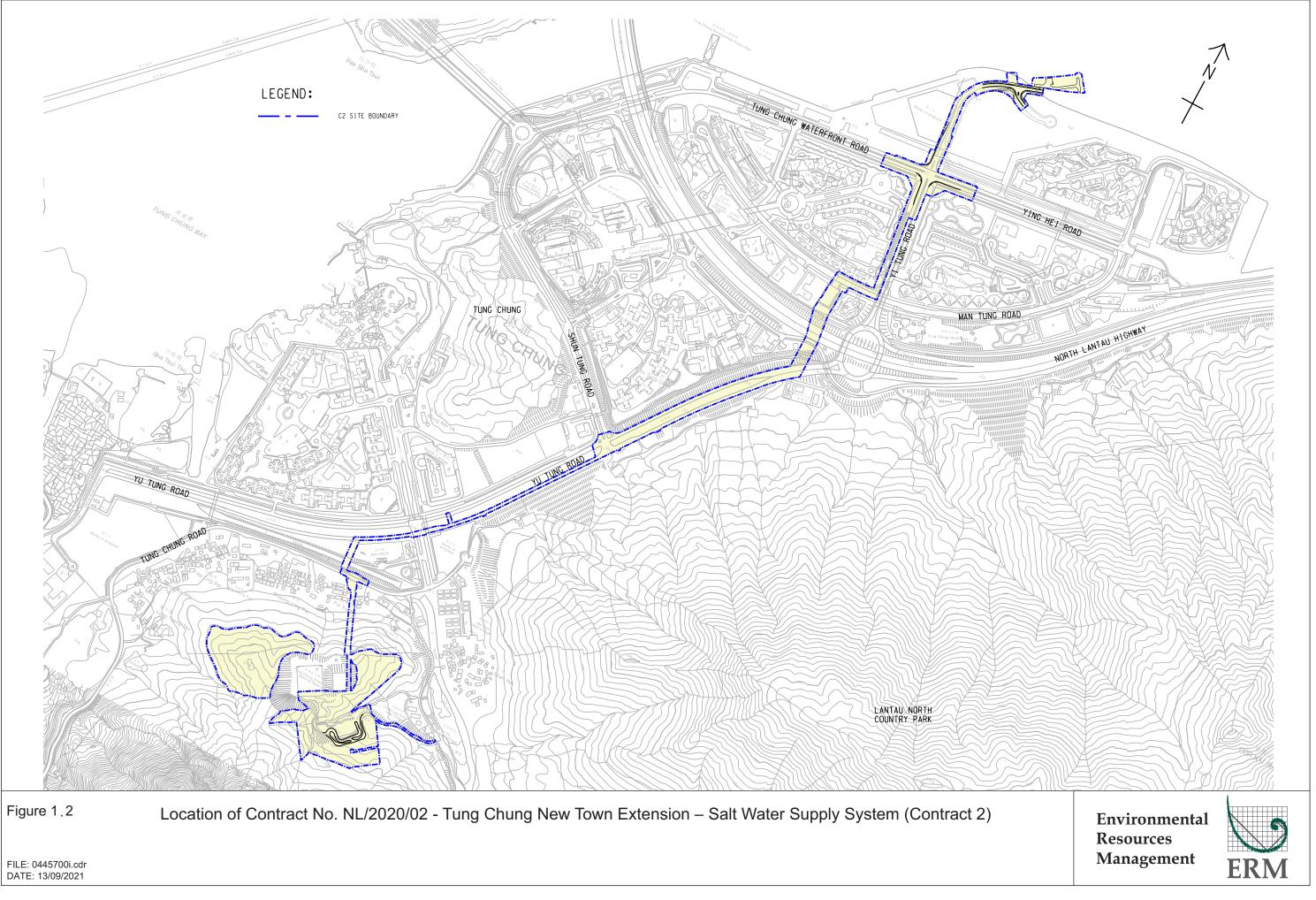
Note:

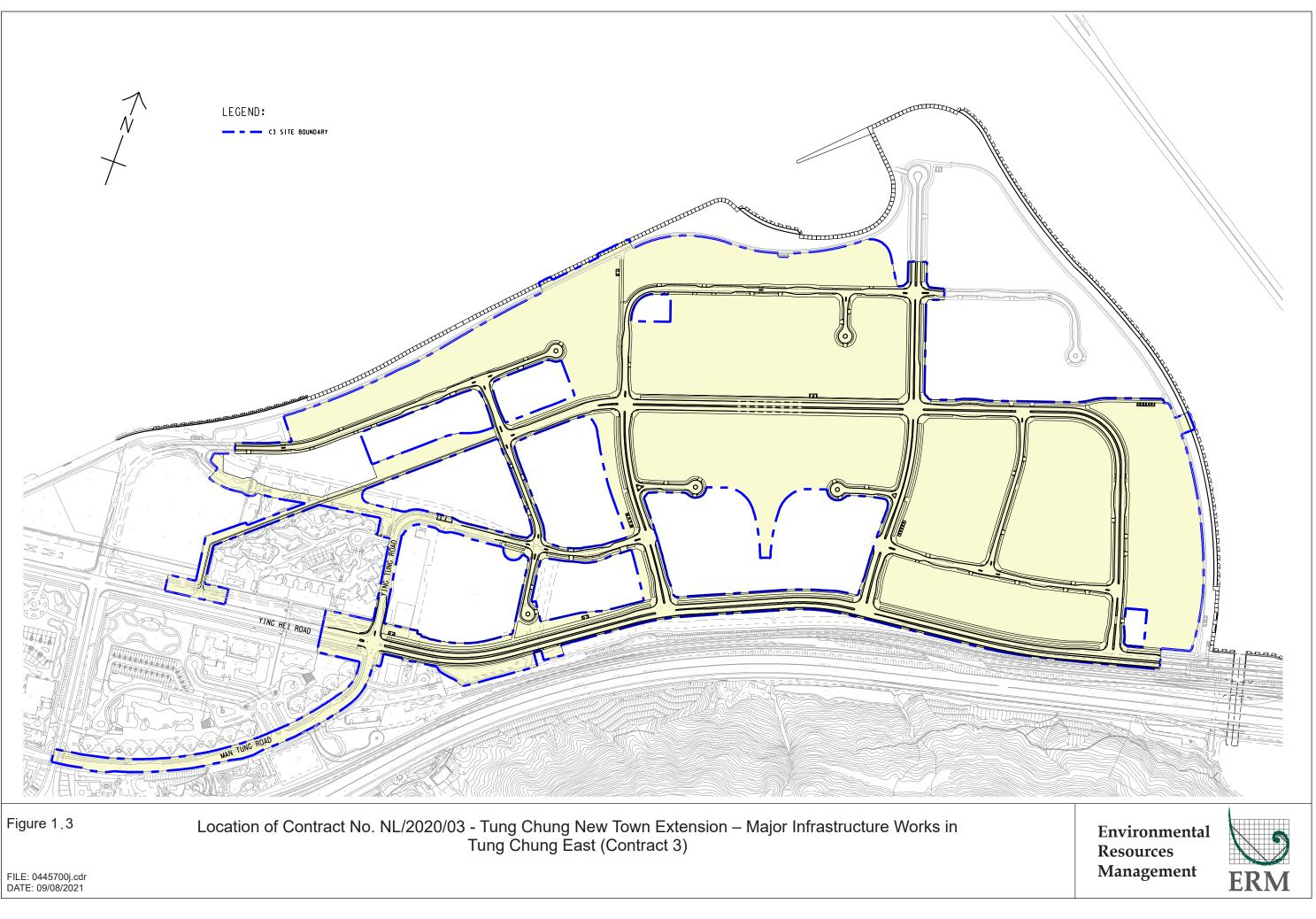
(a) The 24-hour complaint hotline is subjected for approval.

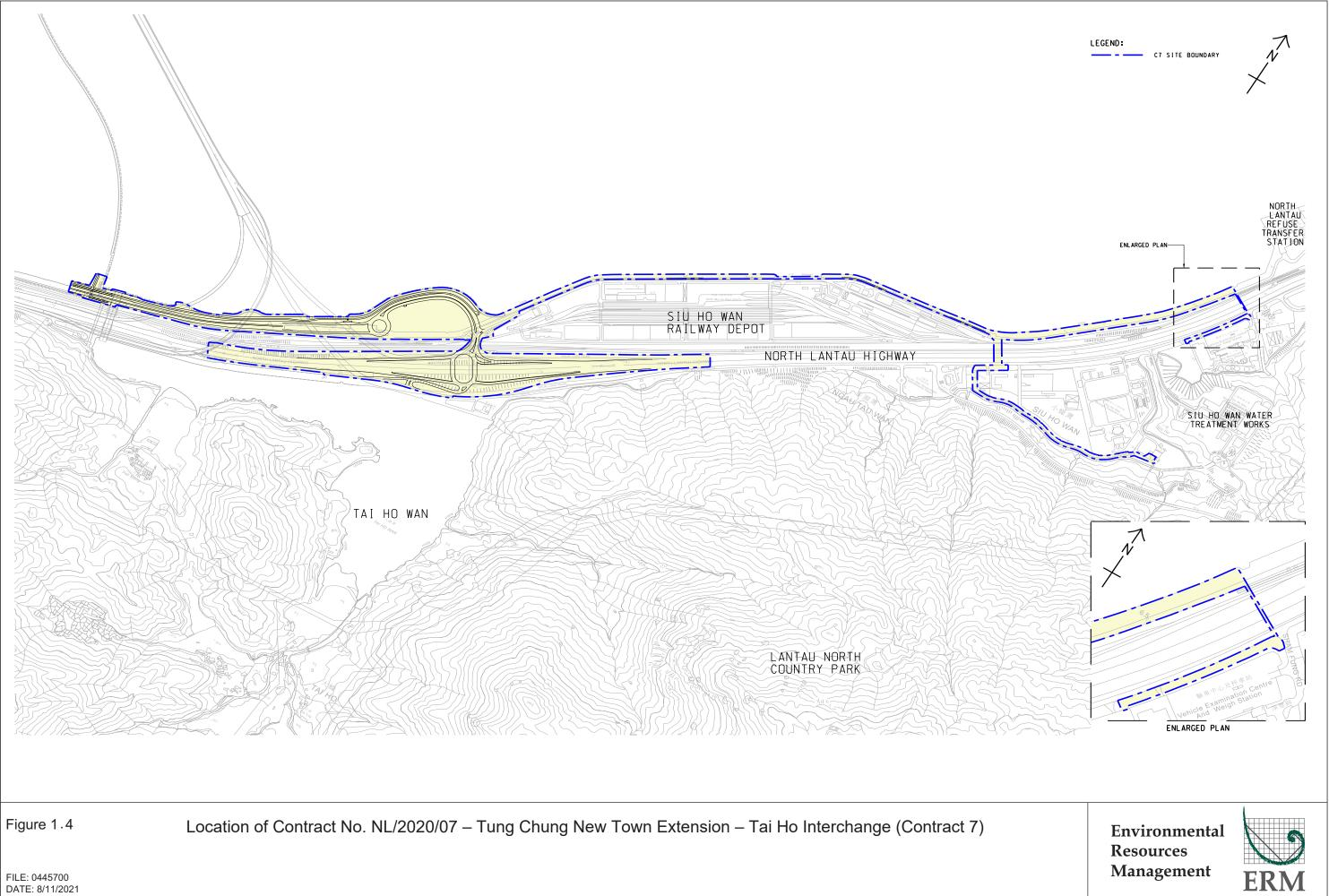
1.4 SUMMARY OF CONSTRUCTION WORKS

As informed by the Contractor, details of the major works carried out in this reporting period are listed below:









Activities	Key Issues	Key Mitigation Measures
	ng Chung New Town Extension	- Reclamation and Advance
Works (Contract 1) Land-based Works		
 Ground investigation works Land DCM works Jet grouting works Placing of sorted public fill Box culvert construction Installation of PVD Chain link fence erection and U-channel construction 	 Dust emission Handling and storage of C&D materials generated from construction activities Noise from plant operation Emission of dark smoke from PMEs Efficiency of wastewater and drainage management 	 Good site practices Regular water spraying on stockpiles, unpaved haul road and land filling area Provide tarpaulin sheets coverage on stockpiles Sorting and reuse of C&I materials as far as practicable Use of QPME and noise barrier/acoustic mat Regular maintenance of PMEs Implementation of wastewater and drainage management
 Marine-based Works Laying of geotextile for seawall construction Marine-based instruments monitoring works Placing of sorted public fill Seawall construction 	 Elevation in impact on Water Quality due to sediment loss from sand blanket laying and marine filling works Potential surface runoff Potential filling material drop from barges Disturbance to Chinese White Dolphin Noise from marine vessels and plant operation during normal working hours or restricted hours Dust emission during storage and transfer of sand/ sorted public fill Emission of dark smoke from marine vessel 	 Provision of perimeter silcurtain Provision of a leading seawall of at least 200m before marine filling works Regular cleaning of accumulated sand/fill materials at the edge of the barges Implementation of Dolphin Watching for the marine-based works Strictly follow requirement under CNP for the use of PMEs and works within restricted period Use of acoustic mat and other noise mitigation measures when necessary Regular maintenance of engines and mechanical

Contract No. NL/2020/02 - Tung Chung New Town Extension - Salt Water Supply System
(Contract 2)

 (Contract 2) Land-based Works Initial survey (land survey prior to the commencement of construction works) Excavation and ELS works at Portion 6 Site formation, retaining wall, road diversion and soil nailing works at Portion 3 Watermain laying works at Portion 3 along Yu Tung Road Ground investigation to determine the rockhead for HDD works at Portion 3 Excavation of trial pit at WSD area near Tung Chung Road at Portion 3 Sheet piling works and trench excavation and pipe laying for drainage works at Portion 5A Sheet piling works for ELS at box-culvert at Portion 5B Contract No. NL/2020/03 - Tung in Tung Chung East (Contract 3) 	C&D materials generated from construction activities Noise from plant operation Emission of dark smoke from PMEs Efficiency of wastewater and drainage management Tree protection	 Good site practices Regular water spraying on stockpiles, unpaved haul road and land filling area Provide tarpaulin sheets coverage on stockpiles Sorting and reuse of C&D materials as far as practicable Use of QPME and noise barrier/acoustic mat Regular maintenance of PMEs Implementation of wastewater and drainage management Retain and protect all existing trees and vegetation within the study area which are not directly affected by the works Major Infrastructure Works
Land-based Works		
• Installation of sheetpile at •	Dust emission	Good site practices
Portion 104 •	Handling and storage of	Regular water spraying
 Installation of sheetpile at CUT no.1 & 2 	C&D materials generated from construction	on stockpiles, unpaved
 Erection of PM office at 	activities	haul road and land filling
Erection of PM office at WA9	Noise from plant	 Provide tarpaulin sheets
Installation of sheetpile at	operation	coverage on stockpiles
Portion 8 and 8A	Emission of dark smoke	• Sorting and reuse of C&D
Drainage/ sewerage works at Portion 12	from PMEs Efficiency of wastewater	materials as far as practicable
 Setting up of TTA for twin rising mains/ watermain laying at Man Tung Road 	and drainage management	 Use of QPME and noise barrier/acoustic mat Regular maintenance of PMEs
 Setting up of TTA for pipe jacking works for drainage and sewerage works at Ying Tung Road 		Implementation of wastewater and drainage management

Co	Contract No. NL/2020/07 - Tung Chung New Town Extension – Tai Ho Interchange					
(Co	ontract 7)					
Laı	nd-based Works					
•	Chain link fence at WA4 Trench excavation at Portions 32 (Sham Shui Kok Drive), 36-38 Tree felling works / site clearance works at Portion 30, 31, 32, 33, 34 Hoarding installation at Pak Mong Subway Ground investigation works for Bridge C and Pak Mong Channel Bridge Site clearance and tidiness	•	Dust emission Handling and storage of C&D materials generated from construction activities Noise from plant operation Emission of dark smoke from PMEs Efficiency of wastewater and drainage management Tree protection	•	Good site practices Regular water spraying on stockpiles, unpaved haul road and land filling area Provide tarpaulin sheets coverage on stockpiles Sorting and reuse of C&D materials as far as practicable Use of QPME and noise barrier/acoustic mat Regular maintenance of PMEs Implementation of wastewater and drainage management Retain and protect all existing trees and vegetation within the study area which are not directly affected by the works	
					works	

The environmental mitigation implementation schedule is presented in *Annex B*.

1.5 SUMMARY OF EM&A PROGRAMME REQUIREMENTS

The status for all environmental aspects are presented in *Table 1.3*. The EM&A requirements remained unchanged during the reporting period.

Table 1.3Summary of Status for the Environmental Aspects under the Updated EM&A
Manual

Deverse atoms	Chatra
Parameters	Status
Air Quality	
Baseline Monitoring	The results of baseline air quality monitoring for TCE were reported in Baseline Monitoring Report and submitted to EPD under EP Condition 3.4
Impact Monitoring	On-going for TCE, monitoring conducted three times every six days
Noise	
Baseline Monitoring	The results of baseline noise monitoring for TCE were reported in Baseline Monitoring Report and submitted to EPD under EP Condition 3.4
Impact Monitoring	On-going for TCE, monitoring conducted once per week

Parameters	Status
Impact Monitoring for Road Traffic	To be conducted during operational phase
Noise during Operational Phase	
Fixed Noise Commissioning Test	To be implemented by the Contractor before operation of TCNTE
Water Quality	
Baseline Monitoring	The results of baseline water quality monitoring for TCE were reported in Baseline Monitoring Report and submitted to EPD under EP Condition 3.4
Impact Monitoring	On-going for TCE, monitoring conducted three times per week
Waste Management Waste Monitoring	On-going
Land Contamination Contamination Assessment Plan (CAP), Remediation Action Plan (RAP) and Remediation Report (RR)	To be conducted under TCW. Refer to the EM&A Reports of TCW.
Ecology Monitoring for Compensation Woodland	To be conducted when compensation woodland are planted
Monitoring for Emergent Plant inside the future River Park	To be conducted under TCW. Refer to the EM&A Reports of TCW.
Monitoring for Translocated Amphibians of Conservation Importance	To be conducted under TCW. Refer to the EM&A Reports of TCW.
Monitoring for Preserved/Transplanted Plant Species of Conservation Importance	On-going, for transplanted plant species, transplantation works was carried out on 21 January 2022 and monitoring conducted once per week until end of July; for preserved plant species, monitoring conducted once per month
Monitoring for Tung Chung Stream EIS and Wong Lung Hang EIS	To be conducted under TCW. Refer to the EM&A Reports of TCW. Monitoring for Wong Lung Hang was not required and the proposal was accepted by EPD on 2 September 2021
Eco-shoreline Monitoring	To be conducted when eco-shoreline at TCE PDA and Road P1 is built
Tung Chung Bay and Tai Ho Wan Baseline Monitoring	The results of baseline soft shore ecological monitoring at Tung Chung Bay and Tai Ho Wan were reported in Baseline Monitoring Report and submitted to EPD under EP Condition 3.4
Tung Chung Bay and Tai Ho Wan Impact Monitoring	On-going for TCE, monitoring conducted quarterly
Landscape and Visual Baseline Monitoring	The results of baseline landscape and visual monitoring were reported in Baseline Monitoring Report and submitted to EPD under EP Condition 3.4

Parameters	Status
Site Environmental Audit	
Regular Site Inspection	On-going
Dolphin Watching Plan implementation measures	Under implementation by the Contractor of Contract 1
Works Vessel Travel Route Plan implementation measures	Under implementation by the Contractor of Contract 1
Silt Curtain Deployment Plan implementation measures	Under implementation by the Contractor of Contract 1
Spill Response Plan implementation measures	Under implementation by the Contractor of Contract 1
Detailed Preservation and/or Translocation Plan for Plant Species of Conservation Importance implementation measures	Under implementation by the Contractor of Contract 2
Waste Management Plan implementation measures	Under implementation by the Contractor of Contract 1
Complaint Hotline and Email Channel	Under implementation by the Contractor of Contract 1. The 24-hour complaint hotline/email channel under Contracts 2, 3, and 7 are subjected for approval
Environmental Log Book	On-going
	Contracts 2, 3, and 7 are subjected for approval

Taking into account the construction works, impact monitoring of air quality, noise, water quality and waste management were carried out in the reporting period. The monitoring schedule of air quality, noise and water quality monitoring are provided in *Annex E2*, *Annex F2* and *Annex G2*, respectively.

The EM&A programme also involved environmental site inspections and related auditing conducted by the ET for checking the implementation of the required environmental mitigation measures recommended in the approved EIA Report and relevant EP submissions, including Complaint Management Plan, Dolphin Watching Plan, Works Vessel Travel Route Plan, Silt Curtain Deployment Plan, Spill Response Plan, Detailed Preservation and/or Translocation Plan for Plant Species of Conservation Importance and Waste Management Plan.

To promote the environmental awareness and enhance the environmental performance of the contractors, environmental trainings and regular environmental management meetings were conducted during the reporting period, which are summarized as below:

• Four (4) environmental management committee meetings were held with the Contractors of Contract 1 and 7 and ER, ET, IEC and CEDD on 19 and 10 May 2022, respectively, and Contractors of Contract 2 and 3 on 18 May 2022;

- Environmental toolbox trainings on nuisance to residence (light pollution/sudden noise / dusty work), site hygiene, wastewater handling, discharge, treatment facilities and spill control, dust control, works vessel travel route plan, nuisance to residence at midnight (light pollution/sudden noise/dusty work), transferring of cement, water truck routing and GPD navigation and construction noise permit on 4, 6, 13, 18, 19, 20, 23 and 27 May 2022 were conducted for Contract 1;
- Environmental toolbox trainings on site clearance on 5 and 12 May 2022 were conducted for Contract 2;
- Environmental toolbox trainings on construction dust and suppression, wastewater handling, discharge and treatment facilities, waste collection, handling and disposal, handling and storage of chemicals, excavation, protection and preservation of trees on 3, 10, 12, 17, 19 and 31 May 2022 were conducted for Contract 3;
- Environmental toolbox trainings on emergency preparedness, emergency response on rainstorm, thunderstorm and typhoon, and environmental policy on 4, 11 and 18 May 2022 were conducted for Contract 7.

1.6 STATUS OF STATUTORY ENVIRONMENTAL COMPLIANCE WITH THE ENVIRONMENTAL PERMIT

The status of statutory environmental compliance with the EP conditions under the EIAO, submission status under the EP and implementation status of mitigation measures are presented in *Annex C*.

1.7 STATUS OF OTHER STATUTORY ENVIRONMENTAL REQUIREMENTS

The environmental licenses and permits, including environmental permit, waste discharge license, registration as chemical waste producer and construction noise permit, which were valid in the reporting period are presented in *Annex D*. No non-compliance with environmental statutory requirements was recorded.

EM&A RESULTS FOR TUNG CHUNG EAST

The EM&A programme for the Project required environmental monitoring for air quality, noise, water quality and marine ecology as well as environmental site inspections for air quality, noise, water quality, waste management, marine ecology and landscape and visual impacts. The EM&A requirements and related findings for each component are summarized in the following sections.

2.1 AIR QUALITY

2

2.1.1 Monitoring Requirements and Equipment

According to the Updated EM&A Manual of the Project, impact air quality monitoring in terms of 1-hour Total Suspended Particulate (TSP) was conducted three (3) times every six (6) days when the highest dust impact was expected. The Action and Limit Levels of the air quality monitoring is provided in *Table 2.1* below.

Table 2.1Action and Limit Levels for 1-hour TSP

Location	Action Level, µg/m ³	Limit Level, µg/m ³
Monitoring station for Tung Chung East	279	500

Portable direct reading dust meters were used to measure 1-hour TSP levels in undertaking the air quality monitoring for the Project. The proposed use of portable direct reading dust meters was submitted to IEC and obtained agreement from the IEC as stated in Section 5.5 of the Updated EM&A Manual. With the use of direct reading dust meter, it can allow prompt and direct results for the EM&A reporting and the implementation of the event and action plan. The portable direct reading dust meter would be calibrated every year against High Volume Sampler (HVS) to check the validity and accuracy of the results measured by direct reading method.

The monitoring location and equipment used in the impact air quality monitoring programme are summarized in *Table 2.2* and illustrated in *Figure 2.1*. Copies of the calibration certificates for the equipment are presented in *Annex E1*, which showed that the portable direct reading dust meter is capable of providing comparable results with that provided by a HVS.

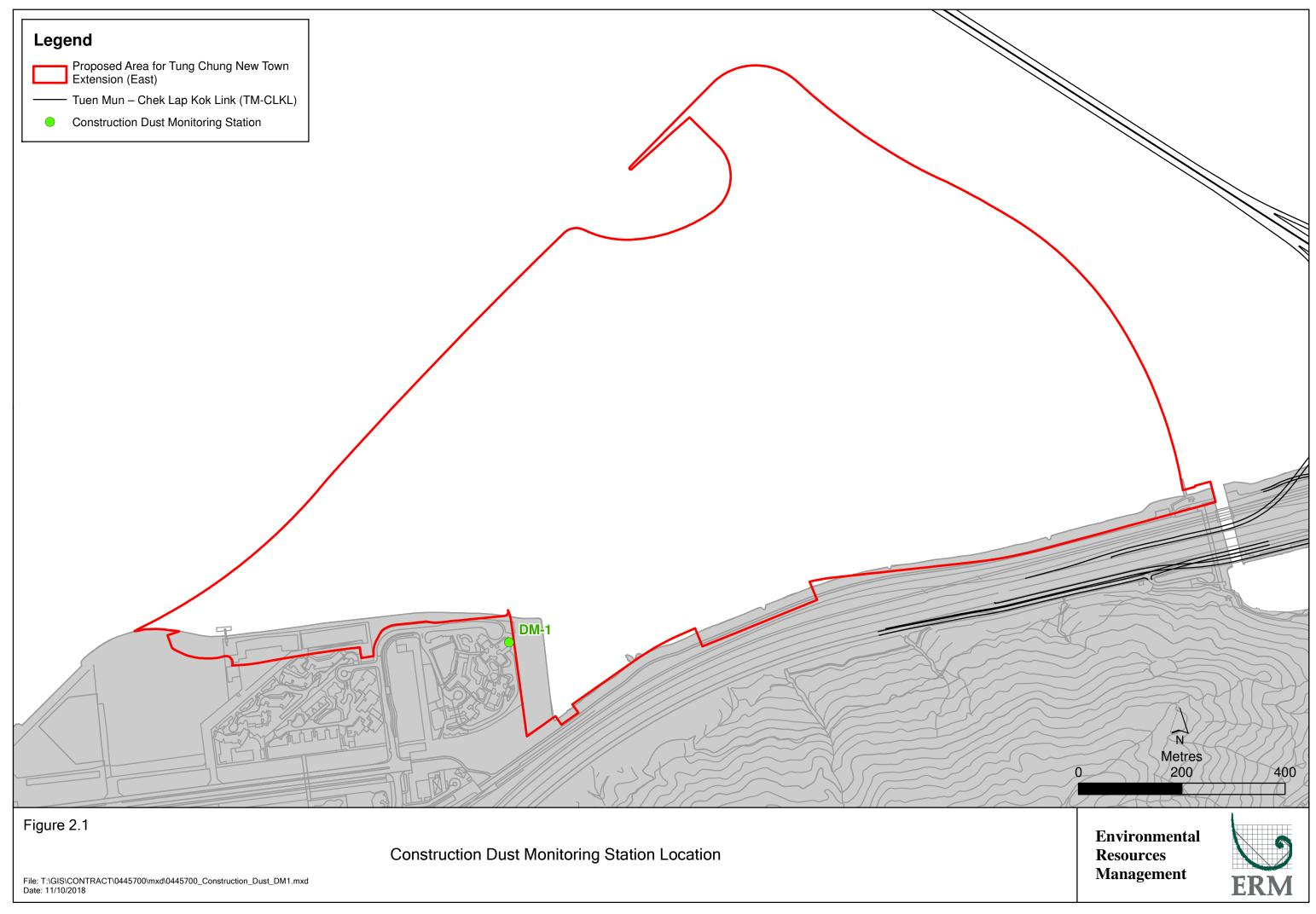


Table 2.2Air Quality Monitoring Details

Monitoring Station	Location	Parameter	Frequency and Duration	Monitoring Dates	Equipment
DM-1	Tung Chung Area 56 - Ying Tung Estate	1-hour TSP	Three times per six days during the construction period of the Project	6, 12, 18, 24 and 30 May 2022	1-hour TSP Dust Meter SIBATA LD- 3B (S/N: 276019)

Remark:

It should be noted that impact monitoring at other construction dust monitoring locations at TCE as stated in the Updated EM&A Manual will commence after the flat intake (for Monitoring Stations DM-2, DM-3 and DM-4).

2.1.2 Monitoring Schedule for the Reporting Month

The schedule for air quality monitoring during the reporting period is provided in *Annex E2*.

2.1.3 Results and Observations

The monitoring results for 1-hour TSP are summarized in *Table 2.3*. The monitoring data and the graphical presentation are provided in *Annex E3*.

Table 2.3Summary of 1-hour TSP Monitoring Results in the Reporting Period

Monitoring Station	Average (µg/m³)	Range (µg/m³)	Action Level (μg/m³)	Limit Level (µg/m³)
DM-1	25	12-48	279	500

Major dust sources in the reporting period included haul road traffic, unloading of sand/fill material and filling works under the Project.

No exceedance of Action and Limit Levels was recorded for construction air quality monitoring in the reporting period. No action was thus required to be undertaken in accordance with the Event and Action Plan presented in *Annex E4*.

2.2 NOISE MONITORING

2.2.1 Monitoring Requirements and Equipment

According to the Updated EM&A Manual of the Project, impact noise monitoring was conducted once per week during the construction phase of the Project. The Action and Limit Level for construction noise of the Project is provided in *Table 2.4* below.

Table 2.4Action and Limit Levels for Construction Noise

Time Period	Action Level	Limit Level
0700 - 1900 hours on normal	When one documented	75 dB(A) *
weekdays	complaint is received	75 ab(n)

Notes:

Limit level is exceeded when $L_{eq} \ge 75 \text{ dB}(A)$. If works are to be carried out during restricted hours, the conditions stipulated in the construction noise permit issued by the Noise Control Authority have to be followed.

* Reduce to 70 dB (A) for schools and 65 dB (A) during school examination periods.

Noise monitoring was performed using sound level meter at the designated monitoring stations NMS-CA-1A ^{(1) (2)} and NMS-CA-4 (*Figure 2.2; Table 2.5*) in accordance with the requirements stipulated in the Updated EM&A Manual. Acoustic calibrator was deployed to check the sound level meters at a known sound pressure level. Details of the deployed equipment are provided in *Table 2.5*. Copies of the calibration certificates for the equipment are presented in *Annex F1*.

⁽¹⁾ Impact monitoring at monitoring station NMS-CA-1A commenced on 19 September 2018 in view of the close vicinity of the construction works near the residential area at Century Link.

⁽²⁾ Due to land handover issue, NMS-CA-1A was relocated to Ying Hong Road which is located 60m away from the original location. Proposal on the relocation of NMS-CA-1A was approved by IEC on 23 November 2018. Noise monitoring at the relocated location commenced since 24 November 2018.

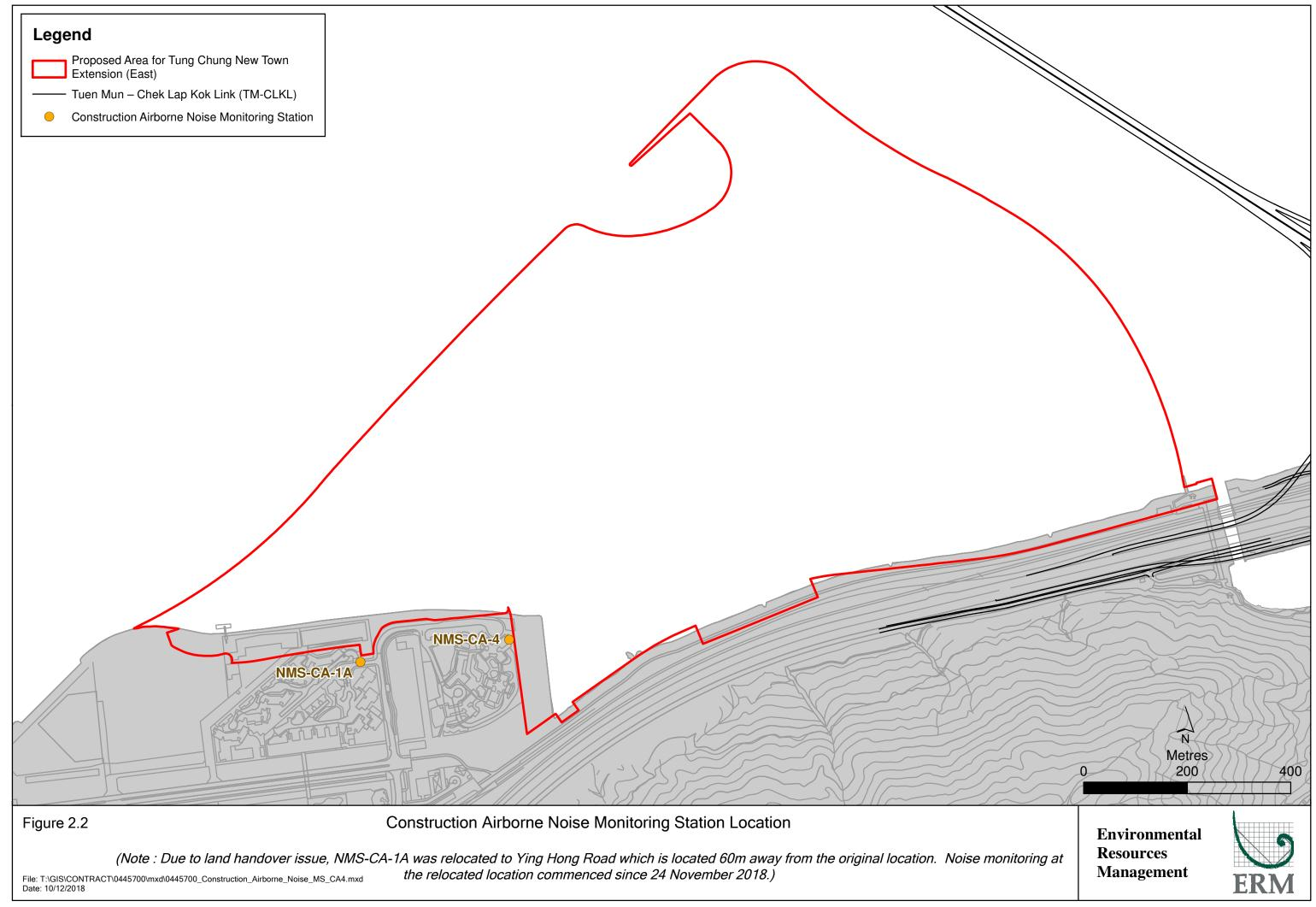


Table 2.5Noise Monitoring Details

Monitoring Station ^(a)	Location	Parameter	Frequency and Duration	Monitoring Dates	Equipment
NMS-CA-1A (b)	Tung Chung	and 1900 on normal weekdays	Once per week for 30 mins during the construction period of the Project	6, 12, 18, 24 and 30 May 2022	Sound Level Meter: Rion NL-52 (S/N: 00710259) Acoustic Calibrator: LARSON
NMS-CA-4	Residential premise in the reclamation area next to Tung Chung East – Ying Tung Estate	L ₁₀ and L ₉₀ would be recorded.			DAVIS CAL200 (S/N: 11333)

Remarks:

- (a) It should be noted that impact monitoring at other construction noise monitoring locations at TCE as stated in the Updated EM&A Manual will commence after the flat intake of residential premise in TCE (for Monitoring Station NMS-CA-1) and operation of schools (for Monitoring Stations NMS-CA-2 and NMS-CA-3).
- (b) Impact monitoring at monitoring station NMS-CA-1A commenced on 19 September 2018 in view of the close vicinity of the construction works near the residential area at Century Link.
- (c) Due to land handover issue, NMS-CA-1A was relocated to Ying Hong Road which is located 60m away from the original location. Proposal on the relocation of NMS-CA-1A was approved by IEC on 23 November 2018. Noise monitoring at the relocated location commenced since 24 November 2018.

2.2.2 Monitoring Schedule for the Reporting Month

The schedule for noise monitoring during the reporting period is provided in *Annex F2*.

2.2.3 *Results and Observations*

Results for noise monitoring are summarized in *Table 2.6*. The monitoring data and the graphical presentation are provided in *Annex F3*.

Table 2.6Summary of Construction Noise Monitoring Results in the Reporting Period

Monitoring Station	Average , dB(A), L _{eq (30mins)}	Range, dB(A), L _{eq (30mins)}	Limit Level, dB(A), L _{eq (30mins)}
NMS-CA-1A	66.2	64.9-67.6	75
NMS-CA-4	64.2	63.1-66.5	75

Major noise sources during the noise monitoring included noise from plant operation, craning, piling, haul road traffic, nearby traffic and aircraft as well as nearby construction sites. No Limit Level exceedance was recorded for construction noise monitoring in the reporting period. However, two (2) Action Levels were triggered from two (2) environmental complaints related to noise nuisance in the reporting period.

2.3 WATER QUALITY MONITORING

2.3.1 Monitoring Requirements and Equipment

Impact water quality monitoring was carried out to ensure that any deterioration of water quality was detected, and that timely action was taken to rectify the situation. Impact water quality monitoring was undertaken three days per week since the commencement of marine works during the reporting period in accordance with the Updated EM&A Manual. Each impact water quality monitoring was scheduled such that the interval between two impact water quality monitoring was more than 36 hours to record representative water quality data throughout the week during the marine works.

Two (2) replicate *in-situ* measurements and samples were collected at each monitored water depth of each designated monitoring stations. Dissolved Oxygen (DO), pH value, salinity, temperature and turbidity were measured *in-situ* whereas the level of suspended solids (SS) were determined by ALS Technichem (HK) Pty Ltd which is a HOKLAS accredited laboratory.

The Action and Limit Levels of the water quality monitoring are provided in *Table 2.7*.

Parameters	Action Level	Limit Level
DO in mg/L	Surface and Middle	Surface and Middle
(Surface, Middle & Bottom)	5.9 mg/L ^[1]	4 mg/L ^[1]
	Bottom	Bottom
	5.6 mg/L	2 mg/L
SS in mg/L (Depth-averaged)	station at the same tide of the	23.5 mg/L or 130% of upstream control station at the same tide of the same day, whichever is higher. ^[2]
Turbidity in NTU (Depth- averaged)	or 120% of upstream control station at the same tide of the	23.5 NTU or 130% of upstream control station at the same tide of the same day, whichever is higher. [2]

Table 2.7Action and Limit Levels for Water Quality

Notes:

(1) For DO, non-compliance occurs when monitoring results is lower than the limits.

(2) For SS and Turbidity, non-compliance occurs when monitoring results is larger than the limits

The locations of the monitoring stations under the Project are shown in *Figure* 2.3 and *Table* 2.8.

Table 2.8Locations of Impact Water Quality Monitoring Stations and the
Corresponding Monitoring Requirements

Monitoring Station	Description	Coor	dinates	Parameters (a)	Frequency	Monitoring Dates	Depth
		Easting	Northing	_			
TCE-WQM1	Near Airport	811838	817341	Dissolved	Impact	2, 4, 6, 9, 11,	3 water
TCE-WQM2a	Channel Marine Park 1	814439	819879	Oxygen (DO) (mg/L and % saturation)	monitoring: 3 days per week, at	13, 16, 18, 20, 23, 25, 27 and 30	depths: 1m below sea surface, mid-
TCE-WQM2b	Marine Park 2	814439	821905	• Temperature (°C)	mid-flood and mid-ebb	May 2022	depth and 1m
TCE-WQM3A	Outlet of Tai Ho Wan	814705	817859	• Turbidity (NTU)	tides during the		above seabed. If
TCE-WQM4	HKBCF	813344	818849	 Salinity (ppt) 	construction		the water
TCE-C1	Control	804247	815620	• pH	period of the		depth is less
	Station - Outside Airport Channel			 Water depth (m) Suspended Solid (SS) 	Project		than 3m, mid-depth sampling only. If
TCE-C2	Control Station - Sunny Bay	819460	821473	(mg/L)			water depth less than 6m, mid-depth may be omitted
	Notes:	1 1	.1 1	mentioned parameter	.1 1	. 1 . 1 11	

(a) In addition to the abovementioned parameters, other relevant data shall also be recorded, including monitoring location / position, time, water depth, tidal stages, weather conditions and any special phenomena or work underway at the construction site.

Table 2.9 summarizes the equipment used in the impact water quality monitoring works. Copies of the calibration certificates are attached in *Annex G*1.

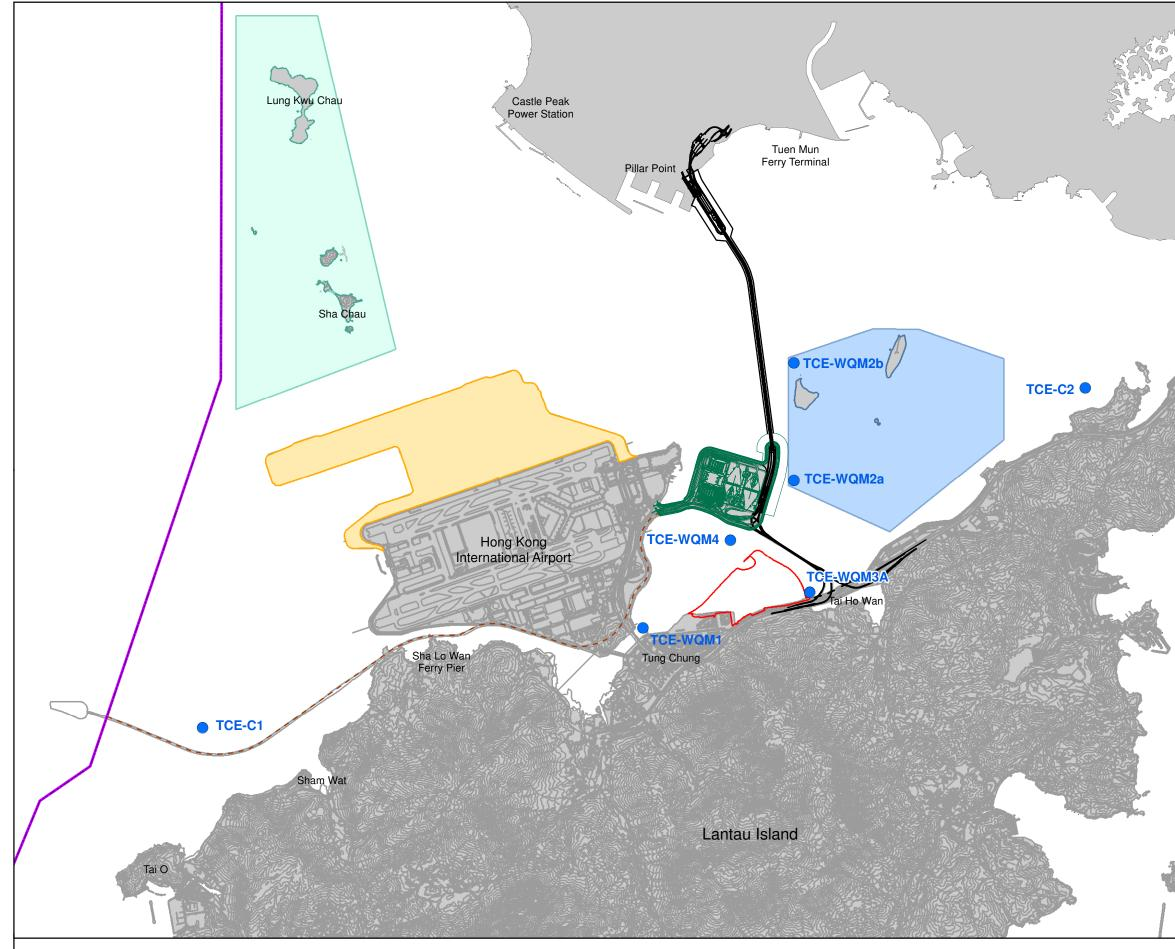


Figure 2.3

Water Quality Monitoring Locations

File: T:\GIS\CONTRACT\0445700\mxd\0445700_WQMS.mxd Date: 23/10/2018



Table 2.9Water Quality Monitoring Equipment

Equipment	Model
Water Sampler	Kahlsico Water Samplers
Multi-parameter Water	YSI ProDSS (S/N: 16H104233, 16H104234, 17E100747,
Quality System (measurement	21G105356)
of DO, Temperature,	
Turbidity, Salinity and pH)	

2.3.2 Monitoring Schedule for the Reporting Month

The schedule for water quality monitoring during the reporting period was provided in *Annex G2*.

2.3.3 Results and Observations

A total of 13 monitoring events for impact water quality monitoring were conducted at all designated monitoring stations during the reporting period. Impact water quality monitoring results and graphical presentations were provided in Annex G3.

No exceedance of Action and Limit Levels was recorded for water quality impact monitoring in the reporting period. No action was thus required to be undertaken in accordance with the Event and Action Plan presented in Annex E4.

2.4 PRESERVED/TRANSPLANTED PLANT SPECIES OF CONSERVATION IMPORTANCE MONITORING

Plant species of conservation importance, including three individuals of *Aquilaria sinensis* and 33 individuals of *Gmelina chinensis*, were identified within works areas for Contract 2. All individuals of *Aquilaria sinensis* and 31 individuals of *Gmelina chinensis* were recommended being preserved *in-situ* while two individuals of *Gmelina chinensis* (RT-07 and RT-08) were recommended being transplanted to the receptor site in accordance with the Detailed Preservation and/or Translocation Plan for Plant Species of Conservation Importance approved under Condition 2.21 of EP-519/2016. Initial tree survey was conducted in September 2021 under Contract No. NL/2020/02 before the commencement of construction works. According to the initial tree survey conducted, the *in-situ* preserved plant species of conservation importance of which one individual of *Aquilaria sinensis* and six individuals of *Gmelina chinensis* were found missing.

2.4.1 Preserved Plant Species of Conservation Importance

Monthly monitoring of the *in-situ* preserved plant species of conservation importance by the Qualified Personnel (QP) appointed under Contract 2 was implemented in the reporting period. Health condition was considered fair for the majority of the *in-situ* preserved plant species of conservation importance, of which two individuals of *Gmelina chinensis* could not be

monitored as a result of unsafe access to the locations, as recorded during the monitoring carried out on 27 May 2022.

Tree protection zones for the *in-situ* preserved plant species of conservation importance were demarcated. No injuries and/or damages to the individuals of the *in-situ* preserved plant species of conservation importance were reported by the QP since the previous monitoring events. Photographic record and tree schedule of the preserved plant species of conservation importance monitoring are provided in *Annex H1*.

2.4.2 Transplanted Plant Species of Conservation Importance

Site visit to the receptor site for the transplanted plant species of conservation importance was carried out on 20 January 2022 prior to the commencement of transplantation works for the transplanted plant species of conservation importance on 21 January 2022.

Four monitoring of the transplanted plant species of conservation importance events were implemented as part of the ET's regular site inspection on 4, 11, 18 May and 1 June⁽¹⁾ 2022. Key observations during the monitoring events are summarized in Table 2.11. Photographic record and the suitable receptor site location of the transplanted plant species of conservation importance monitoring are provided in *Annex H2*.

The transplanted plant species of conservation importance were watered daily to keep the soil moist except in days with heavy rainfall. The ET will continue to monitor the implementation of monitoring of *in-situ* preserved/ transplanted plant species of conservation importance.

2.5 SOFT SHORE ECOLOGICAL MONITORING

No impact soft shore ecological monitoring at Tung Chung Bay and Tai Ho Wan was scheduled during the reporting period. The impact soft shore ecological monitoring at Tung Chung Bay and Tai Ho Wan was scheduled to be conducted in June 2022 in accordance with the Updated EM&A Manual.

2.6 EM&A SITE INSPECTION

Site inspections were carried out on a weekly basis with the Contractor and ER to monitor the implementation of proper environmental pollution control and mitigation measures for air quality, noise, water quality, waste management, marine ecology, landscape and visual impacts and preservation and/or transplantation of plant species of conservation importance under the Project. In the reporting period, four (4) site inspections were carried out on 5, 12, 19 and 26 May 2022 for Contract 1, four (4) site inspections were carried

⁽¹⁾ Monitoring of in-situ preserved plant species of conservation importance for the week ending 28 May 2022 was carried out on 1 June 2022 due to sick leave of QP.

out on 4, 11, 18 and 25 May 2022 for Contract 2, four (4) site inspections were carried out on 6, 13, 18 and 27 May 2022 for Contract 3 and five (5) site inspections were carried out on 3, 10, 17, 24 and 31 May 2022 for Contract 7.

Key observations during the site inspections are summarized in *Table 2.11*.

Table 2.11Key Observations Identified during the Site Inspection in this Reporting
Month

Contract No.	Inspection Date	Environmental Observations	Recommendations/ Remarks
Contract 1	5 May 2022	Near Pak Mong	Near Pak Mong
		• Cement dust leak was observed during cement transfer.	• The Contractor was urged to carry out maintenance and follow the SP license.
	12 May 2022	Area E	• Nil.
		 No deficiency was observed. 	
	19 May 2022	Near Interim Open Rectangular Channel (IORC)	Near Interim Open Rectangular Channel (IORC)
		• Dark smoke was observed emitting from excavator.	• The Contractor was urged to carry out maintenance i.e. filter replacement/cleaning.
		• Accumulated refuse was observed on ground.	• The Contractor was reminded to clear accumulated refuse regularly.
	26 May 2022	 Near DCM Area Chemicals were observed not placing on drip tray. 	 Near DCM Area The Contractor was reminded to place chemicals on drip tray. VS2
		Accumulated general refuse was observed on ground.	The Contractor was reminded to clear accumulated refuse regularly.
Contract 2	4 May 2022	Portion 3	Portion 3
		• The health condition of the transplanted plant species of conservation importance was poor (RT-07 and RT-08).	• The Contractor was reminded to provide mitigation measures (i.e. daily watering, use of mulch and pruning/weeding) when necessary, keep close monitoring of the plants in terms of their health condition and report to relevant parties in the event of deterioration immediately.
		HDD	HDD
		• Environmental permit was not observed on the gate.	 The Contractor was reminded to affix environmental permit on the gate.
		• Muddy runoff was observed.	• The Contractor was urged to remove the materials and provide tree protection.

Contract No.	Inspection Date	Environmental Observations	Recommendations/ Remarks
	11 May 2022	 Portion 3 The health condition of the transplanted plant species of conservation importance was poor (RT-07 and RT-08). 	 Portion 3 The Contractor was reminded to provide mitigation measures (i.e. daily watering, use of mulch and pruning/weeding) when necessary, keep close monitoring of the plants in
		• Runoff was observed.	 terms of their health condition and report to relevant parties in the event of deterioration immediately. The Contractor was urge to implement mitigation measures to prevent polluted site runoff from discharging into near drainage system / waterbodies, critically review the drainage system immediately.
	10 M. 2022	Deather 2	drainage system immediately.
	18 May 2022	 Portion 3 The health condition of the transplanted plant species of conservation importance was poor (RT07 and RT-08). 	 Portion 3 The Contractor was reminded to provide mitigation measures (i.e. daily watering, use of mulch and pruning/weeding) when necessary, keep close monitoring of the plants in terms of their health condition and report to relevant parties in the event of deterioration immediately.
		• Cement was observed in the tree protection zone.	• The Contractor was urge to remove the cement and keep the tree protection zone clean.
		Portion 6	Portion 6
		Runoff was observed.	• The Contractor was urge to implement mitigation measures to prevent polluted site runoff from discharging into near waterbodies, critically review the drainage system immediately.
	25 May 2022	Portion 6	Portion 6
		Accumulated general refuse and construction waste was observed.	• The Contractor was reminded to carry out material sorting for general refuse and construction waste and clear accumulated refuse regularly.
		Runoff was observed.	• The Contractor was urge to implement mitigation measures to prevent polluted site runoff from discharging into near waterbodies, critically review the drainage system immediately.
	1 June 2022 (1)	Portion 3	Portion 3
		• The health condition of the transplanted plant species of conservation importance was poor (RT-07 and RT-08).	• The Contractor was reminded to provide mitigation measures (i.e. daily watering, use of mulch and pruning/weeding) when necessary, keep close monitoring of the plants in terms of their health condition and report to relevant parties in the event of deterioration immediately.

⁽¹⁾ Monitoring of in-situ preserved plant species of conservation importance for the week ending 28 May 2022 was carried out on 1 June 2022 due to sick leave of QP.

Contract No.	Inspection Date	Environmental Observations	Recommendations/ Remarks
Contract 3	6 May 2022	 Portion 8 Construction waste was observed in drip tray. Portion 16B-1 Accumulated general refuse was observed on the ground. 	 Portion 8 The Contractor was reminded to keep drip trays clean. Portion 16B-1 The Contractor was reminded to remove the refuse and provide rubbish bins for workers.
	13 May 2022	 CUT1 and WA6/WA9 Appropriate Non-road Mobile Machinery (NRMM) labels were not observed. 	 CUT1 and WA6/WA9 The Contractor was reminded to affix appropriate NRMM labels in accordance with the Air Pollution Control (Non-road Mobile Machinery) (Emission) Regulation.
	18 May 2022	CUT1 Accumulated general refuse and construction waste was observed. 	CUT1 • The Contractor was reminded to carry out material sorting for general refuse and construction waste and clear accumulated refuse regularly.
		 Portion 16B-1 Chemical waste was observed placing outside the chemical waste storage cabinet. 	 Portion 16B-1 The Contractor was reminded to put chemical waste in proper storage area.
	27 May 2022	CUT1, WA6, WA9No deficiency was observed.	• Nil.
Contract 7	3 May 2022	Portion 37, Area E, Pak Mong SubwayNo deficiency was observed.	• Nil.
	10 May 2022	Portion 32 • Damage on retained tree was observed.	 Portion 32 The Contractor was reminded to provide proper measures to retained trees.
	17 May 2022	 Near Pak Mong Subway Non-road Mobile Machinery (NRMM) label was not observed on generator. 	 Near Pak Mong Subway The Contractor was reminded to affix appropriate NRMM labels in accordance with the Air Pollution Control (Non-road Mobile Machinery) (Emission) Regulation.
	24 May 2022	Portion 32, 37No deficiency was observed.	• Nil.
	31 May 2022	 Portion 32 No tree protection for retained tree was observed. 	 Portion 32 The Contractor was urged to provide tree protection for retained tree.

The Contractors have rectified all of the observations identified during environmental site inspections in the reporting period⁽¹⁾. The Contractors were reminded to implement all relevant mitigation measures related to construction dust, construction noise, water quality and waste management outlined in the EIA Report and Updated EM&A Manual.

⁽¹⁾ Rectification for runoff observed in Contract 2 was provided but effectiveness of the mitigation should be reviewed and enhanced according to ET regular inspection.

2.7 WASTE MANAGEMENT STATUS

The Contractors of Contract 1, 2, 3 and 7 have registered as chemical waste producer. Sufficient numbers of receptacles were available for general refuse collection and sorting.

All dump trucks engaged on site was equipped with RTTM system during the reporting period. The Surveillance Team of the ET conducted regular site inspection on the dump trucks and their track records. No illegal dumping and landfilling of C&D materials was found during the reporting period.

Wastes generated during this reporting period include mainly non-inert construction wastes. Reference has been made to the waste flow tables prepared by the Contractors. The quantities of different types of wastes and imported fill materials are summarised in *Table 2.12*.

Table 2.12 Quantities of Different Waste Generated and Imported Fill Materials

Contract No.	Month/ Year	Inert C&D Materials ^(a) (m ³)	Imported Fill ^(b) (sand) (m ³)	Imported Fill ^(c) (public fill) (m ³)	Inert Construction Waste Re-used ^(d) (m ³)	Non-inert Construction Waste ^(e) (m ³)	Recyclable Materials ^(f) (kg)	Chemical Wastes (kg)
TCNTE (East)	1 to 31 Mar 22	0.0	19,815.0	152,054.0	7,418.0	201.4	3,550,479.0 (g)	90.0
	1 to 30 Apr 22	0.0	0.0	198,976.0	14,144.0	100.0	1,424,989.0 (h)	0.0
	1 to 31 May 22	85.1	0.0	54,452.3	30,509.3	92.6	361.0	0.0

Notes:

(a) Inert construction wastes include hard rock and large broken concrete, and materials disposed as public fill.

(b) Imported materials include of sand fill from any source outside of TCNTE.

(c) Imported sorted public fill include all G200, G400 and glass gullet (local recycling materials) from any source outside of TCNTE.

(d) Reuse of inert construction waste generated under the TCNTE contracts.

(e) Non-inert construction wastes include general refuse disposed at landfill.

(f) Recyclable materials include metals, paper, cardboard, plastics and others.

(g) 3,550,090kg of steel was recycled from dismantlement of berth.

(h) 1,424,989kg of steel was recycled from dismantlement of berth.

2.8 IMPLEMENTATION STATUS OF ENVIRONMENTAL MITIGATION MEASURES

A summary of the Environmental Mitigation Implementation Schedule is presented in *Annex B*. The necessary mitigation measures were implemented properly for the Project.

2.9 SUMMARY OF EXCEEDANCES OF THE ENVIRONMENTAL QUALITY PERFORMANCE LIMIT

The monitoring results for air quality monitoring (1-hour TSP) complied with the Action/ Limit levels in the reporting period. No Limit Level exceedance was recorded for construction noise monitoring in the reporting period.

However, two (2) Action Level were triggered from two (2) environmental complaints related to noise nuisance received in the reporting period.

Action level exceedances were recorded for water quality impact monitoring in the reporting period. The investigations on the action level exceedances were conducted and the results were summarized in Section 2.3.3. Cumulative statistics on exceedances is provided in *Annex I*.

2.10 SUMMARY OF COMPLAINTS, NOTIFICATION OF SUMMONS AND SUCCESSFUL PROSECUTIONS

There was no notification of summons or prosecution recorded in the reporting period.

Three (3) environmental complaints related to Contract 3 were received in the reporting period. Investigations were conducted for the environmental complaints in accordance with the complaint handling process as stated in the Complaint Management Plan. Environmental complaints in the reporting period are summarized below.

	Complaint(s)	Investigation/Follow up action(s)
1	Environmental complaint related to Contract 3 regarding dust/mud and debris was referred by EPD on 11 May 2022.	Based on ET's inspection, wheel washing facilities were provided before vehicles exit from the entrance/exit located near Ying Hei Road. In order to prevent mud/debris from falling onto the public roads, Contractor have provided additional workers at wheel washing facilities, patrol team for inspecting the road condition, mechanical covers of all dump trucks with loading and installed CCTV at site exit.
2	Environmental complaint related to Contract 3 regarding percussive piling noise in the morning was referred by EPD on 27 May 2022.	Based on ET's inspection and information provided by Contractor and RSS, percussive piling was conducted with compliance to the environmental regulations/conditions stated in the granted CNP PP-RS0002-22. Contractor have implemented the "Permit to work system for Percussive Piling" to ensure the percussive piling would only be conducted within the allowed time period and provided briefing on noise control to foreman and workers.
3	Environmental complaint related to Contract 3 regarding noise nuisance on Saturday was referred by EPD on 27 May 2022.	Based on ET's weekly noise monitoring, no project related exceedance was recorded and no significant difference between weekdays and Saturday was found. In order to further reduce noise impact, Contractor have also implemented mitigation measures including use of noise barriers, tuned mass dampers and acoustics mats.

Statistics on complaints, notifications of summons, successful prosecutions are summarised in *Annex I*.

3 FUTURE KEY ISSUES

3.1 CONSTRUCTION PROGRAMME FOR THE COMING MONTH

Works to be undertaken in the next monitoring period of June 2022 are summarized in *Table 3.1* below, together with the key issues and the key mitigation measures:

Activities	Key Issues	Key Mitigation Measures
	ng Chung New Town Extension	- Reclamation and Advance
Works (Contract 1)		
 Land-based Works Ground investigation works Land DCM works Jet grouting works Placing of sorted public fill Box culvert construction Installation of PVD 	 Dust emission Handling and storage of C&D materials generated from construction activities Noise from plant operation Emission of dark smoke from PMEs Efficiency of wastewater and drainage management 	 Good site practices Regular water spraying on stockpiles, unpaved haul road and land filling area Provide tarpaulin sheets coverage on stockpiles Sorting and reuse of C&E materials as far as practicable Use of QPME and noise barrier/acoustic mat Regular maintenance of PMEs Implementation of wastewater and drainage management
 Marine-based Works Laying of geotextile for seawall construction Marine-based instruments monitoring works Placing of sorted public fill Seawall construction 	 Elevation in impact on Water Quality due to marine filling works Potential surface runoff Potential filling material drop from barges Disturbance to Chinese White Dolphin Noise from marine vessels and plant operation during normal working hours or restricted hours Dust emission during storage and transfer of sand/ sorted public fill Emission of dark smoke from marine vessel 	 Provision of perimeter sill curtain Provision of a leading seawall of at least 200m before marine filling works Regular cleaning of accumulated sand/fill materials at the edge of the barges Implementation of Dolphin Watching for the marine-based works Strictly follow requirement under CNP for the use of PMEs and works within restricted period Use of acoustic mat and other noise mitigation measures when necessary Regular maintenance of engines and mechanical

Contract No. NL/2020/02 - Tung Chung New Town Extension – Salt Water Supply System (Contract 2)

Land-based Works

- Initial survey (land survey prior to the commencement of construction works)
- Excavation and ELS works at Portion 6
- Site formation, retaining wall, road diversion and soil nailing works at Portion 3
- Watermain laying works at Portion 3 along Yu Tung Road
- Sheet piling works and trench excavation, manhole construction and pipe laying for drainage works at Portion 5A
- Construction works for mud pit for HDD works at Portion 3
- Compensatory woodland planting at Portion 1 and 2
- Excavation works for box culvert at Portion 5B

- Dust emission
 - Handling and storage of C&D materials generated from construction activities
 - Noise from plant operation
- Emission of dark smoke from PMEs
- Efficiency of wastewater and drainage management
- Tree protection

•

- Good site practices
- Regular water spraying on stockpiles, unpaved haul road and land filling area
- Provide tarpaulin sheets coverage on stockpiles
- Sorting and reuse of C&D materials as far as practicable
- Use of QPME and noise barrier/acoustic mat
- Regular maintenance of PMEs
- Implementation of wastewater and drainage management
- Retain and protect all existing trees and vegetation within the study area which are not directly affected by the works

Contract No. NL/2020/03 - Tung Chung New Town Extension – Major Infrastructure Works in Tung Chung East (Contract 3)

Land-based Works		
 Complete installation of sheetpile and commence excavation at Portion 104 Complete installation of sheetpile and commence excavation at CUT no.1 & 2 Erection of PM office at WA9 Installation of sheetpile at Portion 8 and 8A Drainage/ sewerage works at Portion 12 ELS for pipe laying for twin rising mains/ watermain laying at Man Tung Road Setting up of TTA for trial pits for pipe jacking works at Ying Tung Road CCTV inspection and drainage connection works at Yi Tung Road Construction of Pak Mong walkway diversion at Portion 13-7 	 e Emission of dark smoke from PMEs 	 Good site practices Regular water spraying on stockpiles, unpaved haul road and land filling area Provide tarpaulin sheets coverage on stockpiles Sorting and reuse of C&E materials as far as practicable Use of QPME and noise barrier/acoustic mat Regular maintenance of PMEs Implementation of wastewater and drainage management Retain and protect all existing trees and vegetation within the study area which are not directly affected by the works

	g Chung New Town Extension	- Tai Ho Interchange
 (Contract 7) Land-based Works Construction of temporary haul road at 146-4 and 146-7 Inspection pit excavation at Portion 34 Trench excavation and pipe laying works at 	 Dust emission Handling and storage of C&D materials generated from construction activities Noise from plant operation 	 Good site practices Regular water spraying on stockpiles, unpaved haul road and land filling area Provide tarpaulin sheets coverage on stockpiles
 Portions 32 (Sham Shui Kok Drive), and Portions 36-38 Tree felling works / site clearance works at Portion 30,31, 32, 33 Set up of temporary haul road at Portion 31 (Slip Road A3 & A4) Excavation works for Pak Mong Subway Extension Phase 1 	 Emission of dark smoke from PMEs Efficiency of wastewater and drainage management Tree protection 	 Sorting and reuse of C&D materials as far as practicable Use of QPME and noise barrier/acoustic mat Regular maintenance of PMEs Implementation of wastewater and drainage management Retain and protect all existing trees and
 Trial installation of pipe pile at Portion 32 (Access Road adjacent to MTRC Siu Ho Wan Depot) Ground investigation works for Bridge C Site clearance and tidiness 		vegetation within the study area which are not directly affected by the works

The ET will keep track on the construction works to confirm compliance of environmental requirements and the proper implementation of all necessary mitigation measures. The ET will also recommend to the Contractors about the environmental toolbox topics on the abovementioned key issues for the next reporting period.

3.2 MONITORING SCHEDULE FOR THE COMING MONTH

The tentative schedules for environmental monitoring in June 2022 are provided in *Annex J*.

4 CONCLUSION AND RECOMMENDATION

This EM&A Report presents the findings of the EM&A activities undertaken for the TCE Project during the period from 1 to 31 May 2022 in accordance with the Updated EM&A Manual and the requirements of the Environmental Permit (*EP-519/2016*).

Air quality (1-hour TSP), noise, water quality (DO, turbidity and SS), monitoring of the *in-situ* preserved plant species of conservation importance and monitoring of the transplanted plant species of conservation importance were carried out in the reporting period.

The monitoring results for air quality monitoring (1-hour TSP) and water quality impact monitoring complied with the Action/ Limit levels in the reporting period.

No exceedance of Limit Levels was recorded for construction noise monitoring in the reporting period. However, two (2) Action Levels were triggered from two (2) environmental complaints related to noise nuisance in the reporting period.

No impact soft shore ecological monitoring at Tung Chung Bay and Tai Ho Wan was scheduled during the reporting period.

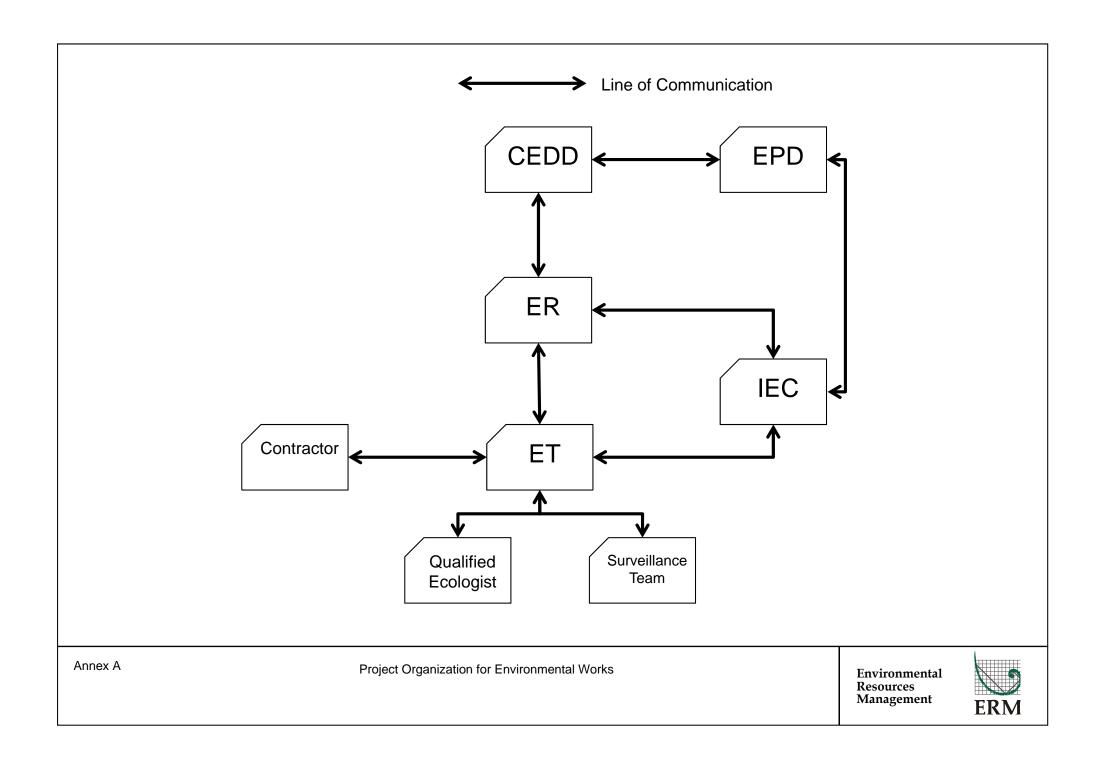
Monitoring of the *in-situ* preserved plant species of conservation importance and monitoring of the transplanted plant species of conservation importance were carried out in the reporting period. Recommendations were given to the Contractors for the deficiencies identified during the inspections.

Environmental site inspections were carried out during the reporting period. Recommendations on remedial actions were given to the Contractors for the deficiencies identified during the site inspections.

There were no notification of summons or prosecution recorded in the reporting period. Three (3) environmental complaints related to Contract 3 were received in the reporting period. Investigations were conducted for the environmental complaints in accordance with the complaint handling process as stated in the Complaint Management Plan.

The ET will keep track on the construction works to confirm compliance of environmental requirements and the proper implementation of all necessary mitigation measures. Annex A

Project Organisation



Annex B

Environmental Mitigation Implementation Schedule

Note: Chapters 1 to 2 of the EIA report present the background information of the Project, identified concurrent projects, objectives and scope for various environmental aspects, and description on alternative options and construction description. Chapters 3 to 12 of the EIA report present the EIA findings and mitigation measures are described below with cross-reference to the EIA report. Chapters 13 to 15 describe the environmental monitoring requirements, summary of environmental outcomes and conclusion.

EIA Ref.	EM&A Log Ref	Recommended Mitigation Measures	Objectives of the Recommended Measures & Main Concerns to address	Implementation Agent	Location / Timing	Implementation Stage	Requirements and / or standards to be achieved
Common	Mitigation	Measures (Applicable to ALL Project Components, including D	Ps and Non-DPs)				
Construc	tion Dust In	npact					
S3.4.6	D1	Water spraying every hour on exposed worksites and haul road.	Minimize dust impact at the nearby sensitive receivers	Contractor	All construction sites	Construction stage	 APCO To control the dust impact to meet HKAQO and TM-EIAO criteria
S3.4.6	D2	The contractor shall follow the procedures and requirements given in the Air Pollution Control (Construction Dust) Regulation	Minimize dust impact at the nearby sensitive receivers	Contractor	All construction sites	Construction stage	 APCO To control the dust impact to meet HKAQO and TM-EIAO criteria
\$3.4.6	D3	 The following dust suppression measures should be incorporated to control the dust nuisance throughout the construction phase: Any excavated or stockpile of dusty material should be covered entirely by impervious sheeting or sprayed with water to maintain the entire surface wet and then removed or backfilled or reinstated where practicable within 24 hours of the excavation or unloading; Any dusty materials remaining after a stockpile is removed should be wetted with water and cleared from the surface of roads; 	Minimize dust impact at the nearby sensitive receivers	Contractor	All construction sites	Construction stage	 APCO To control the dust impact to meet HKAQO and TM-EIAO criteria

EIA Ref.	EM&A Log Ref	Recommended Mitigation Measures	ObjectivesoftheRecommendedMeasures&MainConcerns to address	Implementation Agent	Location / Timing	Implementation Stage	Requirements and / or standards to be achieved
		• A stockpile of dusty material should not be extended beyond the pedestrian barriers, fencing or traffic cones;					
		• The load of dusty materials on a vehicle leaving a construction site should be covered entirely by impervious sheeting to ensure that the dusty materials do not leak from the vehicle;					
		• Where practicable, vehicle washing facilities with high pressure water jet should be provided at every discernible or designated vehicle exit point. The area where vehicle washing takes place and the road section between the washing facilities and the exit point should be paved with concrete, bituminous materials or hardcores;					
		• When there are open excavation and reinstatement works, hoarding of not less than 2.4m high should be provided as far as practicable along the site boundary with provision for public crossing. Good site practice shall also be adopted by the Contractor to ensure the conditions of the hoardings are properly maintained throughout the construction period;					
		• The portion of any road leading only to construction site that is within 30m of a vehicle entrance or exit should be kept clear of dusty materials;					
		• Surfaces where any pneumatic or power-driven drilling, cutting, polishing or other mechanical breaking operation takes place should be sprayed with water or a dust suppression chemical continuously;					
		• Any area that involves demolition activities should be sprayed with water or a dust suppression chemical immediately prior to, during and immediately after the activities so as to maintain the entire surface wet;					
		• Where a scaffolding is erected around the perimeter of a building under construction, effective dust screens,					

EIA Ref.	EM&A Log Ref	Recommended Mitigation Measures	Objectives of the Recommended Measures & Main Concerns to address	Implementation Agent	Location / Timing	Implementation Stage	Requirements and / or standards to be achieved
		sheeting or netting should be provided to enclose the scaffolding from the ground floor level of the building, or a canopy should be provided from the first floor level up to the highest level of the scaffolding;					
		• Any skip hoist for material transport should be totally enclosed by impervious sheeting;					
		• Every stock of more than 20 bags of cement or dry pulverised fuel ash (PFA) should be covered entirely by impervious sheeting or placed in an area sheltered on the top and the 3 sides;					
		• Cement or dry PFA delivered in bulk should be stored in a closed silo fitted with an audible high level alarm which is interlocked with the material filling line and no overfilling is allowed;					
		• Loading, unloading, transfer, handling or storage of bulk cement or dry PFA should be carried out in a totally enclosed system or facility, and any vent or exhaust should be fitted with an effective fabric filter or equivalent air pollution control system; and					
		• Exposed earth should be properly treated by compaction, turfing, hydroseeding, vegetation planting or sealing with latex, vinyl, bitumen, shortcrete or other suitable surface stabiliser within six months after the last construction activity on the construction site or part of the construction site where the exposed earth lies.					
\$3.4.6	D4	Implement regular dust monitoring under EM&A programme during the construction stage.	Monitoring of dust impact	Contractor	Selected dust monitoring stations	Construction stage	• TM-EIAO

EIA Ref.	EM&A Log Ref	Recommended Mitigation Measures	Objectives of the Recommended Measures & Main Concerns to address	Implementation Agent	Location / Timing	Implementation Stage	Requirements and / or standards to be achieved
Construc	tion Noise						
S4.3.4	N1	 Implement the following good site management practices: only well-maintained plant should be operated on-site and plant should be serviced regularly during the construction programme; machines and plant (such as trucks, cranes) that may be in intermittent use should be shut down between work periods or should be throttled down to a minimum; plant known to emit noise strongly in one direction, where possible, be orientated so that the noise is directed away from nearby NSRs; silencers or mufflers on construction equipment should be properly fitted and maintained during the construction works; mobile plant should be sited as far away from NSRs as possible and practicable; material stockpiles, site office and other structures should be effectively utilised, where practicable, to screen noise from on-site construction activities. 	Control construction airborne noise	Contractor	All construction sites where practicable	Construction stage	• Annex 5, TM- EIAO
S4.3.4	N2	Use of quiet plant which should be made reference to the Powered Mechanical Equipment (PME) listed in the Technical Memorandum or the Quality Powered Mechanical Equipment (QPME) / other commonly used PME listed in Environmental Protection Department (EPD) web pages as far as possible which includes the Sound Power Level (SWLs) for specific quiet PME.	Reduce the noise levels of plant items	Contractor	All construction sites where practicable	Construction stage	• Annex 5, TM- EIAO
S4.3.4	N3	Install movable temporary noise barriers (typical design is wooden framed barrier with a small-cantilevered upper portion of superficial density no less than 7kg/m^2 on a skid	items to be used at all		All construction sites where	Construction stage	• Annex 5, TM- EIAO

EIA Ref.	EM&A Log Ref	Recommended Mitigation Measures	Objectives of the Recommended Measures & Main Concerns to address	Implementation Agent	Location / Timing	Implementation Stage	Requirements and / or standards to be achieved
		footing with 25mm thick internal sound absorptive lining), and full enclosure, screen the noisy plants including air compressors, generators etc.	construction sites		practicable		
S4.3.4	N4	Implement a noise monitoring under EM&A programme.	Monitor the construction noise levels at the selected representative locations	Contractor	Selected noise monitoring stations	Construction stage	• TM-EIAO
Operatio	nal Noise (H	Road Traffic Noise)					
S4.5.4	N5	 Provide a series of noise mitigation measures including low noise surfacing material, noise barriers, facades with no openable window, school boundary walls and architectural fins before occupation of the protected NSRs. Locations of noise mitigation measures are stated as following: Year 2023: Facade with no openable window at B1-1 and B1-2 for TCE; TCV-6 for TCW 1.5m long architectural fin at B1-1 and B1-2 for TCE Approx. 50m long, 4m high school boundary wall at possible school development near Tung Chung Area 39 Approx. 120m long, 5m high vertical barrier with 3m cantilevered arm at 45° at the corner at junction between Chung Mun Road and Road L24 Approx. 160m long LNRS along Road L24 Approx. 160m long LNRS along Road L30 Year 2025: Facade with no openable window at B1-1, B1-2, D1-1, 	Reduce operation noise from road traffic	government	Refer to Figure 6.1, Figure 6.1a- b, Figure 6.2, Figures 6.2a-b, Figure 6.3, Figures 6.3a-d, Figure 6.4, and Figures 6.4a-e		• TM-EIAO

EIA Ref.	EM&A Log Ref	Recommended Mitigation Measures	Objectives of the Recommended Measures & Main Concerns to address	Implementation Agent	Location / Timing	Implementation Stage	Requirements and / or standards to be achieved
		D1-2, D2-3 and D2-4 for TCE; TCV-6 for TCW					
		• 1.5m long architectural fin at B1-1, B1-2 and D2-4 for TCE; TCV-1 for TCW					
		• Approx. 60m long, 5m high school boundary wall along Road L3					
		• Approx. 70m long, 5m high school boundary wall with 3m cantilevered arm at 45° along Road L3					
		• Approx. 50m long, 4m high school boundary wall at possible school development near Tung Chung Area 39					
		• Approx. 120m long, 5m high vertical barrier with 3m cantilevered arm at 45° at the corner at junction between Chung Mun Road and Road L24					
		• Approx. 210m long LNRS along Chung Mun Road					
		• Approx. 160m long LNRS along Road L24					
		• Approx. 160m long LNRS along Road L30					
		Year 2027:					
		• Facade with no openable window at A1-1, A1-2, A2-1, A2-2, A2-3, A2-4, B1-1, B1-2, D1-1, D1-2, D2-3 and D2-4 for TCE; TCV-6 for TCW					
		• 1.5m long architectural fin at A2-1, A2-4, B1-1, B1-2 and D2-4 for TCE;					
		• 1.8m long architectural fin at A1-1, A1-2, A2-1 and A2-4					
		• Approx. 60m long, 5m high school boundary wall along Road L3					
		• Approx. 70m long, 5m high school boundary wall with 3m cantilevered arm at 45° along Road L3					
		• Approx. 50m long, 4m high school boundary wall at					

EIA Ref.	EM&A Log Ref	Recommended Mitigation Measures	Objectives of the Recommended Measures & Main Concerns to address	Implementation Agent	Location / Timing	Implementation Stage	Requirements and / or standards to be achieved
		possible school development near Tung Chung Area 39					
		• Approx. 120m long, 5m high vertical barrier with 3m cantilevered arm at 45° at the corner at junction between Chung Mun Road and Road L24					
		• Approx. 210m long LNRS along Chung Mun Road					
		• Approx. 160m long LNRS along Road L24					
		• Approx. 160m long LNRS along Road L30					
		Year 2045:					
		• Facade with no openable window at A1-1, A1-2, A2-1, A2-2, A2-3, A2-4, B1-1, B1-2, C1-1, C2-1, C2-2, D1-1, D1-2, D2-3, D2-4, E1-4 and E1-5 for TCE; TCV-1 and TCV-6 for TCW					
		• 1.5m long architectural fin at A2-1, A2-4, B1-1, B1-2, C1- 1 and D2-4 for TCE; TCV-1 for TCW					
		• 1.8m long architectural fin at A1-1, A1-2, A2-1, A2-4 and C1-1					
		• Approx. 100m long, 5m high absorptive vertical barrier along Road D3					
		• Approx. 50m long, 5m high absorptive vertical barrier with 3m cantilevered arm at 45° along Road L7					
		• Approx. 60m long, 5m high school boundary wall along Road L3					
		• Approx. 70m long, 5m high school boundary wall with 3m cantilevered arm at 45° along Road L3					
		• Approx. 80m long, 4m high school boundary wall along Road L2					
		• Approx. 40m long, 3m high school boundary wall along Road L2					

EIA Ref.	EM&A Log Ref	Recommended Mitigation Measures	Objectives of the Recommended Measures & Main Concerns to address	Implementation Agent	Location / Timing	Implementation Stage	Requirements and / or standards to be achieved
		• Approx. 50m long, 4m high school boundary wall at possible school development near Tung Chung Area 39					
		• Approx. 120m long, 5m high vertical barrier with 3m cantilevered arm at 45° at the corner at junction between Chung Mun Road and Road L24					
		• Approx. 210m long LNRS along Chung Mun Road					
		• Approx. 160m long LNRS along Road L24					
		• Approx. 160m long LNRS along Road L30					
Operatio	nal Noise (I	Fixed Noise)					
S4.6.4	N6	 For existing and planned NSRs which are located near to the proposed noise sources, the following tentative noise mitigation measures are considered: All the pumps should be enclosed inside building structures; Proper selection of quiet plant to reduce the tonality at NSRs; Installation of silencer / acoustic enclosure / acoustic louvers for the exhaust of ventilation system. For underground train stations, sound attenuators with sufficient attenuations can be installed to the ventilation shafts. Openings of ventilation system should be located away from NSRs. 	Reduce operation fixed noise	Relevant government departments / Future Operator	All plant rooms where practicable	Prior to operation of the Project	• Noise Control Ordinance and its TM, TM- EIAO

EIA Ref.	EM&A Log Ref	Recommended Mitigation Measures	Objectives of the Recommended Measures & Main Concerns to address	Implementation Agent	Location / Timing	Implementation Stage	Requirements and / or standards to be achieved
S4.8.4	N7	 Before Phase 1 is occupied: Facade with no openable windows for residential block at B1-2 1.5m long architectural fin at B1-2 Before Phase 3 is occupied: It should be noted that Railway Stations at TCE and TCW and its associated railway system is a Designated Project under Item A.2 of Schedule 2 of TM-EIAO. Hence, the proposed mitigation measures are tentative for cumulative assessment purpose in this EIA and all the mitigation measures will be revised by the railway operator during their Schedule 2 EIA. Approx. 325m long, semi enclosure along the tracks of Tung Chung Line facing A1-2 and C1-1 Approx. 390m long, semi enclosure along the track of Tung Chung Line to Tung Chung direction facing C1-1 to C2-1 Approx. 630m long, semi enclosure along the track of Tung Chung Line to Hong Kong direction facing C1-1 and C2-1 	Reduce operation rail noise	Relevant government departments / Future Operator	Refer to Figure 6.1, Figure 6.1a- b, Figure 6.2, Figures 6.2a-b, Figure 6.3, Figure 6.3, Figure 6.4, and Figures 6.4a-e	population intake	• Noise Control Ordinance and its TM, TM- EIAO

EM&A Log Ref	Recommended Mitigation Measures	Objectives of the Recommended Measures & Main Concerns to address	Implementation Agent	Location / Timing	Implementation Stage	Requirements and / or standards to be achieved
uality (Const	ruction Phase)					
W1	<u>General Construction Activities</u> In accordance with the Practice Note for Professional Persons on Construction Site Drainage, Environmental Protection Department, 1994 (ProPECC PN1/94), best management practices should be implemented on site as far as practicable. The best practices are detailed below:	To minimize water quality impact from construction site runoff and general construction activities	Contractor	All construction sites where applicable	Construction stage	 Water Pollution Control Ordinance ProPECC PN1/94 TM-EIAO
	• At the start of site establishment, perimeter cut-off drains to direct off-site water around the site should be constructed with internal drainage works. Channels, earth bunds or sand bag barriers should be provided on site to direct stormwater to silt removal facilities.;				• TM-DSS	
	• Diversion of natural stormwater should be provided as far as possible. The design of temporary on-site drainage should prevent runoff going through site surface, construction machinery and equipment in order to avoid or minimize polluted runoff. Sedimentation tanks with sufficient capacity, constructed from pre-formed individual cells of approximately 6 to 8 m3 capacities, are recommended as a general mitigation measure which can be used for settling surface runoff prior to disposal. The system capacity shall be flexible and able to handle multiple inputs from a variety of sources and suited to applications where the influent is pumped;					
	• The dikes or embankments for flood protection should be implemented around the boundaries of earthwork areas. Temporary ditches should be provided to facilitate the runoff discharge into an appropriate watercourse, through a silt/sediment trap. The silt/sediment traps should be incorporated in the permanent drainage channels to enhance deposition rates;					
	uality (Const	Log Ref General Construction Activities W1 General Construction Activities In accordance with the Practice Note for Professional Persons on Construction Site Drainage, Environmental Protection Department, 1994 (ProPECC PNI/94), best management practices should be implemented on site as far as practicable. The best practices are detailed below: • At the start of site establishment, perimeter cut-off drains to direct off-site water around the site should be constructed with internal drainage works. Channels, earth bunds or sand bag barriers should be provided on site to direct stormwater to silt removal facilities.; • Diversion of natural stormwater should be provided as far as possible. The design of temporary on-site drainage should prevent runoff going through site surface, construction machinery and equipment in order to avoid or minimize polluted runoff. Sedimentation tanks with sufficient capacity, constructed from pre-formed individual cells of approximately 6 to 8 m3 capacities, are recommended as a general mitigation measure which can be used for settling surface runoff prior to disposal. The system capacity shall be flexible and able to handle multiple inputs from a variety of sources and suited to applications where the influent is pumped; • The dikes or embankments for flood protection should be implemented around the boundaries of earthwork areas. Temporary ditches should be provided to facilitate the runoff discharge into an appropriate watercourse, through a silt/sediment trap. The silt/sediment traps should be incorporated in the permanent drainage channels to	Log Ket Measures & Main Concerns to address Measures & Main Concerns to address Multical Construction Phase) W1 General Construction Activities In accordance with the Practice Note for Professional Persons on Construction Site Drainage, Environmental Protection Department, 1994 (ProPECC PN1/94), best management practices should be implemented on site as far as practicable. The best practices are detailed below: To minimize water quality impact from activities • At the start of site establishment, perimeter cut-off drains to direct off-site water around the site should be constructed with internal drainage works. Channels, earth bunds or sand bag barriers should be provided on site to direct stormwater to silt removal facilities.; Diversion of natural stormwater should be provided as far as possible. The design of temporary on-site drainage should prevent runoff going through site surface, construction machinery and equipment in order to avoid or minimize polluted runoff. Sedimentation tanks with sufficient capacity, constructed from pre-formed individual cells of approximately 6 to 8 m3 capacities, are recommended as a general mitigation measure which can be used for settling surface runoff prior to disposal. The system capacity shall be flexible and able to handle multiple inputs from a variety of sources and suited to applications where the influent is pumped; • The dikes or embankments for flood protection should be implemented around the boundaries of earthwork areas. Temporary ditches should be provided to facilitate the runoff discharge into an appropriate watercourse, through a silt/sediment trap. The silt/sediment traps should be incorporated in the permanent drainage channels to enhance deposition rates; <	Log Ker Measures & Main Concerns to address Agent Measures & Main Concerns to address Multical Construction Phase) W1 General Construction Activities In accordance with the Practice Note for Professional Persons on Construction Site Drainage, Environmental Protection Department, 1994 (Pr-DECC PN1/94), best management practices should be implemented on site as far as practicable. The best practices are detailed below: To minimize water quality impact from constructed off-site water around the site should be constructed off-site water around the site should be constructed with internal drainage works. Channels, earth bunds or sand bag barriers should be provided on site to direct stormwater to silt removal facilities.; To minimize polluted runoff. Sedimentation tanks with sufficient capacity, constructed from pre-formed individual cells of approximately 6 to 8 m3 capacities, are recommended as a general mitigation measure which can be used for settling surface runoff prior to disposal. The system capacity shall be flexible and able to handle multiple inputs from a variety of sources and suited to applications where the influent is pumped; • The dikes or embankments for flood protection should be incorporary ditches should be provided to facilitate the runoff discharge into an appropriate watercourse, through a silt/sediment trap. The silt/sediment traps should be incorporated in the permanent drainage channels to enhance deposition rates;	Log Ker Pressures & Main Agent Construction Phase Pressure Set Main Concerns to address will (Construction Phase) General Construction Activities In accordance with the Practice Note for Professional Persons on Construction Site Drainage, Environmental Protection Department, 1994 (ProPECC PNI/94), best management practices should be implemented on site as far as practicable. The best practices are detailed below: To minimize vater Contractor ageneral construction sites where applicable All construction sites where applicable • At the start of site establishment, perimeter cut-off drains to direct off-site water around the site should be constructed with internal drainage works. Channels, earth bunds or sand bag barriers should be provided as far as possible. The design of temporary on-site drainage should prevent runoff going through site surface, construction machinery and equipment in order to avoid or minimize polluted runoff. Sedimentation tanks with sufficient capacity, constructed from pre-formed individual cells of approximately 6 to 8 m3 capacities, are recommended as a general mitigation measure which can be used for settling surface runoff prior to disposal. The system capacity shall be flexible and able to handle multiple inputs from a variety of sources and suited to applications where the influent is pumped; The dikes or embankments for flood protection should be implemented around the boundaries of earthwork areas. Temporary ditches should be provided to facilitate the runoff discharge into an appropriate watercourse, through a silt/sediment trap. The silt/sediment traps should be incorporated in the permanent drainage channels to enhance deposition rates; The dikes or embankment for logs	Log Ref Agent Timing Stage Measures & Avian Concerns to address Agent Timing Stage

EIA Ref.	EM&A Log Ref	Recommended Mitigation Measures	Objectives of the Recommended Measures & Main Concerns to address	Implementation Agent	Location / Timing	Implementation Stage	Requirements and / or standards to be achieved
		based on the guidelines in Appendix A1 of ProPECC PN 1/94. The detailed design of the sand/silt traps should be undertaken by the contractor prior to the commencement of construction;					
		• Construction works should be programmed to minimize surface excavation works during the rainy seasons (April to September). All exposed earth areas should be completed and vegetated as soon as possible after earthworks have been completed. If excavation of soil cannot be avoided during the rainy season, or at any time of year when rainstorms are likely, exposed slope surfaces should be covered by tarpaulin or other means;					
		• All drainage facilities and erosion and sediment control structures should be regularly inspected and maintained to ensure proper and efficient operation at all times and particularly following rainstorms. Deposited silt and grit should be removed regularly and disposed of by spreading evenly over stable, vegetated areas;					
		• If the excavation of trenches in wet periods is necessary, it should be dug and backfilled in short sections wherever practicable. Water pumped out from trenches or foundation excavations should be discharged into storm drains via silt removal facilities;					
		• All open stockpiles of construction materials (for example, aggregates, sand and fill material) should be covered with tarpaulin or similar fabric during rainstorms. Measures should be taken to prevent the washing away of construction materials, soil, silt or debris into any drainage system;					
		• Manholes (including newly constructed ones) should always be adequately covered and temporarily sealed so as to prevent silt, construction materials or debris being washed into the drainage system and storm runoff being					

EIA Ref.	EM&A Log Ref	Recommended Mitigation Measures	Objectives of the Recommended Measures & Main Concerns to address	Implementation Agent	Location / Timing	Implementation Stage	Requirements and / or standards to be achieved
		directed into foul sewers;					
		• Precautions to be taken at any time of year when rainstorms are likely, actions to be taken when a rainstorm is imminent or forecasted, and actions to be taken during or after rainstorms are summarized in Appendix A2 of ProPECC PN 1/94. Particular attention should be paid to the control of silty surface runoff during storm events;					
		 All vehicles and plant should be cleaned before leaving a construction site to ensure no earth, mud, debris and the like is deposited by them on roads. An adequately designed and sited wheel washing facilities should be provided at every construction site exit where practicable. Wash-water should have sand and silt settled out and removed at least on a weekly basis to ensure the continued efficiency of the process. The section of access road leading to, and exiting from, the wheel-wash bay to the public road should be paved with sufficient backfall toward the wheel-wash bay to prevent vehicle tracking of soil and silty water to public roads and drains; 					
		• Oil interceptors should be provided in the drainage system downstream of any oil/fuel pollution sources. The oil interceptors should be emptied and cleaned regularly to prevent the release of oil and grease into the storm water drainage system after accidental spillage. A bypass should be provided for the oil interceptors to prevent flushing during heavy rain;					
		• Construction solid waste, debris and rubbish on site should be collected, handled and disposed of properly to avoid water quality impacts;					
		• All fuel tanks and storage areas should be provided with locks and sited on sealed areas, within bunds of a capacity equal to 110% of the storage capacity of the largest tank to prevent spilled fuel oils from reaching water sensitive					

EIA Ref.	EM&A Log Ref	Recommended Mitigation Measures	Objectives of the Recommended Measures & Main Concerns to address	Implementation Agent	Location / Timing	Implementation Stage	Requirements and / or standards to be achieved
		 receivers nearby;and Regular environmental audit on the construction site should be carried out in order to prevent any malpractices. Notices should be posted at conspicuous locations to remind the workers not to discharge any sewage or wastewater into the water bodies, mangroves and open sea. 					
S5.4.3	W2	 Sewage from workforce Portable chemical toilets and sewage holding tanks are recommended for handling the construction sewage generated by the workforce. A licensed contractor should be employed to provide appropriate and adequate portable toilets and be responsible for appropriate disposal and maintenance; Notices should be posted at conspicuous locations to remind the workers not to discharge any sewage or wastewater into the nearby environment during the construction phase of the Project; Regular environmental audit on the construction site should be conducted in order to provide an effective control of any malpractices and achieve continual improvement of environmental performance on site. 	To minimize water quality from sewage effluent in construction phase	Contractor	All construction sites where practicable	Construction stage	 Water Pollution Control Ordinance TM-DSS
\$5.4.3	W3	 <u>Construction Works and Bridge Works near Tung Chung</u> <u>Stream</u> Use precast structures or other similar approaches 	To prevent any construction works in river and avoid any direct water quality impact to Tung Chung Stream	Contractor	All construction sites where practicable	Construction stage	• ProPECC PN1/94
S5.4.3	W4	 <u>Construction Works of Sewage Pumping Stations</u> A buffer zone of about 20m or about 30m will be zoned to 	To avoid any direct water quality impact to Tung Chung Stream	Contractor	All construction sites where	Construction stage	• ProPECC PN1/94

EIA Ref.	EM&A Log Ref	Recommended Mitigation Measures	Objectives of the Recommended Measures & Main Concerns to address	Implementation Agent	Location / Timing	Implementation Stage	Requirements and / or standards to be achieved
		prevent any construction works near river.			practicable		
S5.4.3	W5	 <u>Construction Work of Fresh Water and Salt Water Reservoirs</u> Good site management as stipulated in ProPECC PN1/94 will be fully implemented to avoid polluted liquid or solid wastes from falling into the river waters or drainage. 	To avoid water quality impact	Contractor	All construction sites where practicable	Construction stage	• ProPECC PN1/94
S5.4.3	W6	 <u>Construction of Storm Water Management Facilities and</u> <u>Polder Scheme</u> Good site management as stipulated in ProPECC PN1/94 will be fully implemented to avoid polluted liquid or solid wastes from falling into the river waters or drainage. 	To avoid any direct water quality impact to Tung Chung Stream	Contractor	All construction sites where practicable	Construction stage	• ProPECC PN1/94
\$5.4.3	W7	 <u>Groundwater and Runoff for Tunnel Works</u> Cut-and-Cover method for the underpass at Road D1 in Tung Chung East to minimise the intrusion of groundwater. Good site management as stipulated in ProPECC PN1/94 will be fully implemented to avoid polluted liquid or solid wastes from falling into the river waters or drainage. 	To avoid water quality impact	Contractor	All construction sites where practicable	Construction stage	• ProPECC PN1/94
S5.5.8	W8	 <u>Good Management Practice in Construction Phase</u> The following good site management practices shall be adopted for the filling works: Water quality monitoring shall be implemented to ensure effective control of water pollution and recommend additional mitigation measures required; The decent speed of grabs shall be controlled to minimize the seabed impact and to reduce the volume of overdredging; A perimeter silt curtain shall be installed during the entire 	To avoid water quality impact	Contractor	All construction sites where practicable	Construction stage	• ProPECC PN1/94

EIA Ref.	EM&A Log Ref	Recommended Mitigation Measures	Objectives of the Recommended Measures & Main Concerns to address	Implementation Agent	Location / Timing	Implementation Stage	Requirements and / or standards to be achieved
		reclamation periods;					
		• Barges or hoppers shall not be filled to a level which will cause overflow of materials or pollution of water during loading or transportation;					
		• Excess materials shall be cleaned from the decks and exposed fittings of barges before the vessels are moved;					
		• Plants should not be operated with leaking pipes and any pipe leakages shall be repaired quickly;					
		• Adequate freeboard shall be maintained on barges to reduce the likelihood of decks being washed by wave action;					
		• All vessels should be sized so that adequate clearance is maintained between vessels and the seabed in all tide conditions, to ensure that undue turbidity is not generated by turbulence from vessel movement or propeller wash; and					
		• The works shall not cause foam, oil, grease, litter or other objectionable matter to be present in the water within and adjacent to the works site.					
\$5.5.8	W9	• The recovered C&D materials for filling would be ensured no floating or non-inert material by visual inspection, quality assurance, etc.	To avoid water quality impact	Contractor	All construction sites where practicable	Construction stage	• Waste Disposal Ordinance

EIA Ref.	EM&A Log Ref	Recommended Mitigation Measures	Objectives of the Recommended Measures & Main Concerns to address	Implementation Agent	Location / Timing	Implementation Stage	Requirements and / or standards to be achieved
Water Qu	ality (Opera	tional Phase)					
S5.6.10	W10	 The following mitigation measures will be implemented to TCV East, North and West SPS, upgraded CMRSPS, proposed TCE West SPS and TCE East SPS 100% standby pump capacity with spare pump of 50% pump capacity Dual-feed power supply Wet well storage providing up to 6-hours ADWF capacity (equivalent to about 4 hours of response time during peak flow condition); and Emergency communication mechanism amongst relevant government departments. 	To prevent the impact due to the emergency discharge at TCW and TCE		Proposed Sewage Pumping Station at TCW and TCE	Operational Stage	• DSD's Sewerage Manual
S5.6.10	W11	 The following mitigation measures will be implemented to gravity sewers and rising mains Adopt high density polyethylene (HDPE) pipe for proposed gravity sewers and rising mains. Further protection on proposed rising mains with concrete surround will be provided to mitigate the risk of bursting. 	To minimize the risk of bursting and hence bursting discharge from gravity sewers and rising mains	DSD	Proposed rising mains within TCE and TCW	Operational Stage	-
S5.6.10	W12	<u>Maintenance Dredging for the Proposed Marina</u> Silt curtain should be deployed to reduce the sediment dispersion from the dredging inside the marina.	To reduce the sediment dispersion	Future operator	Proposed marina at TCE	Operational Stage	-

EIA Ref.	EM&A Log Ref	Recommended Mitigation Measures	Objectives of the Recommended Measures & Main Concerns to address	Implementation Agent	Location / Timing	Implementation Stage	Requirements and / or standards to be achieved
Sewage d	und Sewerag	e Treatment Implications					
S6.5.4	SS1	 <u>Emergency Discharge of Proposed TCV West SPS, TCV East</u> <u>SPS, TCV North SPS and Upgraded CMRSPS</u> The following mitigation measures will be implemented to TCV East, North and West SPS, and upgraded CMRSPS: 100% standby pumping capacity within each SPS, with spare pump up to 50% pumping capacity stockpiled in each SPS for any emergency use Twin rising mains Dual-feed power supply Emergency storage facilities up to 6-hours ADWF capacity; and Emergency communication mechanism amongst relevant government departments. 	To prevent the impact due to the emergency discharge at TCW	DSD	Proposed Sewage Pumping Station at TCW	Operational stage	N/A
S6.5.4	SS2	 <u>Emergency Discharge of Proposed TCE West SPS and TCE</u> <u>East SPS</u> In order to minimize the impact due to the emergency discharge, the following precautionary measures shall be included in the design of sewage pumping station: 100% standby pumping capacity within each SPS, with spare pump up to 50% pumping capacity stockpiled in each SPS for any emergency use Twin rising mains Dual-feed power supply Emergency storage facilities up to 6-hours ADWF capacity; and Emergency communication mechanism amongst relevant 	To minimize the impact due to the emergency discharge at TCE	DSD	Proposed Sewage Pumping Station at TCE	Operational stage	N/A

EIA Ref.	EM&A Log Ref	Recommended Mitigation Measures	Objectives of the Recommended Measures & Main Concerns to address	Implementation Agent	Location / Timing	Implementation Stage	Requirements and / or standards to be achieved
		government departments.					
S6.5.4	SS3	 The following mitigation measures will be implemented to prevent pipe bursting on Rising Mains within TCE and TCW: Strong pipe – use HDPE pipe with welded joints Concrete encasement – concrete surround all rising mains 	To minimize the risk of bursting and hence bursting discharge from gravity sewers and rising mains	DSD	Proposed rising mains within TCE and TCW	Operational stage	N/A

EIA Ref.	EM&A Log Ref	Recommended Mitigation Measures	Objectives of the Recommended Measures & Main Concerns to address	Implementation Agent	Location / Timing	Implementation Stage	Requirements and / or standards to be achieved	
Waste Ma	Vaste Management (Construction Waste)							
S7.4.1	WM1	 <u>Good Site Practices</u> The following good site practices are recommended throughout the construction activities: nomination of an approved personnel, such as a site manager, to be responsible for the implementation of good site practices, arrangements for collection and effective disposal to an appropriate facility, of all wastes generated at the site; training of site personnel in site cleanliness, appropriate waste management procedures and concepts of waste reduction, reuse and recycling; provision of sufficient waste disposal points and regular collection for disposal; imposition of penalty system on Contractors' improper behaviours when illegal dumping and landfilling outside their respective construction sites, i.e. on nearby farmlands and riverbanks, are reported; appropriate measures to minimise windblown litter and dust during transportation of waste by either covering trucks or by transporting wastes in enclosed containers; regular cleaning and maintenance programme for drainage systems, sumps and oil interceptors; and the contractor should prepare a Waste Management Plan (WMP) as part of the Environmental Management Plan (EMP) in accordance with the ETWB TC(W) No. 19/2005 for construction phase. The EMP should be submitted to the Engineer for approval. Mitigation measures proposed in the EIA Report and the EM&A Manual should be adopted. 	Minimize waste generation during construction	Contractor	All construction sites	Construction stage	• Waste Disposal Ordinance	

EIA Ref.	EM&A Log Ref	Recommended Mitigation Measures	Objectives of the Recommended Measures & Main Concerns to address	Implementation Agent	Location / Timing	Implementation Stage	Requirements and / or standards to be achieved
S7.4.1	WM2	 <u>Waste Reduction Measures</u> Waste reduction is best achieved at the planning and design phase, as well as by ensuring the implementation of good site practices. The following recommendations are proposed to achieve reduction: segregate and store different types of waste in different containers, skip or stockpiles to enhance reuse or recycling of materials and their proper disposal; proper storage and site practices to minimize the potential for damage and contamination of construction materials; plan and stock construction materials carefully to minimize amount of waste generated and avoid unnecessary generation of waste; sort out demolition debris and excavated materials from demolition works to recover reusable/recyclable portions (i.e. soil, broken concrete, metal etc.); provide training to workers on the importance of appropriate waste management procedures, including waste reduction, reuse and recycling. 	Reduce waste generation	Contractor	All construction sites	Construction stage	• Waste Disposal Ordinance
S7.4.1	WM3	 <u>Storage of Waste</u> The following recommendation should be implemented to minimize the impacts: waste such as soil should be handled and stored well to ensure secure containment; and Depends on actual site activities, certain locations within the site area would be used for storage of waste to enhance reuse. However, there would not be any designated location for storage of waste, and the storage locations would need to be adjusted to suite actual site conditions; 	Good site practice to minimize the waste generation and recycle the C&D materials as far as practicable so as to reduce the amount for final disposal	Contractor	All construction sites	Construction stage	 Land (Miscellaneous Provisions) Ordinance Waste Disposal Ordinance ETWB TCW No. 19/2005

EIA Ref.	EM&A Log Ref	Recommended Mitigation Measures	Objectives of the Recommended Measures & Main Concerns to address	Implementation Agent	Location / Timing	Implementation Stage	Requirements and / or standards to be achieved
S7.4.1	WM4	 <u>Collection and Transportation of Waste</u> The following recommendation should be implemented to minimize the impacts: remove waste in timely manner; employ the trucks with cover or enclosed containers for waste transportation; obtain relevant waste disposal permits from the appropriate authorities; and disposal of waste should be done at licensed waste disposal facilities. 	Minimize waste impacts from storage	Contractor	All construction sites	Construction stage	• Waste Disposal Ordinance
S7.4.1	WM5	 <u>Excavated and C&D Materials</u> Wherever practicable, C&D materials should be segregated from other wastes to avoid contamination and ensure acceptability at public fill reception facilities or reclamation sites. The following mitigation measures should be implemented in handling the excavated and C&D materials: maintain temporary stockpiles and reuse excavated fill material for backfilling; carry out on-site sorting; make provisions in the Contract documents to allow and promote the use of recycled aggregates where appropriate; and implement a trip-ticket system for each works contract to ensure that the disposal of C&D materials are properly documented and verified, so as to avoid the illegal dumping and landfilling of C&D materials on farmlands/ riverbanks at TCW; 	Minimize waste impacts from excavated and C&D materials	Contractor	All construction sites	Construction Stage	 Land (Miscellaneous Provisions) Ordinance Waste Disposal Ordinance ETWB TCW No. 19/2005 Project Administrative Handbook for Civil Engineering Works, 2012 Edition

EIA Ref.	EM&A Log Ref	Recommended Mitigation Measures	Objectives of the Recommended Measures & Main Concerns to address	Implementation Agent	Location / Timing	Implementation Stage	Requirements and / or standards to be achieved
		On-site sorting of C&D materials					
		 Reuse of C&D materials Use of Standard Formwork and Planning of Construction Materials purchasing 					
S7.4.1	WM6	<u>Provision of Wheel Wash Facilities</u> Wheel wash facilities have to be provided at the site entrance before the trucks leaving the works area. Dust disturbance due to the trucks transportation to the public road network could be minimized by such arrangement.	Minimize waste impacts from trucks transportation	Contractor	All construction sites	Construction Stage	N/A
S7.4.1	WM7	Excavated Contaminated Soil As a precaution, it is recommended that standard good site practice should be implemented during the construction phase to minimize any potential exposure to contaminated soils or groundwater.	Remediate contaminated soil	Contractor	All construction sites where applicable	Construction stage	• Practice Guide for Investigation and Remediation of Contaminated Land
S7.4.1	WM8	 <u>Excavated Marine Sediments</u> Reference has been made to the sediment testing results. Possible mitigation measures to handle the contaminated/ uncontaminated sediment are summarized as follows. All construction plant and equipment shall be designed and maintained to minimise the risk of silt, sediments, contaminants or other pollutants being released into the water column or deposited in the locations other than designated location. All vessels shall be sized such that adequate draft is maintained between vessels and the sea bed at all states of the tide to ensure that undue turbidity is not generated by turbulence from vessel movement or propeller wash. Adequate freeboard shall be maintained on barges to 	Handle excavated sediment	Contractor	All construction sites where applicable	Construction stage	• ETWB-TCW 34/2002

EIA Ref.	EM&A Log Ref	Recommended Mitigation Measures	Objectives of the Recommended Measures & Main Concerns to address	Implementation Agent	Location / Timing	Implementation Stage	Requirements and / or standards to be achieved
		ensure that decks are not washed by wave action.					
S7.4.1	WM9	 Dumping of excavated sediment Keep and produce logs and other records to demonstrate compliance and ensure journeys are consistent with designated locations Comply with the conditions in the dumping permit. All bottom dumping vessels (hopper barges) shall be fitted with tight fittings seals to their bottom openings to prevent leakage of material. The excavated sediment shall be placed into the disposal pit by bottom dumping. Contaminated marine mud shall be transported by split barge of not less than 750m³ capacity and capable of rapid opening and discharge at the disposal site. Discharge shall be undertaken rapidly and the hoppers shall be closed immediately. Sediment adhering to the sides of the hopper shall not be washed out of the hopper and the hopper shall remain closed until the barge returns to the disposal site. For Type 3 special disposal treatment, sealing of contaminant with geosynthetic containment before dropping into designated mud pit. A geosynthetic containment method is a method whereby the sediments are sealed in geosynthetic containres and, the containers would be dropped into the designated contaminated mud pit where they would be covered by further mud disposal and later by the mud pit capping at the disposal site, thereby fulfilling the requirements for fully confined mud disposal. 	Handle excavated sediment	Contractor	All construction sites where applicable	Construction stage	• ETWB-TCW 34/2002
S7.4.1	WM10	Chemical Waste	Control the chemical waste and ensure proper	Contractor	All construction	Construction stage	• Waste Disposal

EIA Ref.	EM&A Log Ref	Recommended Mitigation Measures	Objectives of the Recommended Measures & Main Concerns to address	Implementation Agent	Location / Timing	Implementation Stage	Requirements and / or standards to be achieved
		If chemical wastes are produced at the construction site, the Contractors should register with EPD as chemical waste producer. Chemical wastes should be stored in appropriate containers and collected by a licensed chemical waste collector. Chemical wastes (e.g. spent lubricant oil) should be recycled at an appropriate facility as far as possible, while the chemical waste that cannot be recycled should be disposed of at either the Chemical Waste Treatment Centre, or another licensed facility, in accordance with the Waste Disposal (Chemical Waste) (General) Regulation.	storage, handling and disposal.		sites		 (Chemical Waste) General) Regulation Code of Practice on the Packaging, Labelling and Storage of Chemical Waste
S7.4.1	WM11	 <u>General Refuse</u> General refuse should be stored in enclosed bins separately from construction and chemical wastes. Recycling bins should also be placed to encourage recycling. Preferably enclosed and covered areas should be provided for general refuse collection and routine cleaning for these areas should also be implemented to keep areas clean. A reputable waste collector should be employed to remove general refuse on a daily basis. 	Minimize production of the general refuse and avoid odour, pest and litter impacts		All construction sites	Construction stage	• Waste Disposal Ordinance
S7.4.1	WM12	<u>Floating Refuse accumulated along the seawall</u> The floating refuse along seawall should be collected to avoid accumulation. In addition, proper seawall design should be employed, and regular checking and cleaning of floating refuse should be implemented.	Control floating refuse and ensure proper disposal	Contractor	Construction sites along seawall	Construction stage	• Waste Disposal Ordinance
Waste Ma	anagement ((Operational Waste)					
S7.4.2	WM13	Illegal dumping and landfilling	Prevent waste from	Relevant	All	Operational stage	

EIA Ref.	EM&A Log Ref	Recommended Mitigation Measures	Objectives of the Recommended Measures & Main Concerns to address	Implementation Agent	Location / Timing	Implementation Stage	Requirements and / or standards to be achieved
		As a Development Permission Area (DPA) plan will be issued by the Town Planning Board as a temporary measure before the formal Outline Zoning Plan (OZP) for Tung Chung New Town Extension is adopted, statutory right to guide and control the development and use of land would be authorised. Should there be illegal dumping and landfilling observed/ reported on nearby farmlands and riverbanks, the government authority should take all necessary actions including but not limited to prosecution to remediate the circumstances.	illegal dumping and landfilling	government departments	construction sites		
S7.4.2	WM14	 <u>Municipal Solid Waste</u> A reputable waste collector should be employed to remove general refuse on a daily basis. A 4-bin recycling system for paper, metals, plastics and glass should be adopted together with a general refuse bin. They should be placed in prominent places to promote waste separation at source. All recyclable materials should be collected by recyclers. 	Remove general refuse generated from the proposed development	FEHD/ Relevant Operators	All construction sites	Operational stage	• Waste Disposal Ordinance
S7.4.2	WM15	 <u>Chemical Waste</u> Localized chemical waste storage areas should be located close to the source of waste generation for temporary storage. Drum-type containers with proper labelling should be used to collect chemical wastes for storage at the designated areas. A licensed collector should be employed for the chemical waste collection and the chemical wastes should be disposed at an appropriate facility, such as Chemical Waste Treatment Centre (CWTC) in Tsing Yi. Collection receipts issued by the licensed collector showing the quantities and types of chemical waste taken off-site and details of the treatment facility should be kept for record. 	Reduce chemical waste due to waste handling	Contractors/ Relevant Operators	All construction sites	Operational stage	

EIA Ref.	EM&A Log Ref	Recommended Mitigation Measures	Objectives of the Recommended Measures & Main Concerns to address	Implementation Agent	Location / Timing	Implementation Stage	Requirements and / or standards to be achieved
\$7.4.2	WM16	 Floating Refuse accumulated along seawall The floating refuse along seawall should be collected to avoid accumulation. 	Control floating refuse and ensure proper disposal		Along seawall	Operational stage	• Waste Disposal Ordinance
\$7.4.2	WM17	 <u>Floating Refuse inside Marina</u> Floating refuse at the marina will be collected and disposed by the licensed waste collector and as required. 	Reduce floating refuse washing up onto marina by currents and wind	-	Marina	Operational stage	• Waste Disposal Ordinance

EIA Ref.	EM&A Log Ref	Recommended Mitigation Measures	Objectives of the Recommended Measures & Main Concerns to address	Implementation Agent	Location / Timing	Implementation Stage	Requirements and / or standards to be achieved
Land Cor	ntamination						
S8.4.1	LC1	Undertaking environmental Site Inspection (SI) for all potentially contaminated sites as listed in the Contamination Assessment Plan (CAP).	contamination potential before the		All potentially contaminate d sites as listed in the CAP	Prior to the construction stage	 Annex 19 of the TM-EIAO, Guidelines for Assessment of Impact On Sites of Cultural Heritage and Other Impacts (Section 3 : Potential Contaminated Land Issues); Guidance Manual for Use of Risk- Based Remediation Goals (RBRGs) for Contaminated Land Management; Guidance Notes for Contaminated Land Assessment and Remediation; and Practice Guide for Investigation and Remediation of Contaminated Land

EIA Ref.	EM&A Log Ref	Recommended Mitigation Measures	Objectives of the Recommended Measures & Main Concerns to address	Implementation Agent	Location / Timing	Implementation Stage	Requirements and / or standards to be achieved
							• Recommendation s in Health Risk Assessment
\$8.4.2	LC2	Re-appraisal would be required for the surveyed sites, other remaining areas of the PDAs and the works areas for the associated infrastructures because the development of these sites/ areas would only commence a number of years later, which may allow changes in the land usage of these sites and may give rise to potential land contamination issues. The Project Proponent's appointed consultant would prepare a supplementary CAP presenting the findings of the re- appraisal and strategy of the recommended SI, if required, and submit to EPD for review and approval.	To assess the latest site situation and identify any potential additional hot spots and contaminated sites.	5 1		Prior to the construction stage	Ditto
S8.5	LC3	After approval of the supplementary CAP and upon completion of the SI works, the PP should prepare and submit a Contamination Assessment Report (CAR) for all potentially contaminated sites listed in the CAP to EPD for agreement.	Present the findings of SI and evaluate the level and extent of potential contamination	Project Proponent / Detailed Design Consultant / Private developer	All the surveyed sites as listed in the CAP, other remaining areas of the PDAs and works areas for the associated infrastructu res	Prior to the construction stage	Ditto
S.8.5	LC4	Preparation and submission of Remediation Action Plan (RAP) to EPD for agreement if land contamination is confirmed.		Detailed Design	All the surveyed sites as listed in the CAP, other remaining	Prior to the construction stage	Ditto

EIA Ref.	EM&A Log Ref	Recommended Mitigation Measures	Objectives of the Recommended Measures & Main Concerns to address	Implementation Agent	Location / Timing	Implementation Stage	Requirements and / or standards to be achieved
			assessment if remediation is required		areas of the PDAs and works areas for the associated infrastructu res		
S.8.5	LC5	Preparation and submission of Remediation Report (RR) to EPD for agreement.	Demonstrate that the decontamination work is adequate and is carried out in accordance with the endorsed CAR and RAP	Detailed Design Consultant /	All the surveyed sites as listed in the CAP, other remaining areas of the PDAs and works areas for the associated infrastructu res	Prior to the construction stage	Ditto

EIA Ref.	EM&A Log Ref	Recommended Mitigation Measures	Objectives of the Recommended Measures & Main Concerns to address	Implementation Agent	Location / Timing	Implementation Stage	Requirements and / or standards to be achieved
Ecology	(Design Ph	ase)	•				
S9.8.1	EC1	Development under the Project have avoided all the recognised sites of conservation importance, including Country Parks,	To protect the recognised sites of conservation importance and habitats inside	PlanD	TCW	RODP	• Not available
S9.8.1	EC2	About 30m buffer zone at the two main branches and the joined outlet section of Tung Chung Stream; and about 20m buffer for the major tributary at Ngau Au of Tung Chung Stream	To protect the Tung Chung Stream	PlanD	Tung Chung Stream	RODP	• Not available
S9.8.2	EC3	Detailed designs should avoid the encroachment of important habitats (e.g. Fung Shui Wood) within the Project Site	To protect the important habitats within Project Site	PlanD	TCW	Design Phase	• Not available
S9.8.2	EC4	Detailed designs of noise barriers to prevent bird collision	To prevent bird collision	HyD	Noise barriers	Design Phase	Guidelines on Design of Noise Barriers
\$9.8.2	EC5	 Measures and suitable designs of sewage pumping stations to prevent emergency discharge accidents in TCE and TCW 100% standby pumping capacity within each SPS, with spare pump up to 50% pumping capacity stockpiled in each SPS for any emergency use Twin rising mains Dual-feed power supply Emergency storage facilities up to 6-hours ADWF capacity; and Emergency communication mechanism amongst relevant government departments. 	To protect the water bodies from impacts due to emergency discharge in TCE and TCW	DSD	Proposed and Upgraded Sewage pumping stations at TCE and TCW	Design Phase	• DSD standards

EIA Ref.	EM&A Log Ref	Recommended Mitigation Measures	Objectives of the Recommended Measures & Main Concerns to address	Implementation Agent	Location / Timing	Implementation Stage	Requirements and / or standards to be achieved
Ecology (Constructio	on Phase)					
\$9.8.2	EC6	Adoption of non-dredged reclamation method	To maintain the marine water quality	Contractor	Reclamation area of TCE and Road P1	Construction phase	 EIA Contractual requirements
S9.8.3	EC7	Compensation woodland planting	To compensate loss of woodland, fung shui wood and orchard	Contractor	Uphill of Sheung Lei Pai FSW and Tung Chung Road	phase	 EIA Contractual requirements
\$9.8.3	EC8	Planting of emergent plant	To provide habitats for this Jhora Scrub Hopper, and to compensate the loss of their habitats (wet abandoned agricultural land) in northern section of Fong Yuen	DSD / Contractor	Inside the future River Park	Construction phase	 EIA Contractual requirements
S9.8.3	EC9	Capture-and-translocation exercise	Minimize the potential impact to amphibian species of conservation importance including Romer's Tree Frog and Chinese Bullfrog due to site formation	For public works, provided by the government departments responsible for the construction of those public works or the site formation works . For TCV-1 and	Public works near the eastern branch of Tung Chung Stream, in particular 1) the River Park, 2) the Distributor Road along	Capture-and- translocation exercise before commencement of site formation	 EIA Contractual requirements Explanatory statement of the OZP (for private lots)

EIA Ref.	EM&A Log Ref	Recommended Mitigation Measures	Objectives of the Recommended Measures & Main Concerns to address	Implementation Agent	Location / Timing	Implementation Stage	Requirements and / or standards to be achieved
				TCV-5, where the lands within mostly belong to private lots, the future project proponents of those private lots, via the established mechanism for land transaction application.	branch of Tung Chung Stream, 3) the road upgrade along the existing Shek Mun		
S9.8.3	EC10	Preservation and/or Transplantation of plant species of conservation importance and the following monitoring of preserved/transplanted plant individuals	Protection of plant species of conservation importance	For public works, provided by the government departments responsible for the construction of those public works or the site formation works.	Within construction sites All areas for public works Also be required in private lands	For preservation and/or transplantation, before commencement of site formation.	 Contractual requirements

EIA Ref.	EM&A Log Ref	Recommended Mitigation Measures	Objectives of the Recommended Measures & Main Concerns to address	Implementation Agent	Location / Timing	Implementation Stage	Requirements and / or standards to be achieved
				For TCV-1, where the lands within mostly belong to private lots, the future project proponents of those private lots, via the established mechanism for land transaction application.	in TCV-1.		
S9.8.3	EC11	Defining and maintaining construction site boundaries (including erection of site hoarding, fences etc.)	Screen construction disturbance to the nearby habitats	Contractor	Along the boundary of construction sites and buffer zones of Tung Chung Streams, along the boundary of mature woodland and Fung Shui Wood, and along the boundary between TCV-6 and the middle section of Fong Yuen	commencement of site formation	• EIA • Contractual requirements
S9.8.3	EC12	Protection of Tung Chung Stream	Minimize the potential water pollution due to	Contractor	Within construction	Construction	• EIA

EIA Ref.	EM&A Log Ref	Recommended Mitigation Measures	Objectives of the Recommended Measures & Main Concerns to address	Implementation Agent	Location / Timing	Implementation Stage	Requirements and / or standards to be achieved
			construction of road crossings or other works near Tung Chung Stream		sites	phase	Contractual requirements
S9.8.3	EC13	Implementation of standard site practices	Minimize the potential impact due to dust, noise and runoff during construction phase	Contractor	Within construction sites	Construction phase	 EIA Contractual requirements
S9.8.4	EC14	Adopting Eco-shoreline design	To mitigate the impact of the marine loss	CEDD	Along future seawall	Construction stage	EIAContractual requirements
S9.8.4	EC15	Strict enforcement on no-dumping	Minimise the potential impact to marine habitats	Contractor	In reclamation area as well as all works area and travel route of works vessels	Before and during construction phase	 EIA Contractual requirements
S9.8.4	EC16	Spill response plan	Minimise the potential impact to marine habitats	Contractor	In reclamation area as well as all works area and travel route of works vessels	Before and during construction phase	 EIA Contractual requirements
S.9.8.4	EC17	Control and minimization of marine traffic by including using larger-sized barges, land transportation of materials, reuse of excavation and C&D materials and speed limits &	Reduce marine traffic	Contractor	In reclamation area as well	Construction phase	• EIA • Contractual

EIA Ref.	EM&A Log Ref	Recommended Mitigation Measures	Objectives of the Recommended Measures & Main Concerns to address	Implementation	Location / Timing	Implementation Stage	Requirements and / or standards to be achieved
		regular routes of works vessels			as all works area and travel route of works vessels		requirements
\$9.8.4	EC18	Dolphin exclusion zone and dolphin watching plan	Protection of CWD	Contractor	In reclamation area as well as all works area	Construction phase	 EIA Contractual requirements
\$9.8.4	EC19	Speed limits and regular routes of works vessels; Prepare and submit a "Works Vessel Travel Route Plan"	Protection of CWD	Contractor	In reclamation area as well as all works area	Construction phase	 EIA Contractual requirements
S9.11.1	EC20	Monitoring of compensatory planting woodland	Monitor the survival of trees and establishment of the woodland	CEDD/ Contractor	Areas of compensator y woodland planting	Quarterly for 3 years after completion of planting works	 EIA Contractual requirements
S9.11.1	EC21	Monitoring of translocated amphibians	Monitor the effectiveness of the translocation programme	Public works: Responsible government departments / Contractor Private lots: Private developers	Release sites for translocated amphibians	After translocation exercise. At least three surveys in each release site during the breeding season, preferably monthly between April and June,	 EIA Contractual requirements Explanatory statement of the OZP (for private lots)
S9.11.1	EC22	Monitoring of preserved / transplanted plant species	Monitor and evaluate	Public works:	Construction	After	• EIA

EIA Ref.	EM&A Log Ref	Recommended Mitigation Measures	Objectives of the Recommended Measures & Main Concerns to address	Implementation Agent	Location / Timing	Implementation Stage	Requirements and / or standards to be achieved
			the effectiveness of the preservation and transplantation programme.	Responsible government departments / Contractor Private lots: Private developers	sites for preserved plants; recipient sites for transplanted plants	transplantation or preservation. For transplanted individuals, for two years, monthly for the first year, and then quarterly for the second year. For the preserved individuals, monthly throughout the construction.	 Contractual requirements Explanatory statement of the OZP (for private lots)
S9.11.1	EC23	Monitoring of Tung Chung Stream and Wong Lung Hang Stream EISs	Protect the EISs	Contractor	Tung Chung Stream and Wong Lung Hang Stream	Construction phase and post- construction phase	 EIA Contractual requirements
9.11.2	EC24	Monitoring of Tung Chung Bay and Tai Ho Wan	Protect Tung Chung Bay and Tai Ho Wan	Contractor	Tung Chung Bay and Tai Ho Wan	Construction phase and post- construction phase	 EIA Contractual requirements
Ecology (Operationa	l Phase)					
S9.11.1	EC25	Monitoring of emergent plant inside River Park	Monitor the survival of emergent plant	DSD/ Contractor	Three months after completion of planting in future River Park	Quarterly for 2 years after completion of planting works	 EIA Contractual requirements

EIA Ref.	EM&A Log Ref	Recommended Mitigation Measures		Implementation Agent		Implementation Stage	Requirements and / or standards to be achieved
9.11.2	EC26	Eco-shoreline monitoring	Monitor the colonisation and establishment of fauna and/or flora, water quality, and recruitments of fisheries species	CEDD/ Contractor	Eco- shoreline at TCE PDA reclamation	nhase twice in	 EIA Contractual requirements

EIA Ref.	EM&A Log Ref	Recommended Mitigation Measures	Objectives of the Recommended Measures & Main Concerns to address	Implementation Agent	Location	Implementation Stage	Requirements and / or standards to be achieved
Fisheries	5						
S10.8	F1	Good Site Practices	To protect the fisheries resources	Contractor	In reclamation area	Construction phase	 EIA Contractual requirements
S10.8	F2	No dumping	To protect the fisheries resources	Contractor	In reclamation area	Construction phase	EIAContractual requirements
S10.8	F3	Spill response plan	To protect the fisheries resources	Contractor	In reclamation area	Construction phase	EIAContractual requirements
S10.9	F4	Follow the mitigation measures proposed in the water quality assessment for the construction and operation phases of the project.	To protect the fisheries resources	Contractor	Waters in Northern Lantau	Construction phase and operation phase	 EIA Contractual requirements
S10.9	F5	Follow the mitigation measure of eco-shoreline in ecology chapter for the construction and operation phases of the project.	To enhance the fisheries resources	Contractor	Eco- shorelines	Construction phase and operation phase	EIAContractual requirements

EIA Ref.	EM&A Log Ref	Recommended Mitigation Measures	Objectives of the Recommended Measures & Main Concerns to address	Implementati on Agent	Location	Implementation Stage	Requirements and / or standards to be achieved
Landsca	oe and Visua	l (Construction Phase)					
S11.7 MM1	LV1	Optimisation of Construction Areas & Providing Temporary Landscape on Temporary Construction – Construction areas' control shall be enforced, where possible, to ensure that the landscape and visual impacts arising from the construction activities are minimised. It includes reduction of the extent of working areas and temporary works areas, management on storing and using	Minimise the landscape and visual impacts arising from the construction activities	Relevant Government Departments / Private Sector	Through-out Tung Chung West (TCW) area and Tung Chung East (TCE) area	Construction Phase	
		the construction equipment and materials, and consideration of detailed schedules to shorten the construction period. Temporary landscape treatments are considered to be adopted such as applying hydro-seeding on temporary stockpiles and reclamation areas to alleviate the potential impacts.					
S11.7 MM2	LV2	Minimize Topographical Change – The footprint of construction elements and temporary works areas should be optimised to reduce topographical/ landform changes, as well as reduce land take and interference with natural terrain. Where there is a need to significantly cut into the existing landform, retaining walls and cut slopes should be considered as appropriate. To minimize landform changes and land resumption,	Reduce topographical changes and minimize land resumption	Relevant Government Departments / Private Sector	Through-out TCW area	Prior to Construction & Construction Phase	• GEO Publication No/1/2011, Technical Guidelines on Landscape Treatment for Slopes
		earthworks and engineered slopes should be designed to be a visually interesting, compatible with the surrounding landscape and to mimic the natural contouring and terrain as appropriate.					
S11.7 MM3	LV3	Preservation of Potentially Registerable OVTs, Rare and Protective Vegetation – Exiting trees to be retained within the Project Site should be carefully protected during construction. In particular Potentially Registerable OVTs are considered to be preserved according to ETWB	Protect and Preserve Trees	Relevant Government Departments / Private Sector	Onsite, particularly for TCW area	Prior to Construction & Construction Phase	• ETWB TC(W) No.29/2004 and DEVB TC(W)

EIA Ref.	EM&A Log Ref	Recommended Mitigation Measures	Objectives of the Recommended Measures & Main Concerns to address	Implementati on Agent	Location	Implementation Stage	Requirements and / or standards to be achieved
		Technical Circular (Works) No. 29/2004. Rare and Protective Vegetation shall be protected following Forestry Regulations (Cap.96) and Protection of Endangered Species of Animals and Plants Ordinance (Cap.586). Detailed Tree Protection Specification shall be provided in the Contract Specification according to DEVB TCW No. 10/2013 Tree Preservation. Following DEVB (GLTM) Guidelines for Tree Preservation during Development, the Contractor shall be required to submit, for approval, a detailed working method statement for the protection of trees prior to undertaking any works adjacent to all retained trees, including trees in contractor's works areas. A detailed tree survey will be carried out for the Tree Removal Application (TRA) process which will be carried out at the later detailed design stage of the Project. The detailed tree survey will propose which trees should be retained, transplanted or felled and will include details of tree protection measures for those trees to be retained.					No.10/2013. • Greening, Landscape and Tree Management Section (GLTM) of the Development Bureau, Guidelines on Tree Preservation during Development (April, 2015)
S11.7 MM4	LV4	Transplanting of Existing Trees – Trees unavoidably affected by the Project works should be transplanted where practical. Trees should be transplanted straight to their final receptor locations within the site and not held in a temporary nursery as far as possible. A detailed Tree Transplanting Specification shall be provided in the Contract Specification, where applicable. Sufficient time for necessary tree root and crown preparation periods shall be allowed in the project programme. A detailed transplanting proposal will be submitted to relevant government departments for approval in accordance with DEVB TCW 10/2013 and LAO PN 7/2007 and final locations of transplanted trees should be agreed prior to commencement of the work. For trees associated with highways e.g. roadside planting	Transplant Trees where suitable for transplantation	Relevant Government Departments / Private Sector	Onsite where possible, otherwise consider offsite locations	Prior to Construction & Construction Phase	 DEVB TC(W) No.10/2013 and LAO PN7/2007 HyD HQ/GN/13 Interim Guidelines for Tree Transplanting Works under Highways Department's Vegetation Maintenance

EIA Ref.	EM&A Log Ref	Recommended Mitigation Measures	Objectives of the Recommended Measures & Main Concerns to address	Implementati on Agent	Location	Implementation Stage	Requirements and / or standards to be achieved
		along highways, that are unavoidably affected and should be transplanted. HyD HQ/GN/13 'Interim Guidelines for Tree Transplanting Works under Highways Department's Vegetation Maintenance Ambit' should be referred to.					Ambit • GLTM of the Development Bureau, Guidelines on Tree Preservation during Development (April, 2015)
S11.7 MM5	LV5	Screen hoarding – To reduce negative visual impact, construction site hoarding should be erected around the site to screen pedestrian level views into the construction area from visual sensitive receivers. Hoarding design should consider greening measures such as colour and form should be adopted to improve its visual appearance.	To screen undesirable views of the work site.	Relevant Government Departments / Private Sector	Through-out TCW and TCE areas	Construction Phase	
S11.7 MM6	LV6	Adopting Non-dredge Method for the Reclamation – In order to minimize the potential adverse impacts caused by the reclamation, a number of alternative construction methodologies has been critically examined. After considering all the options such as fully dredged, partially dredged and non-dredged methods for seawall construction and reclamation, non-dredged method for both the seawall construction and reclamation are recommended so as to minimize the generation of dredged sediment.	Minimize the potential adverse impacts caused by the reclamation	Relevant Government Departments / Private Sector	Through-out TCE area	Construction Phase	• Foreshore and Sea-bed (Reclamations) Ordinance (Cap.127)
S11.7 MM7	LV7	Protection of Natural Rivers and Streams – For all the natural rivers and streams inside the development area, in accordance with ETWB TCW 5/2005, consideration of protection measures should be made to minimize any impacts from the construction works, especially those	Protection of Natural Rivers and Streams Minimize the impacts from the construction works	Relevant Government Departments / Private Sector	Through-out TCW area	Prior to Construction & Construction Phase	 EPD ProPECC PN1/94 Construction Site Drainage. DSD Technical

EIA Ref.	EM&A Log Ref	Recommended Mitigation Measures	Objectives of the Recommended Measures & Main Concerns to address	Implementati on Agent	Location	Implementation Stage	Requirements and / or standards to be achieved
		development near Tung Chung Stream. According to the latest RODP, a 30m buffer zone will be zoned as "CA". Precast structures or other similar approaches will be used to prevent / minimise any construction works in river and thus to avoid any direct water quality impact. Good site management as stipulated in ProPECC PN1/94 will be fully implemented to avoid polluted liquid or solid wastes from falling into the river waters.					Circular No. 2/2004. • ETWB TC(W) No.5/2005 Protection of natural streams/rivers from adverse impacts arising from construction works
S11.7 MM8	LV8	Preservation of Natural Coastline – The natural coastline along the proposed "RO" of the RODP in TCW should be preserved. The remaining natural shorelines in Tung Chung Bay including sandy shores close to the Tung Chung old pier will be conserved as a Waterfront Park according to the latest RODP.	Preservation of Natural Coastline	Relevant Government Departments	Onsite where possible	Prior to Construction & Construction Phase	
S11.7 MM9	LV9	Providing Natural Rock Material/ Planting for Artificial Seawall – There would be inevitable permanent losses of marine waters (seabed and water column), and direct impacts on existing artificial seawalls due to the reclamation. To minimize the impacts, the design of the future seawall like 'eco-shoreline' could be improved to provide high ecological functions and mitigate the impact of the loss.	Mitigate the impacts on existing artificial seawalls	Relevant Government Departments	Onsite where possible	Prior to Construction & Construction Phase	
		An 'eco-shoreline' is any shoreline which provides beneficial functions to the local ecosystem through a range of active or passive solutions, whilst providing coastal protection. By means of using natural rock materials for artificial seawall and considering to introduce a native vegetation buffer directly behind the top of seawalls as appropriate to create habitat, shelter and a source of food					

EIA Ref.	EM&A Log Ref	Recommended Mitigation Measures	Objectives of the Recommended Measures & Main Concerns to address	Implementati on Agent	Location	Implementation Stage	Requirements and / or standards to be achieved
		for benefiting both terrestrial and aquatic species along the foreshore, these measures can help to enhance the ecological functions and 'natural-look' of the shoreline, and the potential impacts will be mitigated.					
Landscap	e and Visua	l (Operational Phase)					
S11.7 MM10	LV10	Compensatory Planting – Compensatory planting for felled trees shall be provided to the satisfaction of relevant Government departments. Required numbers and locations of compensatory trees shall be determined and agreed separately with Government during the Tree Removal Application process under DEVB TCW No. 10/2013 and LAO PN 7/2007. The location of compensatory planting is proposed at the potential open areas such as open spaces, amenity areas, open areas of the streetscapes including roadside planting, as well as the open areas within development lots. The species to be planted should be all native species, taken "Characteristics of Major Local Tree Species Propagated by AFCD" as a reference. A search of species to be planted will be conducted in a further detailed stage.	Compensate for trees and shrubs lost due to the Project	Relevant Government Departments / Private Sector	Onsite where possible, particular-ly for TCW area	Prior to Construction, Construction Phase & Maintenance in Operation Phase	 DEVB TC(W) No.10/2013 and LAO PN 7/2007. GLTM of the Development Bureau, Guidelines on Tree Preservation during Development (April, 2015)
S11.7 MM11	LV11	Woodland Restoration – A search of area to mitigate the loss of woodland has been conducted. Priority has been given to the practicability of compensation of woodland within the boundary of RODP. Given the nature of the project is to provide development opportunities to satisfy the needs for the society in general and the aspirations of local communities, compensation of woodland is only possible for the areas beyond the RODP. It is considered that the areas adjoining the woodlands near the existing services reservoirs, and hillsides to the east of Tung Chung Road, would be suitable locations. The advantage of these locations is that there are existing woodlands immediately	Reprovide areas of woodland to compensate for those areas of quality woodland lost	CEDD /AFCD	In areas identified and as agreed with AFCD	Prior to Construction, Construction Phase & Maintenance in Operation Phase	 DEVB Technical Circular Works 10/2013- Tree Preservation GLTM of the Development Bureau, Guidelines on Tree Preservation

EIA Ref.	EM&A Log Ref	Recommended Mitigation Measures	Objectives of the Recommended Measures & Main Concerns to address	Implementati on Agent	Location	Implementation Stage	Requirements and / or standards to be achieved
		downhill to the location and the Sheung Ling Pei Fung Shui Wood is further downhill behind Sheung Ling Pei Village, planting new woodland areas adjoining existing woodlands would form an ecological linkage and increase the overall habitat size, and hence would help to enhance the ecological and landscape values in the long run.					during Development (April, 2015)
		It is noted that the compensation trees for landscape impacts will also be planted near the future service reservoirs. The tree species to be planted should be all native species for woodland compensation, and the two areas uphill to Sheung Ling Pei should also make reference to the existing tree species reported in Fung Shui Woods habitat.					
S11.7 MM12	LV12	Screen Planting – Tall screen/buffer trees and shrubs should be planted to screen proposed structures such as roads and buildings. This measure will form part of the compensatory planting and will improve compatibility with the surrounding environment and create a pleasant pedestrian environment.	To screen proposed structures Improve compatibility with the surrounding environment	Relevant Government Departments	Through-out the working sites of the TCW and TCE areas	Prior to Construction, Construction Phase & Maintenance in Operation Phase	• HyD HQ/GN/15– Guidelines for Greening Works along Highways.
S11.7 MM13	LV13	Roadside Planting – Roadside greening is proposed alongside all roads within the possible developments. It will enhance local identity, if theme planting is used, and reduce visual impact through screening. At-grade road planting should be considered along central dividers and on road islands e.g. in the middle of roundabouts.	Soften the hard, straight edges and provide greening along the roads; Improve the visual amenity	Relevant Government Departments	Along new roads, and On appropriate viaducts	Prior to Construction, Construction Phase & Maintenance in Operation Phase	 HyD HQ/GN/15– Guidelines for Greening Works along Highways. Development Bureau Technical Circular Works No.2/2012 – Allocation of Space for Quality

EIA Ref.	EM&A Log Ref	Recommended Mitigation Measures	Objectives of the Recommended Measures & Main Concerns to address	-	Location	Implementation Stage	Requirements and / or standards to be achieved
							Greening on Roads

EIA Ref.	EM&A Log Ref	Recommended Mitigation Measures	Objectives of the Recommended Measures & Main Concerns to address	Implementati on Agent	Location	Implementation Stage	Requirements and / or standards to be achieved
S11.7 MM14	LV14	Aesthetic Design of Built Development – The planning of the revised RODP has considered reducing potential visual impacts, enhancing visual amenity and keeping visual corridors. The proposed development will ensure the building massing is compatible with its surroundings. To improve visual amenity, natural building materials could be used on building facades. For example, stone and timber should be considered for architectural features; light earthy tone colours such as shades of green, shades of grey, shades of brown and off-white should be considered for the façade treatment to reduce the visibility of the development components. The form, textures, finishes and colours of the proposed development components should aim to be compatible with the existing surroundings. It would only be implemented for public developments/projects.	Improve visual amenity of the new buildings, keep visual corridors and integrate as possible into the surrounding landscape	Relevant Government Departments	Through-out the TCW and TCE areas	Prior to Construction, Maintenance in Operation Phase	 Hong Kong Planning Standards and Guidelines (HKPSG) issued by the Planning Department (As at Aug 2011); PNAP APP- 152, Sustainable Building Design Guidelines
S11.7 MM15	LV15	 Maximise Greening on Structures – The Government has been actively promoting greening in buildings and structures such as bridges to improve the environment. This includes actively implementing rooftop greening or vertical greening, as where practicable to enhance the cityscape and mitigate the heat island effect in urban areas. For the new built forms in TCW and TCE, it is considered the implementation of the following greening measures could alleviate the landscape and visual impacts of new development and help the development blend in with its surrounding landscape: Sky Garden: Refuge floors or voids in building mass formed by partial removal of floor plates on certain building storeys provise opportunities for sky gardens for the proposed built development. It can allow views through the development to the background formed by the natural hillsides and 	Maximise Greening coverage Enhance visual amenity, create visual corridors and integrate as possible into the surrounding landscape	Relevant Government Departments	On appropriate buildings and structures	Prior to Construction, Construction Phase & Maintenance in Operation Phase	 Development Bureau Technical Circular (Works) No. 3/2012 Site Coverage of Greenery for Government Building Projects PNAP APP- 152, Sustainable Building Design Guidelines

developmen Circular (C Greenery Developme private dev with inade implemente Design Gui • Green Roo completed Hong Kon concepts au recommend application into accoun and TCE. alleviated a enhanced. applicable to and should Sustainable 152. Releva (Works) No	d Mitigation Measures	Objectives of the Recommended Measures & Main Concerns to address	Implementati on Agent	Location	Implementation Stage	Requirements and / or standards to be achieved
completed Hong Kom concepts an recommend application into accoun and TCE. alleviated a enhanced. applicable t and should Sustainable 152. Releva (Works) No	the visual amenity effectively. For public ents, relevant technical document Technical (Works) No. 3/2012 Site Coverage of for Government Building Projects by nent Bureau in 2011 shall be referred to. For evelopments, it is only applicable to sites lequate greening coverage and should be tted in accordance with Sustainable Building uidelines PNAP APP-152.					
Bureau in developmen Circular (Greenery Developme private dev with inade implemente Design Gui	bof: The Architectural Services Department d the Study on Green Roof Application in ong in 2007 which reviewed the latest and design technology of green roof and nded technical guidelines suitable for in in Hong Kong. The study will be taken out to the new buildings to be built in TCW d. Landscape and visual impact can be and the landscape and visual value can be and the landscape and visual value can be . For private development, it is only e to sites with inadequate greening coverage ild be implemented in accordance with le Building Design Guidelines PNAP APP- want technical document Technical Circular No. 3/2012 Site Coverage of Greenery for ent Building Projects by Development in 2011 shall be reference. For public ents, relevant technical document Technical (Works) No. 3/2012 Site Coverage of for Government Building Projects by nent Bureau in 2011 shall be referred to. For evelopments, it is only applicable to sites dequate greening coverage and should be ited in accordance with Sustainable Building uidelines PNAP APP-152. Green: Planting of climbers to grow up					

EIA Ref.	EM&A Log Ref	Recommended Mitigation Measures	Objectives of the Recommended Measures & Main Concerns to address	Implementati on Agent	Location	Implementation Stage	Requirements and / or standards to be achieved
		 vertical surfaces where appropriate (e.g. building edges), to soften hard structures and facilities. Relevant technical document Technical Circular (Works) No. 3/2012 Site Coverage of Greenery for Government Building Projects by Development Bureau in 2011 shall be observed. For public developments, relevant technical document Technical Circular (Works) No. 3/2012 Site Coverage of Greenery for Government Building Projects by Development Bureau in 2011 shall be reference. For private development, it is only applicable to sites with inadequate greening coverage and should be implemented in accordance with Sustainable Building Design Guidelines PNAP APP-152. Greening on infrastructure: Planting could be provided on infrastructure such as bridges where appropriate to enhance greenery to soften its built edges. Screen planting could be provided near infrastructure to reduce any undesirable visual impacts. 					
S11.7 MM16	LV16	Noise barrier design – The visual impact of noise mitigation measures will be mitigated by appropriate detailed design, including suitable combination of transparent and sound absorbent materials, appropriate colour selection of panels and supporting structures, or provision of at-grade planting of trees, shrubs and/or climbers camouflage to the barriers, as well as design of supporting structures to incorporate a high level of quality and aesthetics. A combination of transparent panels at top and solid panels at bottom would lighten the visual impact, and at the same time maintain the attractiveness by using colourful panels. The noise barriers would be implemented for District Distributor Roads and Local Distributor Roads at both TCE and TCW area.	Minimize the visual impact from the structures of noise barriers	HyD	Noise barriers within the TCW and TCE areas	Prior to Construction, Construction Phase & Maintenance in Operation Phase	 GLTM of the Development Bureau's Guidelines on Greening of Noise Barriers (April 2012). Guidelines on Design of Noise Barriers by HyD and EPD in 2003

EIA Ref.	EM&A Log Ref	Recommended Mitigation Measures	Objectives of the Recommended Measures & Main Concerns to address	Implementati on Agent	Location	Implementation Stage	Requirements and / or standards to be achieved
S11.7 MM17	LV17	Landscape Treatment for Polders & Attenuation Ponds – There would be polders and attenuation ponds in TCW. While they are primarily used for receiving and treating surface runoff and alleviating the flood risk during heavy rainfall, the design of those has provided an opportunity to have a synergy to enhance both the ecological and landscape values together.	Enhance the landscape and visual value	DSD	Polders & Attenuation Ponds where possible	Prior to Construction, Construction Phase & Maintenance in Operation Phase	
		Depending on detailed design, part of these attenuation ponds (mainly the biofiltration zone) could be refined in an appropriate manner, without compromising its primary functions of treating surface runoff and flood protection, to incorporate ecological and landscape design such as planting of aquatic plants and butterfly foodplant for providing the landscape and ecological enhancement.					
Landscape	e and Visua	l (Construction & Operational Phase)					
S11.7 MM18	LV18	Landscaping on Slopes – Hydro seeding of modified slopes should be done as soon as grading works are completed to prevent erosion and subsequent loss of landscape resources and character. Woodland tree seedlings and/ or shrubs should be planted where gradient and site conditions allow. In addition, landscape planting should be provided for the retaining structures associated with modified slopes where	Enhance landscape value, plant diversity and their visual appearance	CEDD	Onsite, particularly in TCW area	Prior to Construction, Construction Phase & Maintenance in Operation Phase	GEO Publication No.1/2011 Technical Guidelines on Landscape Treatment for Slopes by CEDD in 2011
S11.7 MM19	LV19	condition allow. Landscape Treatment on Channelized Watercourses – For the channelized watercourses in Tung Chung Stream that will be dechannelized, the Drainage Services Department Practice Note No.1/2005 – Guidelines on Environmental Considerations for River Channel Design, should be considered and appropriate measures included ensuring the new watercourses match the existing as far as possible.	Avoid direct impacts on the watercourse Improve the visual amenity	CEDD	The channelized watercourses throughout the TCW area	Prior to Construction, Construction Phase & Maintenance in Operation Phase	• Drainage Services Department Practice Note No.1/2005 – Guidelines on Environmental

EIA Ref.	EM&A Log Ref	Recommended Mitigation Measures	Objectives of the Recommended Measures & Main Concerns to address	Implementati on Agent	Location	Implementation Stage	Requirements and / or standards to be achieved
		Measures can include enhancement planting to upgrade the channels as appropriate, including consideration of wetland planting along embankments where appropriate; as well as consideration of the best materials for the channel lining (e.g. gabion).					Considerations for River Channel Design
S11.7 MM20	LV20	Light Control – Construction day and night time lighting should be controlled to minimize glare impact to adjacent VSRs during the construction stage. Street and night time lighting shall also be controlled to minimize glare impact to adjacent VSRs during the operation phase.	Minimize negative glare impact to adjacent VSRs	Relevant Government Departments / Private Sector	Through-out the TCW and TCE areas	Construction Phase & Operation Phase	

EIA Ref.	EM&A Log Ref	Recommended Mitigation Measures	Objectives of the Recommended Measures & Main Concerns to address	Implementation Agent	Location / Timing	Implementation Stage	Requirements and / or standards to be achieved
Cultural I	Heritage Im	pact (Construction and Operational Phase)					
S.12.5	СНІ	 <u>Terrestrial Archaeology</u> Implement rescue excavations/ survey-cum-rescue excavations/ further surveys after land resumption and prior to any construction works (see Figure 14.1 for the locations of rescue excavations/survey-cum-rescue excavations/further survey) 	 Rescue excavations to salvage archaeological data and cultural materials Survey-cum-rescue excavations to better locate and design the follow up rescue excavations Further surveys to obtain sufficient data for formulation of appropriate mitigation measures 	Future Private	After land resumption and prior to any construction works	resumption and prior to any construction works	 Guidelines for Cultural Heritage Impact Assessment TM-EIAO Annex 10 and Annex 19 Antiquities and Monuments Ordinance
S.12.5	CH2	 <u>Terrestrial Archaeology</u> Implement watching brief during construction phase (see Figure 14.1 for the locations of watching brief) 	To identify and record any archaeological material or features revealed during construction phase	Future Private	During construction phase	During construction phase	

EIA Ref.	EM&A Log Ref	Recommended Mitigation Measures	Objectives of the Recommended Measures & Main Concerns to address	Implementation Agent	Location / Timing	Implementation Stage	Requirements and / or standards to be achieved
EM&A P	EM&A Project						
S13.2	EM1	An Independent Environmental Checker needs to be employed as per the EM&A Manual.	Control EM&A Performance	Project Proponent	All constructi on sites		 EIAO Guidance Note No.4/2010 TM-EIAO
S13.2 – 13.4	EM2	 An Environmental Team needs to be employed as per the EM&A Manual. Prepare a systematic Environmental Management Plan to ensure effective implementation of the mitigation measures. An environmental impact monitoring needs to be implementing by the Environmental Team to ensure all the requirements given in the EM&A Manual are fully complied with. 	Perform environmental monitoring & auditing	Project Proponent	All constructi on sites		 EIAO Guidance Note No.4/2010 TM-EIAO

Docum ent Ref.	EM&A Log Ref	Recommended Mitigation Measures	Objectives of the Recommended Measures & Main Concerns to address	Implementation Agent	Location / Timing	Implementation Stage	Requirements and / or standards to be achieved
Works Ve	essel Travel	Routes (Extracted from Works Vessel Travel Route Plan subm	itted under Condition 2.13 of	f the EP)			
S3.2	WVTR1	All works vessels shall be equipped with Global Positional System (GPS) or equivalent automatic identification system (AIS) for real time tracking and monitoring of their travel routing, speed and anchorage points. The system shall be capable to record and analyse the travel routing, speed and anchorage points.	Control EM&A Performance	Contractor	All marine constructi on sites	Construction stage	 EIA Contractual requirements
S3.3.1	WVTR2	 Once approaching or leaving the entrance of the silt curtain, all vessels will travel at a speed no greater than 8 knots between the site and boundary of The Brothers Marine Park. The vessels can then navigate at normal speed (8-12 knots) after that distance unless other restrictions are imposed. If any dolphins are sighted within 250m of a vessel then the vessel will slow down to a speed no greater than 5 knots for at least 3 minutes after the last sighting. 	Protection of CWD	Contractor	All marine constructi on sites	Construction stage	 EIA Contractual requirements
\$3.3.2	WVTR3	All captains and the supervising staff should undergo training to learn about local dolphins and porpoises. They should be trained to be aware of the protocol for dolphin friendly" vessel operation (refer to the Code of Conduct for Dolphin Watching Activities from AFCD).	Protection of CWD	Contractor	All marine constructi on sites	Construction stage	 EIA Contractual requirements
\$3.3.2	WVTR4	Training on the requirements of the WVTRP would be provided for construction vessels' personnel to follow, which should include the details of the normal operational routings of the construction works vessels and reporting of deviations from the normal operational routings of the construction works vessels. The training course will be given to the licensed vessel captains by the trainers before commencement of work and refreshment course will be provided every quarter.	Protection of CWD	Contractor	All marine constructi on sites	Construction stage	 EIA Contractual requirements

Docum ent Ref.	EM&A Log Ref	Recommended Mitigation Measures	Objectives of the Recommended Measures & Main Concerns to address	Implementation Agent	Location / Timing	Implementation Stage	Requirements and / or standards to be achieved
Deploym	ent of Silt C	urtain(s) (Extracted from Silt Curtain Deployment Plan submit	tted under Condition 2.16 of t	the EP)			
S4	SCD1	Before the start of the installation work, Qualified Ecologists with dolphin monitoring experience shall scan the exclusion zone for at least 30 minutes. If dolphins are observed in the exclusion zone, the installation work shall be delayed until the dolphins left the area.	Protection of CWD	Contractor	All marine constructi on sites	Construction stage	 EIA Contractual requirements
S4	SCD2	If dolphins are observed within the exclusion zone during the installation work, the relevant part of the work shall cease until the dolphins left the area.	Protection of CWD	Contractor	All marine constructi on sites	Construction stage	 EIA Contractual requirements
S5	SCD3	On-board supervisors will be assigned to check the condition of the silt curtain before commencement of works every day. An inspection checklist will be kept on site for record purpose.	Silt Curtain Integrity	Contractor	All marine constructi on sites	Construction stage	 EIA Contractual requirements
S5	SCD4	For the tentative arrangement of silt curtain under adverse weather, the silt curtain will not be temporary removed during adverse weather. However, related works will be suspended immediately if silt curtain is found any damaged.	Silt Curtain Integrity	Contractor	All marine constructi on sites	Construction stage	 EIA Contractual requirements
S5	SCD5	Diver inspection shall be carried out if necessary to inspect the installation and decommission of silt curtain to ensure proper installation and functioning of the silt curtain according to the design drawings. Nearby marine works will resume after repairing of the damaged silt curtains.	Silt Curtain Integrity	Contractor	All marine constructi on sites	Construction stage	 EIA Contractual requirements
S5	SCD6	Refuse around the silt curtain will be collected at regular intervals on a daily basis so that water behind the silt curtains will be kept free from floating debris.	Waste Management	Contractor	All marine constructi on sites	Construction stage	 EIA Contractual requirements

EIA Ref.	EM&A Log Ref	Recommended Mitigation Measures	Objectives of the Recommended Measures & Main Concerns to address	Implementation Agent	Location / Timing	Implementation Stage	Requirements and / or standards to be achieved
Post-plan	ting Monito	oring and Maintenance (Details to be provided after the submiss	sion of Detailed Compensato	ry Woodland Plantin	eg Plan as re	equired under EP Co	ndition 2.22)

EIA Ref.EM&A Log RefRecommended Mitigation MeasuresObjectives of the Recommended Measures & Mai Concerns to address	Implementation		Implementation Stage	Requirements and / or standards to be achieved
--	----------------	--	-------------------------	---

Use of New Low Noise Road Surfacing Material(s) (Details to be provided after the submission of Plan for Review of Use of New Low Noise Road Surfacing Material(s) as required under EP Condition 2.23)

EIA Ref.	EM&A Log Ref	Recommended Mitigation Measures	Objectives of the Recommended Measures & Main Concerns to address	Implementation Agent	Location / Timing	Implementation Stage	Requirements and / or standards to be achieved
	-	be taken by the Contractor and Dump Truck Drivers in case dition 2.24 of the EP)	of Illegal Dumping and La	ndfilling of C&D M	aterials (Ex	tracted from Waste	Management Plan
\$5.4	WM1	Investigation report will be prepared by the Contractor and submit to ER within 2 working days.	Control EM&A Performance	Contractor	All constructi on sites	Construction stage	• EP • Contractual requirements
S5.4	WM2	The Contractor will discuss with ER for the follow up actions (e.g. warning letter, cease operation, etc.) if required.	Control EM&A Performance	Contractor	All constructi on sites	Construction stage	• EP • Contractual requirements

Annex C

Status of Submissions and Implementation Status of Mitigation Measures under EP

EP Conditio	Submission / Implementation Status n	Status
2.1	Set up of Community and Professional	Community and Professional Liaison
	Liaison Groups	Groups were set up.
2.1	Complaint Management Plan (for	The Plan was submitted to EPD on 14
	Contracts 1, 2, 3 and 7)	March 2022
2.5	Employment of Qualified Ecologist(s)	Qualified Ecologists have been
2.0	Employment of Quantieu Ecologis(6)	employed to carry out work relating to
2.0	Encolored at Competition of Team	ecological aspects.
2.6	Employment of Surveillance Team	Surveillance Team has been employed
0 1 1	Managament Organizations (for Contracto	to conduct regular site inspection.
2.11	Management Organizations (for Contracts	Updated Submission was submitted to
	1, 2, 3 and 7)	EPD on 23 December 2021 and accepte
0.10		by EPD on 12 January 2022
2.12	Construction Works Schedule and	Updated Plan was submitted on 4 Apr
0 10	Location Plans (for Contracts 1, 2, 3 and 7)	2022
2.13	Works Vessel Travel Route Plan (for Contract 1)	Accepted by EPD
2.14	Eco-shoreline Implementation Plan (for	The Plan was submitted to EPD on 15
	Contract 1)	September 2020 and accepted by EPD
		on 23 November 2020
2.15	Dolphin Watching Plan (for Contract 1)	Updated Plan was submitted on 21
		September 2018 and accepted by EPD
		on 12 October 2018
2.16	Silt Curtain Deployment Plan (for	Updated Plan was submitted to EPD of
	Contract 1)	15 September 2020 and accepted by
		EPD on 14 October 2020
2.17	Spill Response Plan (for Contract 1)	Accepted by EPD
2.18	Plan on Provision of Buffer Zones	To be prepared no later than 3 months
		before the commencement of
		construction works at Tung Chung
		Valley. Refer to the EM&A Reports of
		TCW.
2.19	River Park Plan	To be prepared no later than 3 months
		before the commencement of
		construction works at Tung Chung
		Valley. Refer to the EM&A Reports of
		TCW.
2.20	Habitat Enhancement and Translocation	To be prepared no later than 3 months
	Plan for Amphibian Species of	before the commencement of
	Conservation Importance	construction works at Tung Chung
	-	Valley. Refer to the EM&A Reports of TCW.
2.21	Detailed Preservation and/or	Accepted by EPD on 9 December 2021
	Translocation Plan for Plant Species of	
	Conservation Importance	
2.22	Detailed Compensatory Woodland	The Plan was submitted to EPD on 4
	Planting Plan	April 2022
2.23	Plan for Review of Use of New Low Noise	To be prepared no later than 3 months
	Road Surfacing Material(s)	before the commencement of
		roadworks
2.24	Waste Management Plan (for Contracts 1,	The Plan was submitted to EPD on 29

Annex C Status of Submissions and Implementation Status of Mitigation Measures under EP

EP	Submission / Implementation Status	Status
Condition		
2.25	(i) no dredging of marine sediment shall	Under implementation
	be carried out for the Project	
	(ii) all reclamation filling works shall be	Under implementation
	carried out within a leading seawall of	
	at least 200m; and	
	(iii) silt curtains surrounding the	Under implementation
	reclamation area shall be deployed in	
	accordance with the Silt Curtain	
	Deployment Plan	
2.26	Implement Silt Curtain Deployment Plan	Under implementation
	and Spill Response Plan	
2.27	Implement dolphin exclusion zone of	Under implementation
	250m around the reclamation site at Tung	
	Chung East during the installation of the	
	perimeter silt curtains and any re-	
	deployment of the perimeter silt curtains	
2.28	by Qualified Ecologist(s) Once the perimeter silt curtains are	Under implementation
2.20	installed or re-deployed, the Dolphin	Under implementation
	Watching Plan shall be implemented as	
	part of the EM&A programme	
2.29	(i) no underwater blasting and	Under implementation
2.2)	percussive piling shall be carried out for	ender implementation
	the Project; and	
	(ii) air compressors and other noisy	Under implementation
	equipment mounted on works vessels	
	shall be acoustically-decoupled	
2.30	Implement Works Vessel Travel Route	Under implementation
	Plan	
	Implement Eco-shoreline Implementation	Under implementation
	Plan	
	Implement Dolphin Watching Plan	Under implementation
2.31	Implement Plan on Provision of Buffer	Detailed Preservation and/or
	Zones, River Park Plan, Habitat	Translocation Plan for Plant Species of
	Enhancement and Translocation Plan for	Conservation Importance is under
	Amphibian Species of Conservation	implementation
	Importance, Detailed Preservation and/or	
	Translocation Plan for Plant Species of	
	Conservation Importance and Detailed	
0.00	Compensatory Woodland Planting Plan	To be two loss of a
2.32	Implement Plan for review of the use of	To be implemented
	new road surfacing material(s)	Under implementation
2.33	Implement Waste Management Plan Install noise barriers and low noise road	Under implementation To be implemented
2.00	surfacing at the extended Chung Mun	ro de implementeu
	Road and Road D3	
	All noise mitigation measures	
	implemented shall be properly	
	maintained during the operation of the	
	above roads	

EP	Submission / Implementation Status	Status
Condition		
2.34	Implement a deodouriser with an odour removal efficiency of at least 95% shall be installed, operated and maintained within each sewage pumping station. The exhaust of the deodouriser shall be oriented away from sensitive receivers; and all odourous facilities of each sewage pumping station shall be enclosed and negative pressure shall be maintained within the facilities.	To be implemented
2.35	Enclose all the pumps inside a building structure	To be implemented
2.36	(i) a 100% standby pumping capacity shall be installed and maintained	To be implemented
	(ii) a 50% spare pumping capacity shall be installed and maintained	To be implemented
	(iii) dual-feed power supply shall be installed and maintained; and	To be implemented
	(iv) an emergency facility with a 6-hour storage capacity of average dry weather flow shall be installed and maintained.	To be implemented

Annex D

Status of Statutory Environmental Requirements

Contract No.	Description	Location	Ref No.	Status
General	Environmental Permit	TCNTE Works Area	EP-519/2016	Granted on 9 Aug 2016
Contract No. NL/2017/03 (Contract 1)	Discharge License under Water Pollution Control Ordinance	Area WA1, near Ying Tung Road, Tung Chung	WT00031099-2018	Validity from 19 Jun 2018 to 30 Jun 2023
	Cranance	Area WA1, near Ying Tung Road, Tung Chung	WT00034715-2019	Validity from 21 Jan 2020 to 31 Jan 2025
	Billing Account for Disposal of Construction Waste	-	Application No. 7029877	Approved on 22 January 2018
	Registration as Chemical Waste Producer	Site Office for TCE	WPN-5213-950- B2528-01	Issued on 28 Feb 2018
	Toducci	TCE Site Area	WPN-5213-950- B2528-02	Issued on 20 Apr 2018
		Area WA3, near To Kau Wan, Tung Chung	WPN-5213-974- B2528-03	Issued on 9 April 2019
	Construction Noise Permit	Reclamation area	GW-RS0296-22	Validity from 24 Apr 2022 to 22 Sep 2022
		Breakwater Construction at Reclamation area	GW-RS0332-22 ⁽¹⁾	Validity from 12 May 2022 to 23 Jun 2022
			GW-RS0418-22	Validity from 30 May 2022 to 23 Jun 2022
		TCE Works Area near Lantau Toll Plaza	GW-RW0038-22	Validity from 15 Feb 2022 to 14 Jul 2022
	Licence for the conduct of a Specified Process (SP Licence)	TCNTE Works Area	L-3-264 (1)	Validity from 12 Aug 2020 to 11 Aug 2024
Contract No. NL/2020/02 (Contract 2)	Billing Account for Disposal of Construction Waste	-	Application No. 7040975	Approved on 29 Jul 2021

Annex D Status of Statutory Environmental Requirements

Contract No.	Description	Location	Ref No.	Status
	Registration as Chemical Waste Producer	Working site of Contract No. NL/2020/02	WPN-5213-950- C4323-04	Issued on 17 Aug 2021
Contract No. NL/2020/03 (Contract 3)	Billing Account for Disposal of Construction Waste	-	Application No. 7041004	Approved on 13 Jul 2021
	Registration as Chemical Waste Producer	Working site of Contract No. NL/2020/03	WPN-5213-950- B2500-07	Issued on 25 Aug 2021
	Construction Noise Permit	Percussive Piling at Construction Site of Contract No. NL/2020/03 (Portion 8, 8A, 12A, 12, 111A, 111B and 111C-1)	PP-RS0002-22	Validity from 21 May to 31 Aug 2022
		Percussive Piling at Construction Site of Contract No. NL/2020/03 (Portion 8, 8A, 12A, 12, 111A, 111B and 111C-1)	PP-RS0009-22	Validity from 28 Apr 2022 to 20 May 2022
		Construction Site of Contract No. NL/2020/03 (WA9, WA6, WA4, WA5, WA7, WA2, WA3 & Portion 8, 8A, 12, 12A, 111B, 104)	GW-RS0954-21	Validity from 28 Dec 2021 to 27 Jun 2022
	Discharge License under Water Pollution Control Ordinance	Construction Site of Contract No. NL/2020/03	WT00039577-2021	Validity from 1 Dec 2021 to 31 Dec 2026
Contract No. NL/2020/07 (Contract 7)	Billing Account for Disposal of Construction Waste	-	Application No. 7041997	Approved on 26 Oct 2021
	Registration as Chemical Waste Producer	Working site of Contract No. NL/2020/07	WPN-5213-961- B2500-08	Issued on 30 Nov 2021
	Construction Noise Permit	Working site of Contract No. NL/2020/07 (Pak Mong Subway)	GW-RS0307-22	Validity from11 May 2022 to 11 Nov 2022

Note

(1) GW-RS0332-22 was superseded by GW-RS0418-22 since 30 May 2022.

Annex E

Air Quality

Annex E1

Calibration Certificates for Air Quality

ALS Technichem (HK) Pty Ltd

ALS Laboratory Group

ANALYTICAL CHEMISTRY & TESTING SERVICES



SUB-CONTRACTING REPORT

CONTACT	: MR K.W. FAN	WORK ORDER HK2144588
CLIENT	ENVIROTECH SERVICES CO.	
ADDRESS	: RM113, 1/F, MY LOFT, 9 HOI WING ROAD, TUEN MUN, N.T. HONG KONG	SUB-BATCH:1DATE RECEIVED:2-NOV-2021DATE OF ISSUE:11-NOV-2021
PROJECT	:	NO. OF SAMPLES : 1 CLIENT ORDER :

General Comments

- Sample(s) was/ were submitted by client. Sample(s) arrived laboratory in ambient condition. The result(s) related only to the item(s) tested.
- Sample information (Project name, Sample ID, Sampling date/time, etc.) is provided by client.
- Calibration was subcontracted to and analysed by Action-United Environmental Services & Consulting.

Signatories

This document has been signed by those names that appear on this report and are the authorised signatories

Signatories	Position	
Ki hard Formy .		
Richard Fung	Managing Director	

This is the Final Report and supersedes any preliminary report with this batch number.

All pages of this report have been checked and approved for release.

ALS Technichem (HK) Pty Ltd Part of the ALS Laboratory Group

11/F. Chung Shun Knitting Centre 1 - 3 Wing Yip Street Kwai Chung N.T. Hong Kong Tel. +852 2610 1044 Fax. +852 2610 2021 www.alsglobal.com WORK ORDER : H

: HK2144588

SUB-BATCH:CLIENT:PROJECT:----



ALS Lab ID	Client's Sample ID	Sample Type	Sample Date	External Lab Report No.
HK2144588-001	S/N: 276019	Equipments	02-Nov-2021	S/N: 276019

Equipment Verification Report (TSP)

Equipment Calibrated:

Туре:	Laser Dust monitor
Manufacturer:	Sibata LD-3B
Serial No.	276019
Equipment Ref:	Nil
Job Order	HK2144588

Standard Equipment:

Standard Equipment:	Higher Volume Sampler (TSP)
Location & Location ID:	AUES office (calibration room)
Equipment Ref:	HVS 018
Last Calibration Date:	5 November 2021

Equipment Verification Results:

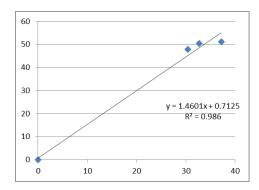
Verification Date:

5 November 2021

Hour	Time	Mean Temp °C	Mean Pressure (hPa)	Concentration in ug/m ³ (Standard Equipment)	Total Count (Calibrated Equipment)	Count/Minute (Total Count/min)
2hr01min	09:11 ~ 11:12	25.6	1012.5	51.2	4508	37.2
2hr01min	11:15 ~ 13:16	25.6	1012.5	47.8	3690	30.4
2hr02min	13:20 ~ 15:22	25.6	1012.5	50.4	3979	32.7

Linear Regression of Y or X

Slope (K-factor): Correlation Coefficient (R) Date of Issue <u>1.4601 (µg/m³)/CPM</u> 0.9930 8 November 2021



Remarks:

1. **Strong** Correlation (R>0.8)

2. Factor <u>1.4601 (µg/m³)/CPM</u> should be applied for TSP monitoring

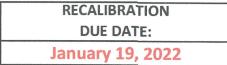
*If R<0.5, repair or re-verification is required for the equipment

Operator :	Fai So	Signature :	Ja	Date :	8 November 2021
QC Reviewer :	Ben Tam	Signature :	<u> </u>	Date :	8 November 2021

TSP SAMPLER CALIBRATION CALCULATION SPREADSHEET

Location : Gold King Industrial Building, Ky Location ID : Calibration Room	Date of Calibration: 5-Nov-21 Next Calibration Date: 5-Feb-22		
	COND	ITIONS	
Sea Level Pressure (hPa) 1 Temperature (°C)	1012.5 25.6		Corrected Pressure (mm Hg) 759.375 Temperature (K) 299
CALI	BRATI	ON ORIFICI	Æ
	SCH 25A an-21		Qstd Slope ->2.10574Qstd Intercept ->-0.00985Expiry Date->18-Jan-22
	CALIBI	RATION	
	I nart)	IC corrected	LINEAR REGRESSION
13 5 5 10.0 1.504 4 10 3.9 3.9 7.8 1.329 4 8 2.5 2.5 5.0 1.065 3	52 48 42 36 28	51.93 47.93 41.94 35.95 27.96	Slope = 24.2092 Intercept = 10.8881 Corr. coeff. = 0.9959
Calculations : Qstd = 1/m[Sqrt(H20(Pa/Pstd)(Tstd/Ta))-b] IC = I[Sqrt(Pa/Pstd)(Tstd/Ta)] Qstd = standard flow rate IC = corrected chart respones I = actual chart response m = calibrator Qstd slope b = calibrator Qstd intercept Ta = actual temperature during calibration (deg K) Pstd = actual pressure during calibration (mm Hg) For subsequent calculation of sampler flow: 1/m((I)[Sqrt(298/Tav)(Pav/760)]-b) m = sampler slope b = sampler intercept I = chart response Tav = daily average temperature	.00 500 40. 30. 20. 10. 0.	00	FLOW RATE CHART





n m e n t a l Dertificate of Calibration

			Calibration	Certificatio	on Informat	ion		
Cal. Date:	January 19, 2021 Rootsn		meter S/N:	438320	Ta:	Ta: 294		
Operator:	Jim Tisch					Pa: 755.1		mm Hg
Calibration	Model #:	TE-5025A	Calil	brator S/N:	1941			
		Vol. Init	Vol. Final	ΔVol.	ΔTime	ΔΡ	ΔН	
	Run	(m3)	(m3)	(m3)	(min)	(mm Hg)	(in H2O)	
	1	1	2	1	1.4830	3.2	2.00	
	2	3	4	1	1.0420	6.4	4.00	
	3	5	6	1	0.9290	8.0	5.00	
	4	7	8	1	0.8840	8.8	5.50	
	5	9	10	1	0.7340	12.9	8.00	
			[Data Tabula	tion			
	Vstd	Qstd	$\sqrt{\Delta H \left(\frac{Pa}{Pstd}\right)}$	<u>)(Tstd</u>)		Qa	$\sqrt{\Delta H (Ta/Pa)}$	
	(m3)	(x-axis)	(y-ax		Va	(x-axis)	(y-axis)	
	1.0029	0.6762	1.41		0.9958	0.6715	0.8824	
	0.9986	0.9583	2.0071		0.9915	0.9516	1.2479	
	0.9965	1.0726		2.2440		1.0650	1.3952	
	0.9954	1.1260 1.3487	2.35		0.9883	1.1180	1.4633	
	0.9699	1.3467 m=	2.833 2.105		0.9829	1.3391 m =	1.7648 1.31858	
	QSTD	b=	-0.00		QA	b=	-0.00612	
	QJID	r=	0.999		QA	r=	0.99992	
				Calculatio	าร			
	Vstd=	$\Delta Vol((Pa-\Delta P))$	/Pstd)(Tstd/Ta	a)	Va=			
	Qstd=	Vstd/∆Time			Qa=	Va/∆Time		
			For subsequ	ent flow ra	te calculatio	ns:		
	Qstd= $1/m\left(\left(\sqrt{\Delta H\left(\frac{Pa}{Pstd}\right)\left(\frac{Tstd}{Ta}\right)}\right)-b\right)$				Qa=			
		Conditions						
Tstd:				Į.		RECA	LIBRATION	
Pstd:	1	mm Hg			LIS FPA reco	mmends a	nnual recalibratio	n ner 1000
AH: calibrat		(ey ter reading (i	n H2O)				Regulations Part !	
		eter reading					, Reference Meth	-
		perature (°K)					ended Particulat	
	Contraction of the local data and the local data an	ressure (mm	Hg)				ere, 9.2.17, page	
b: intercept							, public	
m: slope								

<u>www.tisch-env.com</u> TOLL FREE: (877)263-7610 FAX: (513)467-9009 Annex E2

Monitoring Schedule for Air Quality

Tung Chung New Town Extension (East) Air Quality Monitoring Schedule (May 2022)

Sunday	Monday	Tuesday	Wednesday	Thursday	Friday	Saturday			
1-May	2-May	3-May	4-May	5-May	6-May	7-May			
					Air Quality Monitoring				
8-May	9-May	10-May	11-May	12-May	13-May	14-May			
				Air Quality Monitoring					
15-May	16-May	17-May	18-May	19-May	20-May	21-May			
			Air Quality Monitoring						
22-May	23-May	24-May	25-May	26-May	27-May	28-May			
		Air Quality Monitoring							
29-May	30-May	31-May							
	Air Quality Monitoring								

Annex E3

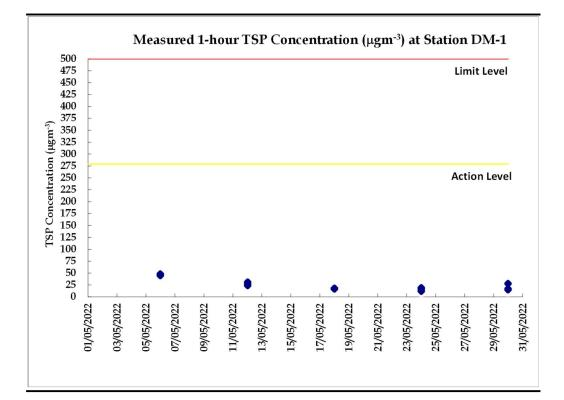
Monitoring Results for Air Quality

Date	Date Start Time Finish Time		Weather	1-hour TSP (μg/m³)	
2022-05-06	9:05	10:05	Sunny	45	
2022-05-06	10:05	11:05	Sunny	48	
2022-05-06	11:05	12:05	Sunny	48	
2022-05-12	14:00	15:00	Cloudy	24	
2022-05-12	15:00	16:00	Cloudy	31	
2022-05-12	16:00	17:00	Cloudy	27	
2022-05-18	9:00	10:00	Cloudy	17	
2022-05-18	10:00	11:00	Cloudy	18	
2022-05-18	11:00	12:00	Cloudy	17	
2022-05-24	9:15	10:15	Cloudy	12	
2022-05-24	10:15	11:15	Cloudy	16	
2022-05-24	11:15	12:15	Cloudy	19	
2022-05-30	9:01	10:01	Sunny	15	
2022-05-30	10:01	11:01	Sunny	17	
2022-05-30	11:01	12:01	Sunny	28	

Table E3Data for 1-hr TSP Monitoring at Station DM-1

Figure E3

Graphical Presentation for 1-hr TSP Monitoring at Station DM-1



Annex E4

Event and Action Plan for Air Quality

Encet		Actior	1	
Event	ET	IEC	ER	Contractor
Action level exceedance for one sample	 Identify source, investigate the causes of exceedance and propose remedial measures; Inform IEC and ER; Repeat measurement to confirm finding; Increase monitoring frequency to daily. 	 Check monitoring data submitted by ET; Check Contractor's working method. 	1. Notify Contractor.	 Rectify any unacceptable practice; Amend working methods if appropriate.
Action level exceedance for two or more consecutive samples	 Identify source; Inform IEC and ER; Advise the ER on the effectiveness of the proposed remedial measures; Repeat measurements to confirm findings; Increase monitoring frequency to daily; Discuss with IEC and Contractor on remedial actions required; If exceedance continues, arrange meeting with IEC and ER; If exceedance stops, cease additional monitoring. 	 Check monitoring data submitted by ET; Check Contractor's working method; Discuss with ET and Contractor on possible remedial measures; Advise the ET on the effectiveness of the proposed remedial measures; Supervise Implementation of remedial measures. 	failure in writing;2. Notify Contractor;3. Ensure remedial measures properly implemented.	 Submit proposals for remedial to ER within 3 working days of notification; Implement the agreed proposals; Amend proposal if appropriate.

Annex E4 Event and Action Plan for Air Quality

Francis	Action						
Event	ET	IEC	ER	Contractor			
Limit level exceedance for one sample	 Identify source, investigate the causes of exceedance and propose remedial measures; Inform ER, Contractor and EPD; Repeat measurement to confirm finding; Increase monitoring frequency to daily; Assess effectiveness of Contractor's remedial actions and keep IEC, EPD and ER informed of the results. 	 Check monitoring data submitted by ET; Check Contractor's working method; Discuss with ET and Contractor on possible remedial measures; Advise the ER on the effectiveness of the proposed remedial measures; Supervise implementation of remedial measures. 	 Confirm receipt of notification of failure in writing; Notify Contractor; Ensure remedial measures properly implemented. 	 Take immediate action to avoid further exceedance; Submit proposals for remedial actions to IEC within 3 working days of notification; Implement the agreed proposals; Amend proposal if appropriate. 			
Limit level exceedance for two or more consecutive samples	 Notify IEC, ER, Contractor and EPD; Identify source; Repeat measurement to confirm findings; Increase monitoring frequency to daily; Carry out analysis of Contractor's working procedures to determine possible mitigation to be implemented; Arrange meeting with IEC and ER to discuss the remedial actions to be taken; Assess effectiveness of Contractor's remedial actions and keep IEC, EPD and ER informed of the results; If exceedance stops, cease additional monitoring. 	 Discuss amongst ER, ET, and Contractor on the potential remedial actions; Review Contractor's remedial actions whenever necessary to assure their effectiveness and advise the ER accordingly; Supervise the implementation of remedial measures. 	 Confirm receipt of notification of failure in writing; Notify Contractor; In consultation with the IEC, agree with the Contractor on the remedial measures to be implemented; Ensure remedial measures properly implemented; If exceedance continues, consider what portion of the work is responsible and instruct the Contractor to stop that portion of work until the exceedance is abated. 	 Take immediate action to avoid further exceedance; Submit proposals for remedial actions to IEC within 3 working days of notification; Implement the agreed proposals; Resubmit proposals if problem still not under control; Stop the relevant portion of works as determined by the ER until the exceedance is abated. 			

Annex F

Noise

Annex F1

Calibration Certificates for Noise



-

TS.

輝創工程有限公司

Sun Creation Engineering Limited

Calibration & Testing Laboratory

Certificate of Calibration 校正證書

Certificate No. : C213253 證書編號

ITEM TESTED	/送檢項目] (Job No. / 序引編號: IC21-10	06) Date	of Receip	t/收件日期:21 May 202
Description / 儀著		Precision Acoustic Calibrator			
Manufacturer / 集		LARSON DAVIS			
Model No. / 型號		CAL200			
Serial No. / 編號		11333			N
Supplied By / 委	託者 :	Envirotech Services Co.			/
		Room 113, 1/F, My Loft, 9 Hoi New Territories, Hong Kong	Wing Road, Tuen N	1un,	
TEST CONDIT	IONS / 測詞	式條件			
Temperature / 溫	All and a second second	$(23 \pm 2)^{\circ}C$	Relative H	umidity /	相對濕度 : (50±25)
Line Voltage / 霍	壓:				
TEST SPECIFI	CATIONS	/ 測試規範	•	1.52.444	
Calibration check	5				
DATE OF TEST	[/測試日]	期 : 4 June 2021			
TEST RESULT	S / 測試結:	果			
	SEC.405.053/4930	icular unit-under-test only.			
		anufacturer's specification.			
The results are de	etailed in th	e subsequent page(s).			
Th	. 10	19	10. 1 1 .		1 9.2
The test equipme	nt used for nt of The F	calibration are traceable to National long Kong Special Administrative	Il Standards Via : Region Standard &	Calibrati	on Laboratory
		eysight Technologies	Region Standard &	Canorati	on Laboratory
					7
- Fluke Everett S					- 1
					1
- Fluke Everett S Tested By	:	Chenk			· · ·)
- Fluke Everett S	: _	Chenk K P Cheuk			· · ·)
- Fluke Everett S Tested By	: _	K P Cheuk Project Engineer			· · ·)
- Fluke Everett S Tested By 測試	: _		Doto of Issue		7 huns 2021
- Fluke Everett S Tested By 測試 Certified By	: _	Project Engineer	Date of Issue 答發口钳		7 June 2021
- Fluke Everett S Tested By 測試	: _	Project Engineer	Date of Issue 簽發日期		7 June 2021
- Fluke Everett S Tested By 測試 Certified By	: _	Project Engineer			7 June 2021

本證書所載校正用之測試器材均可溯源至國際標準。局部複印本證書需先獲本實驗所書面批准。



Sun Creation Engineering Limited Calibration & Testing Laboratory

Certificate of Calibration 校正證書

Certificate No. : C213253 證書編號

- 1. The unit-under-test (UUT) was allowed to stabilize in the laboratory for over 12 hours before the commencement of the test.
- 2. The results presented are the mean of 3 measurements at each calibration point.

3. Test equipment :

Equipment IDDescriptionCertificate No.CL130Universal CounterC203952CL281Multifunction Acoustic CalibratorAV210017TST150AMeasuring AmplifierC201309

- 4. Test procedure : MA100N.
- 5. Results :
- 5.1 Sound Level Accuracy

UUT	Measured Value	Mfr's Spec.	Uncertainty of Measured Value
Nominal Value	(dB) .	(dB)	(dB)
94 dB, 1 kHz	93.8	± 0.2	± 0.2
114 dB, 1 kHz	113.8		

5.2 Frequency Accuracy

UUT Nominal Value	Measured Value	Mfr's	Uncertainty of Measured Value
(kHz)	(kHz)	Spec.	(Hz)
1	1.000	1 kHz ± 1 %	± 1

Remark : The uncertainties are for a confidence probability of not less than 95 %.

Note :

Only the original copy or the laboratory's certified true copy is valid.

The values given in this Certificate only relate to the values measured at the time of the test and any uncertainties quoted will not include allowance for the equipment long term drift, variations with environment changes, vibration and shock during transportation, overloading, mis-handling, or the capability of any other laboratory to repeat the measurement. Sun Creation Engineering Limited shall not be liable for any loss or damage resulting from the use of the equipment.

The test equipment used for calibration is traceable to the National Standards as specified in this certificate. This certificate shall not be reproduced except in full, without the prior written approval of this laboratory.

本證書所載校正用之測試器材均可溯源至國際標準。局部複印本證書需先獲本實驗所書面批准。



Sun Creation Engineering Limited

Calibration & Testing Laboratory

Certificate of Calibration 校正證書

Certificate No.: C216702 證書編號

Description / 儀器名稱 Manufacturer / 製造商 Model No. / 型號	 〔目 (Job No. / 序引編號: IC21-2322) : Sound Level Meter : Rion : NL-52 	Date of Receipt / 收件日期: 9 November 2021
Serial No. / 編號	: 00710259	× .
Supplied By / 委託者	: Envirotech Services Co.	/
	Room 113, 1/F, My Loft, 9 Hoi Wing New Territories, Hong Kong	g Road, Tuen Mun,
TEST CONDITIONS /	測試條件	
Temperature / 溫度 :	$(23 \pm 2)^{\circ}C$	Relative Humidity / 相對濕度 : (50 ± 25)%
Line Voltage / 電壓 :		
		· · · · · ·
TEST SPECIFICATIO	NS / 測試規範	
Calibration		
•		
DATE OF TEST / 測試	日期 : 20 November 2021	
,		
 TEST RESULTS / 測詞	結果	
TEST RESULTS / 測記 The results apply to the p	結果 particular unit-under-test only.	tment)
TEST RESULTS / 測詞 The results apply to the p The results do not exceed	結果	tment)
TEST RESULTS / 測記 The results apply to the p The results do not exceed The results are detailed i	結果 particular unit-under-test only. I manufacturer's specification. (after adjust a the subsequent page(s).	S
TEST RESULTS / 測記 The results apply to the p The results do not exceed The results are detailed i The test equipment used	結果 particular unit-under-test only. l manufacturer's specification. (after adjust n the subsequent page(s). for calibration are traceable to National St	andards via :
TEST RESULTS / 測詞 The results apply to the p The results do not exceed The results are detailed i The test equipment used - The Government of Th - Agilent Technologies /	結果 particular unit-under-test only. I manufacturer's specification. (after adjust in the subsequent page(s). for calibration are traceable to National St e Hong Kong Special Administrative Regi Keysight Technologies	andards via :
TEST RESULTS / 測詞 The results apply to the p The results do not exceed The results are detailed i The test equipment used - The Government of Th	結果 particular unit-under-test only. I manufacturer's specification. (after adjust in the subsequent page(s). for calibration are traceable to National St e Hong Kong Special Administrative Regi Keysight Technologies	andards via :
TEST RESULTS / 測詞 The results apply to the p The results do not exceed The results are detailed i The test equipment used - The Government of Th - Agilent Technologies /	結果 particular unit-under-test only. I manufacturer's specification. (after adjust in the subsequent page(s). for calibration are traceable to National St e Hong Kong Special Administrative Regi Keysight Technologies	andards via :
TEST RESULTS / 測詞 The results apply to the p The results do not exceed The results are detailed i The test equipment used - The Government of Th - Agilent Technologies /	結果 particular unit-under-test only. I manufacturer's specification. (after adjust in the subsequent page(s). for calibration are traceable to National St e Hong Kong Special Administrative Regi Keysight Technologies	andards via :
TEST RESULTS / 測詞 The results apply to the p The results do not exceed The results are detailed i The test equipment used - The Government of Th - Agilent Technologies /	結果 particular unit-under-test only. I manufacturer's specification. (after adjust in the subsequent page(s). for calibration are traceable to National St e Hong Kong Special Administrative Regi Keysight Technologies	andards via :
TEST RESULTS / 測量 The results apply to the p The results do not exceed The results are detailed i The test equipment used - The Government of Th - Agilent Technologies / - Fluke Everett Service	結果 particular unit-under-test only. I manufacturer's specification. (after adjust in the subsequent page(s). for calibration are traceable to National St e Hong Kong Special Administrative Regi Keysight Technologies	andards via :
TEST RESULTS / 測量 The results apply to the p The results do not exceed The results are detailed i The test equipment used - The Government of Th - Agilent Technologies / - Fluke Everett Service of	結果 particular unit-under-test only. I manufacturer's specification. (after adjust in the subsequent page(s). for calibration are traceable to National St e Hong Kong Special Administrative Regi Keysight Technologies Center, USA	andards via :
TEST RESULTS / 測詞 The results apply to the p The results do not exceed The results are detailed i The test equipment used - The Government of Th - Agilent Technologies / - Fluke Everett Service of Tested By : 測試	結果 Particular unit-under-test only. I manufacturer's specification. (after adjust in the subsequent page(s). for calibration are traceable to National St e Hong Kong Special Administrative Regis Keysight Technologies Center, USA H T Wong Assistant Engineer	andards via : ion Standard & Calibration Laboratory
TEST RESULTS / 測詞 The results apply to the p The results do not exceed The results are detailed i The test equipment used - The Government of Th - Agilent Technologies / - Fluke Everett Service of Tested By : 測試	結果 particular unit-under-test only. I manufacturer's specification. (after adjust in the subsequent page(s). for calibration are traceable to National St e Hong Kong Special Administrative Regi Keysight Technologies Center, USA H T Wong Assistant Engineer	andards via : ion Standard & Calibration Laboratory Date of Issue : 22 November 2021
TEST RESULTS / 測詞 The results apply to the p The results do not exceed The results are detailed i The test equipment used - The Government of Th - Agilent Technologies / - Fluke Everett Service of Tested By : 測試	結果 Particular unit-under-test only. I manufacturer's specification. (after adjust in the subsequent page(s). for calibration are traceable to National St e Hong Kong Special Administrative Regi Keysight Technologies Center, USA H T Wong Assistant Engineer	andards via : ion Standard & Calibration Laboratory

Sun Creation Engineering Limited – Calibration & Testing Laboratory c/o 4/F, 1 Hing On Lane, Tuen Mun, New Territories, Hong Kong 輝創工程有限公司 - 校正及檢測實驗所 c/o 香港新界屯門與安里一號四機

Tel/電話: (852) 2927 2606 Fax/傳真: (852) 2744 8986 E-mail/電郵: callab@suncreation.com

Website/網址: www.suncreation.com



Sun Creation Engineering Limited

Calibration & Testing Laboratory

Certificate of Calibration 校正證書

Certificate No.: C216702 證書編號

- 1. The unit-under-test (UUT) was allowed to stabilize in the laboratory for over 12 hours, and switched on to warm up for over 10 minutes before the commencement of the test.
- 2. Self-calibration using the internal standard (After Adjustment) was performed before the test 6.1.1.2 to 6.3.2.
- 3. The results presented are the mean of 3 measurements at each calibration point.
- 4. Test equipment :

Equipment ID	Description	Certificate No.
CL280	40 MHz Arbitrary Waveform Generator	C210084
CL281	Multifunction Acoustic Calibrator	AV210017

- 5. Test procedure : MA101N.
- 6. Results :
- 6.1 Sound Pressure Level
 - 6.1.1 Reference Sound Pressure Level
 - 6.1.1.1 Before Adjustment

	UUT Setting			Applie	d Value	UUT	IEC 61672
Range (dB)	Function	Frequency Weighting	Time Weighting	Level (dB)	Freq. (kHz)	Reading (dB)	Class 1 Spec. (dB)
30 - 130	L _A	A	Fast	94.00	1	* 96.0	± 1.1

· 6.1.1.2 After Adjustment

	UUT	Setting		Applie	d Value	UUT	IEC 61672
Range (dB)	Function	Frequency Weighting	Time Weighting	Level (dB)	Freq. (kHz)	Reading (dB)	Class 1 Spec. (dB)
30 - 130	L _A	A	Fast	94.00	1	94.0	± 1.1

6.1.2 Linearity

UUT Setting			Applie	d Value	UUT	
Range (dB)	Function	Frequency Weighting	Time Weighting	Level (dB)	Freq. (kHz)	Reading (dB)
30 - 130	L_A	A	Fast	94.00 104.00	• 1	94.0 (Ref.) 104.1
				114.00		114.1

IEC 61672 Class 1 Spec. : \pm 0.6 dB per 10 dB step and \pm 1.1 dB for overall different.

本證書所載校正用之測試器材均可溯源至國際標準。局部複印本證書需先獲本實驗所書面批准。

The test equipment used for calibration is traceable to the National Standards as specified in this certificate. This certificate shall not be reproduced except in full, without the prior written approval of this laboratory.



Sun Creation Engineering Limited

Calibration & Testing Laboratory

Certificate of Calibration 校正證書

Certificate No.: C216702 證書編號

'6.2 Time Weighting

UUT Setting			Applied Value		UUT	IEC 61672	
Range	Function	Frequency	Time	Level	Freq.	Reading	Class 1 Spec.
(dB)		Weighting	Weighting	(dB)	(kHz)	(dB)	(dB)
30 - 130	L _A	A	Fast	94.00	1	94.0	Ref.
			Slow			94.0	± 0.3

6.3 Frequency Weighting

6.3.1 A-Weighting

- 1.

	UUT Setting			Applied Value		UUT	IEC 61672
Range (dB)	Function	Frequency Weighting	Time Weighting	Level (dB)	Freq.	Reading (dB)	Class 1 Spec. (dB)
30 - 130	L _A	A	Fast	94.00	63 Hz	67.7	-26.2 ± 1.5
					125 Hz	77.7	-16.1 ± 1.5
					250 Hz	85.3	-8.6 ± 1.4
					500 Hz	90.7	-3.2 ± 1.4
		~			1 kHz	94.0	Ref.
		1 .		and	2 kHz	95.2	$+1.2 \pm 1.6$
					4 kHz	95.0	$+1.0 \pm 1.6$
					8 kHz	92.9	-1.1 (+2.1 ; -3.1)
					16 kHz	86.0	-6.6 (+3.5 ; -17.0

6.3.2 C-Weighting

	UUT Setting			Applied Value		UUT	IEC 61672
Range (dB)	Function	Frequency Weighting	Time Weighting	Level (dB)	Freq.	Reading (dB)	Class 1 Spec.
30 - 130	L _C	C	Fast	94.00	63 Hz	93.1	-0.8 ± 1.5
					125 Hz	93.8	-0.2 ± 1.5
					250 Hz	94.0	0.0 ± 1.4
٩				100	500 Hz	94.0	0.0 ± 1.4
					1 kHz	94.0	🥂 Ref. 🕴
					2 kHz	93.8	-0.2 ± 1.6
	ne filozofie				4 kHz	93.2	-0.8 ± 1.6
					8 kHz	91.0	-3.0 (+2.1 ; -3.1)
		20			16 kHz	84.1	-8.5 (+3.5 ; -17.0)

The test equipment used for calibration is traceable to the National Standards as specified in this certificate. This certificate shall not be reproduced except in full, without the prior written approval of this laboratory.

本證書所載校正用之測試器材均可溯源至國際標準。局部複印本證書需先獲本實驗所書面批准。



Sun Creation Engineering Limited

Calibration & Testing Laboratory

Certificate of Calibration 校正證書

Certificate No. : C216702 證書編號

Remarks : - UUT Microphone Model No. : UC-59 & S/N : 13748

- Mfr's Spec. : IEC 61672 Class 1

- Uncertainties of Applied Value :

d Value :	94 dB : 63 Hz - 125 Hz	: ± 0.35 dB
	250 Hz - 500 Hz	$:\pm 0.30 \text{ dB}$
	1 kHz	: ± 0.20 dB
	2 kHz - 4 kHz	: ± 0.35 dB
	8 kHz	$:\pm 0.45 \text{ dB}$
	12.5 kHz	$:\pm 0.70 \text{ dB}$
	104 dB : 1 kHz	$\pm 0.10 \text{ dB}$ (Ref. 94 dB)
	114 dB : 1 kHz	$\pm 0.10 \text{ dB}$ (Ref. 94 dB)
		•

- The uncertainties are for a confidence probability of not less than 95 %.

Note :

Only the original copy or the laboratory's certified true copy is valid.

The values given in this Certificate only relate to the values measured at the time of the test and any uncertainties quoted will not include allowance for the equipment long term drift, variations with environment changes, vibration and shock during transportation, overloading, mis-handling, or the capability of any other laboratory to repeat the measurement. Sun Creation Engineering Limited shall not be liable for any loss or damage resulting from the use of the equipment.

The test equipment used for calibration is traceable to the National Standards as specified in this certificate. This certificate shall not be reproduced except in full, without the prior written approval of this laboratory.

Annex F2

Monitoring Schedule for Noise

Tung Chung New Town Extension (East) Noise Monitoring Schedule (May 2022)

			intering conocaut			
Sunday	Monday	Tuesday	Wednesday	Thursday	Friday	Saturday
1-May	2-May	3-May	4-May	5-May	6-May	7-May
					Noise Monitoring	
8-May	9-May	10-May	11-May	12-May	13-May	
			· · · · · · · · · · · · · · · · · · ·			· · · · · · · · · · · · · · · · · · ·
				Noise Monitoring		
15-May	16-May	17-May	18-May	19-May	20-May	21-May
ro may		i may			20 May	
			Noise Monitoring			
22-May	23-May	24-May	25-May	26-May	27-May	28-May
	20-1114	27-1110	20-1114	20-1114		20-1114
		Noise Monitoring				
		_				
29-May	30-May	31-May				
29-Way	<u> </u>	51-Way				
	Noise Monitoring					
	5					

Annex F3

Monitoring Results for Noise

Table F3.1Data for Noise Monitoring at Station NMS-CA-1A during Normal Working
Hours (0700-1900 hours)

Date & Time	L _{eq (5min)}	L ₁₀	L ₉₀	L _{eq (30min)}
2022-05-06 11:41	65.7	68.9	60.0	
2022-05-06 11:46	66.3	67.7	57.3	
2022-05-06 11:51	63.7	67.4	57.6	055
2022-05-06 11:56	65.9	69.2	58.6	65.5
2022-05-06 12:01	66.2	69.4	58.7	
2022-05-06 12:06	64.4	67.5	58.7	
2022-05-12 16:08	68.2	70.8	63.6	
2022-05-12 16:13	67.4	71.3	61.8	1
2022-05-12 16:18	67.3	70.9	61.1	07.0
2022-05-12 16:23	70.2	72.8	61.6	67.6
2022-05-12 16:28	64.3	67.6	59.5	
2022-05-12 16:33	66.2	69.6	61.0	
2022-05-18 16:49	68.0	68.6	62.4	
2022-05-18 16:54	64.1	66.4	60.9	-
2022-05-18 16:59	65.2	67.8	61.4	00.0
2022-05-18 17:04	63.1	65.3	60.3	66.8
2022-05-18 17:09	63.1	66.4	58.5	
2022-05-18 17:14	71.0	74.5	60.2	
2022-05-24 11:28	63.3	66.3	58.6	
2022-05-24 11:33	63.3	65.1	57.8	
2022-05-24 11:38	65.7	69.1	60.2	64.9
2022-05-24 11:43	63.1	66.6	58.0	04.9
2022-05-24 11:48	65.6	68.3	59.3	
2022-05-24 11:53	66.7	70.4	58.5	
2022-05-30 9:41	65.2	67.1	61.7	
2022-05-30 9:46	65.2	67.6	60.5	1
2022-05-30 9:51	65.9	68.5	62.1	1
2022-05-30 9:56	67.8	70.0	61.1	66.2
2022-05-30 10:01	66.4	70.2	60.6	1
2022-05-30 10:06	66.2	70.0	61.4	1

Figure F3.1 Graphical Presentation for Noise Monitoring at Station NMS-CA-1A

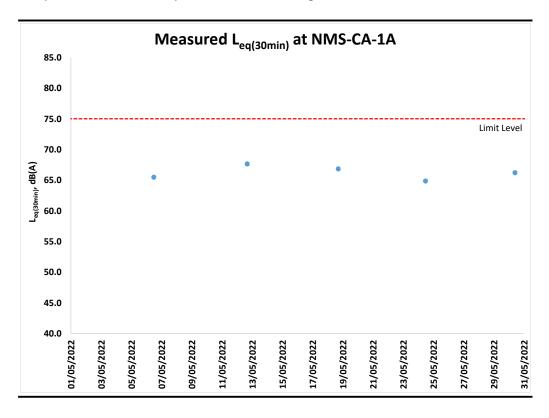
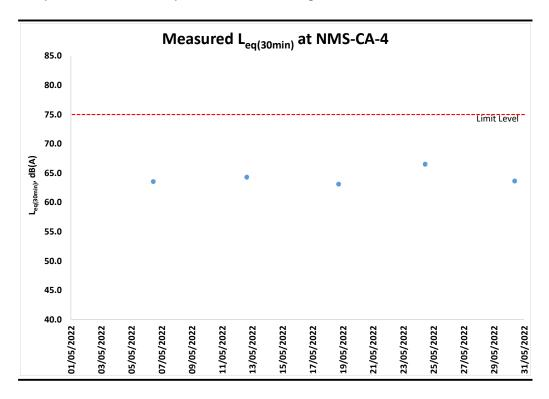


Table F3.2Data for Noise Monitoring at Station NMS-CA-4 during Normal Working
Hours (0700-1900 hours)

Date & Time	L _{eq (5min)}	L ₁₀	L ₉₀	L _{eq (30min)}		
2022-05-06 11:00	64.1	67.1	60.0			
2022-05-06 11:05	63.2	64.3	60.0			
2022-05-06 11:10	63.2	65.3	59.5	62.6		
2022-05-06 11:15	65.1	69.0	59.7	63.6		
2022-05-06 11:20	63.0	64.9	59.1	1		
2022-05-06 11:25	62.1	65.0	58.5			
2022-05-12 15:29	66.5	69.1	61.2			
2022-05-12 15:34	62.8	65.1	59.7	1		
2022-05-12 15:39	62.8	66.1	58.6	C4.2		
2022-05-12 15:44	64.3	67.9	60.2	64.3		
2022-05-12 15:49	63.7	66.4	59.3			
2022-05-12 15:54	64.5	67.1	61.6	1		
2022-05-18 17:24	65.2	69.5	57.9			
2022-05-18 17:29	61.8	65.6	57.2	1		
2022-05-18 17:34	60.9	62.6	56.7	CD 4		
2022-05-18 17:39	62.3	65.5	57.1	63.1		
2022-05-18 17:44	63.9	68.1	56.9	-		
2022-05-18 17:49	63.2	65.7	57.0			
2022-05-24 10:50	67.3	70.8	62.1			
2022-05-24 10:55	66.4	69.7	61.4	1		
2022-05-24 11:00	66.7	70.1	61.6	66.5		
2022-05-24 11:05	65.5	68.5	61.0	C.00		
2022-05-24 11:10	67.8	71.4	61.9	1		
2022-05-24 11:15	64.6	68.0	60.4	1		
2022-05-30 9:02	62.2	65.0	58.9			
2022-05-30 9:07	63.4	65.3	58.9	1		
2022-05-30 9:12	63.9	67.1	58.8			
2022-05-30 9:17	63.5	66.2	59.6	63.6		
2022-05-30 9:22	63.2	66.7	58.9	1		
2022-05-30 9:27	65.1	69.0	59.8	1		

Figure F3.2 Graphical Presentation for Noise Monitoring at Station NMS-CA-4



Annex F4

Event and Action Plan for Noise

Event	Action							
Event	ET	IEC	ER	Contractor				
Action Level Exceedance	 Notify IEC, ER and Contractor; Carry out investigation; 	1. Review the analysed results submitted by the ET;	1. Confirm receipt of notification of failure in writing;	1. Submit noise mitigation proposals to IEC and ER;				
	 Report the results of investigation to the IEC, ER and Contractor; Discuss with the Contractor and formulate remedial measures; Increase monitoring frequency to check mitigation effectiveness. 	 Review the proposed remedial measures by the Contractor and advise the ER accordingly; Supervise the implementation of remedial measures. 	 Notify Contractor; Require Contractor to propose remedial measures for the analysed noise problem; Ensure remedial measures are properly implemented 	2. Implement noise mitigation proposals.				
Limit Level Exceedance	 Identify source; Inform IEC, ER, EPD and Contractor; Repeat measurements to confirm findings; Increase monitoring frequency; Carry out analysis of Contractor's working procedures to determine possible mitigation to be implemented; Inform IEC, ER and EPD the causes and actions taken for the exceedances; Assess effectiveness of Contractor's remedial actions and keep IEC, EPD and ER informed of the results; If exceedance stops, cease additional monitoring. 	 Discuss amongst ER, ET, and Contractor on the potential remedial actions; Review Contractors remedial actions whenever necessary to assure their effectiveness and advise the ER accordingly; Supervise the implementation of remedial measures. 	 Confirm receipt of notification of failure in writing; Notify Contractor; Require Contractor to propose remedial measures for the analysed noise problem; Ensure remedial measures properly implemented; If exceedance continues, consider what portion of the work is responsible and instruct the Contractor to stop that portion of work until the exceedance is abated. 	 Take immediate action to avoid further exceedance; Submit proposals for remedial actions to IEC within 3 working days of notification; Implement the agreed proposals; Resubmit proposals if problem still not under control; Stop the relevant portion of works as determined by the ER until the exceedance is abated. 				

Annex F4 Event and Action Plan for Construction Noise

Annex G

Water Quality

Annex G1

Calibration Certificates for Water Quality



Unit 10, 14/F, Wah Wai Centre, 38-40 Au Pui Wan St., Fotan, Hong Kong Email: info@qualityprotest.com; Website: www.qualityprotest.com Tel: (852) 3956 8717; Fax: (852) 3956 3928

REPORT OF EQUIPMENT PERFORMANCE CHECK/ CALIBRATION

Test Report No. Date of Issue Page No.

: R-BB030068 : 21 March 2022 : 1 of 2

PART A - CUSTOMER INFORMATION

Enovative Environmental Service Ltd. Flat 2207, Yu Fun House Yu Chui Court, Shatin New Territories (HK) Hong Kong Attn :

PART B - SAMPLE INFORMATION

Name of Equipment :	YSI ProDSS (Multi-Parameters)		
Manufacturer :	YSI (a xylem brand)		
Serial Number :	S/N: 16H104233		
Date of Received :			
Date of Calibration :	18 March 2022		
Date of Next Calibration :	17 June 2022		

PART C - REFERENCE METHODS/ DOCUMENTS FOR THE CALIBRATION

<u>Test Parameter</u>	Reference Method
Turbidity	APHA 21e 2130B
Conductivity	APHA 21e 2510B
Dissolved oxygen	APHA 21e 4500 O
pH value	APHA 21e 4500 H+
Salinity	APHA 21e 2520B
Temperature	Section 6 of international Accreditation New Zealand Technical Guide no. 3 Second edition March
	2008: Working Thermometer Calibration Procedure

PART D - CALIBRATION RESULT

(1) Turbidity

EXPECTED READING (NTU)	DISPLAY READING (NTU)	TOLERANCE (%)	RESULT
0	0.05		Satisfactory
10	10.09	0.9	Satisfactory
20	19.68	-1.6	Satisfactory
100	104.79	4.79	Satisfactory
800	793.41	-0.82	Satisfactory

Tolerance of Turbidity should be less than \pm 10.0 (%)

(2) Conductivity

EXPECTED READING (MS/CM AT 25°C)	DISPLAY READING	TOLERANCE (%)	RESULT
146.9	149.71	1.91	Satisfactory
1412	1471	4.18	Satisfactory
12890	12690	-1.55	Satisfactory
58670	57736	-1.59	Satisfactory
111900	110653	-1.11	Satisfactory

Tolerance of Conductivity should be less than \pm 10.0 (%)

(3) Dissolved oxygen

--- CONTINUED ON NEXT PAGE ---

AUTHORIZED SIGNATORY:

LEE Chun-ning



Test Report No. : R-BB03006	
Date of Issue	: 21 March 2022
Page No.	: 2 of 2

EXPECTED READING (MG/L)	DISPLAY READING (MG/L)	TOLERANCE (MG/L)	RESULT
8.08	8.23	0.15	Satisfactory
4.8	4.92	0.12	Satisfactory
1.8	1.81	0.01	Satisfactory
0.08	0.33	0.25	Satisfactory

Tolerance of Dissolved oxygen should be less than ± 0.5 (mg/L)

(4) pH value

TARGET (PH UNIT)	DISPLAY READING (PH UNIT)	TOLERANCE	RESULT
4.00	4.09	0.09	Satisfactory
7.42	7.49	0.07	Satisfactory
10.01	9.87	-0.14	Satisfactory

Tolerance of pH value should be less than \pm 0.2 (pH unit)

(5) Salinity

EXPECTED READING (G/L)	DISPLAY READING (G/L)	TOLERANCE (%)	RESULT
10	9.9	-1.00	Satisfactory
20	19.83	-0.85	Satisfactory
30	30.33	1.10	Satisfactory

Tolerance of Salinity should be less than \pm 10.0 (%)

(6) Temperature

READING OF REF. THERMOMETER (°C)	DISPLAY READING (°C)	TOLERANCE (°C)	RESULT
10	10	0	Satisfactory
20	20	0	Satisfactory
48	48	0	Satisfactory

Tolerance of Temperature should be less than \pm 2.0 (°C)

Remark(s)

•The "Date of Next Calibration" is recommended according to best practice principals as practiced by QPT or quoted form relevant international standards. •The results relate only to the calibrated equipment as received

The performance of the equipment stated in this report is checked with independent reference material and results compared against a calibrated secondary source.

"Displayed Reading" denotes the figure shown on item under calibration/ checking regardless of equipment precision or significant figures.

•The "Tolerance Limit" mentioned is the acceptance criteria applicable for similar equipment used by Quality Pro Test-Consult Ltd. or quoted form relevant international standards.

--- END OF REPORT ----



Unit 10, 14/F, Wah Wai Centre, 38-40 Au Pui Wan St., Fotan, Hong Kong Email: info@qualityprotest.com; Website: www.qualityprotest.com Tel: (852) 3956 8717; Fax: (852) 3956 3928

REPORT OF EQUIPMENT PERFORMANCE CHECK/ CALIBRATION

Test Report No. Date of Issue Page No. : R-BB030069 : 21 March 2022 : 1 of 2

PART A - CUSTOMER INFORMATION

Enovative Environmental Service Ltd. Flat 2207, Yu Fun House Yu Chui Court, Shatin New Territories (HK) Hong Kong Attn :

PART B - SAMPLE INFORMATION

Name of Equipment :	YSI ProDSS (Multi-Parameters)
Manufacturer :	YSI (a xylem brand)
Serial Number :	S/N: 16H104234
Date of Received :	18 March 2022
Date of Calibration :	18 March 2022
Date of Next Calibration :	17 June 2022

PART C - REFERENCE METHODS/ DOCUMENTS FOR THE CALIBRATION

<u>Test Parameter</u>	Reference Method
Turbidity	APHA 21e 2130B
Conductivity	APHA 21e 2510B
Dissolved oxygen	APHA 21e 4500 O
pH value	APHA 21e 4500 H+
Salinity	APHA 21e 2520B
Temperature	Section 6 of international Accreditation New Zealand Technical Guide no. 3 Second edition March
	2008: Working Thermometer Calibration Procedure

PART D - CALIBRATION RESULT

(1) Turbidity

EXPECTED READING (NTU)	DISPLAY READING (NTU)	TOLERANCE (%)	RESULT
0	0.05		Satisfactory
10	10.20	2.0	Satisfactory
20	19.77	-1.2	Satisfactory
100	104.21	4.2	Satisfactory
800	792.60	-0.9	Satisfactory

Tolerance of Turbidity should be less than \pm 10.0 (%)

(2) Conductivity

EXPECTED READING (MS/CM AT 25°C)	DISPLAY READING	TOLERANCE (%)	RESULT
146.9	152.1	3.54	Satisfactory
1412	1472	4.25	Satisfactory
12890	12618	-2.11	Satisfactory
58670	57412	-2.14	Satisfactory
111900	110616	-1.15	Satisfactory

Tolerance of Conductivity should be less than \pm 10.0 (%)

(3) Dissolved oxygen

--- CONTINUED ON NEXT PAGE ---

AUTHORIZED SIGNATORY:

LEE Chun-ning



Test Report No.	: R-
Date of Issue	:21
Page No.	:2

: R-BB030069 : 21 March 2022 : 2 of 2

EXPECTED READING (MG/L)	DISPLAY READING (MG/L)	TOLERANCE (MG/L)	RESULT
8.08	8.25	0.17	Satisfactory
4.8	5.00	0.20	Satisfactory
1.8	1.74	-0.06	Satisfactory
0.08	0.5	0.42	Satisfactory

Tolerance of Dissolved oxygen should be less than \pm 0.5 (mg/L)

(4) pH value

TARGET (PH UNIT)	DISPLAY READING (PH UNIT)	TOLERANCE	RESULT
4.00	4.08	0.08	Satisfactory
7.42	7.47	0.05	Satisfactory
10.01	9.90	-0.11	Satisfactory

Tolerance of pH value should be less than \pm 0.2 (pH unit)

(5) Salinity

EXPECTED READING (G/L)	DISPLAY READING (G/L)	TOLERANCE (%)	RESULT
10	9.93	-0.70	Satisfactory
20	19.81	-0.95	Satisfactory
30	30.12	0.40	Satisfactory

Tolerance of Salinity should be less than \pm 10.0 (%)

(6) Temperature

READING OF REF. THERMOMETER (°C)	DISPLAY READING (°C)	TOLERANCE (°C)	RESULT
10	10	0	Satisfactory
20	20	0	Satisfactory
48	48	0	Satisfactory

Tolerance of Temperature should be less than \pm 2.0 (°C)

Remark(s)

•The "Date of Next Calibration" is recommended according to best practice principals as practiced by QPT or quoted form relevant international standards. •The results relate only to the calibrated equipment as received

The performance of the equipment stated in this report is checked with independent reference material and results compared against a calibrated secondary source.

"Displayed Reading" denotes the figure shown on item under calibration/ checking regardless of equipment precision or significant figures.

•The "Tolerance Limit" mentioned is the acceptance criteria applicable for similar equipment used by Quality Pro Test-Consult Ltd. or quoted form relevant international standards.

---- END OF REPORT ----



Unit 10, 14/F, Wah Wai Centre, 38-40 Au Pui Wan St., Fotan, Hong Kong Email: info@qualityprotest.com; Website: www.qualityprotest.com Tel: (852) 3956 8717; Fax: (852) 3956 3928

REPORT OF EQUIPMENT PERFORMANCE CHECK/ CALIBRATION

Test Report No. Date of Issue Page No. : R-BB040015 : 08 April 2022 : 1 of 2

PART A - CUSTOMER INFORMATION

Enovative Environmental Service Ltd. Flat 2207, Yu Fun House Yu Chui Court, Shatin New Territories (HK) Hong Kong Attn :

PART B - SAMPLE INFORMATION

Name of Equipment :	YSI ProDSS (Multi-Parameters)
Manufacturer :	YSI (a xylem brand)
Serial Number :	S/N: 17E100747
Date of Received :	08 April 2022
Date of Calibration :	08 April 2022
Date of Next Calibration :	07 July 2022

PART C - REFERENCE METHODS/ DOCUMENTS FOR THE CALIBRATION

<u>Test Parameter</u>	Reference Method
Turbidity	APHA 21e 2130B
Dissolved oxygen	APHA 21e 4500 O
pH value	APHA 21e 4500 H+
Salinity	APHA 21e 2520B
Temperature	Section 6 of international Accreditation New Zealand Technical Guide no. 3 Second edition March
	2008: Working Thermometer Calibration Procedure
Conductivity	APHA 21e 2510B

PART D - CALIBRATION RESULT

(1) Turbidity

EXPECTED READING (NTU)	DISPLAY READING (NTU)	TOLERANCE (%)	RESULT
0	0.05		Satisfactory
10	9.94	-0.6	Satisfactory
20	19.9	-0.5	Satisfactory
100	97.96	-2.0	Satisfactory
800	797.37	-0.3	Satisfactory

Tolerance of Turbidity should be less than \pm 10.0 (%)

(2) Dissolved oxygen

EXPECTED READING (MG/L)	DISPLAY READING (MG/L)	TOLERANCE (MG/L)	RESULT
8.23	8.39	0.16	Satisfactory
5.61	5.79	0.18	Satisfactory
4.20	4.36	0.16	Satisfactory
0.15	0.40	0.25	Satisfactory

Tolerance of Dissolved oxygen should be less than $\pm\,0.5$ (mg/L)

(3) pH value

TARGET (PH UNIT)	DISPLAY READING (PH UNIT)	TOLERANCE	RESULT
	ON NEXT DAGE		

-- CONTINUED ON NEXT PAGE ---

AUTHORIZED SIGNATORY:

LEE Chun-ning



Page No.	: 2 of 2
Date of Issue	: 08 April 2022
Test Report No.	:R-BB040015

TARGET (PH UNIT)	DISPLAY READING (PH UNIT)	TOLERANCE	RESULT
4.00	4.06	0.06	Satisfactory
7.42	7.47	0.05	Satisfactory
10.01	10.18	0.17	Satisfactory

Tolerance of pH value should be less than \pm 0.2 (pH unit)

(4) Salinity

EXPECTED READING (G/L)	DISPLAY READING (G/L)	TOLERANCE (%)	RESULT
10	10.24	2.40	Satisfactory
20	20.37	1.85	Satisfactory
30	30.18	0.60	Satisfactory

Tolerance of Salinity should be less than ± 10.0 (%)

(5) Temperature

READING OF REF. THERMOMETER (°C)	DISPLAY READING (°C)	TOLERANCE (°C)	RESULT
10	10.0	0.0	Satisfactory
20	19.9	-0.1	Satisfactory
48	48.0	0.0	Satisfactory

Tolerance of Temperature should be less than \pm 2.0 (°C)

(6) Conductivity

EXPECTED READING (MS/CM AT 25°C)	DISPLAY READING	TOLERANCE (%)	RESULT
146.9	151.3	3.00	Satisfactory
1412	1380	-2.27	Satisfactory
12890	12258	-4.90	Satisfactory
58670	58105	-0.96	Satisfactory
111900	112267	0.33	Satisfactory

Tolerance of Conductivity should be less than \pm 10.0 (%)

Remark(s)

•The "Date of Next Calibration" is recommended according to best practice principals as practiced by QPT or quoted form relevant international standards. •The results relate only to the calibrated equipment as received

•The performance of the equipment stated in this report is checked with independent reference material and results compared against a calibrated secondary source.

"Displayed Reading" denotes the figure shown on item under calibration/ checking regardless of equipment precision or significant figures.

•The "Tolerance Limit" mentioned is the acceptance criteria applicable for similar equipment used by Quality Pro Test-Consult Ltd. or quoted form relevant international standards.

--- END OF REPORT ---



Unit 10, 14/F, Wah Wai Centre, 38-40 Au Pui Wan St., Fotan, Hong Kong Email: info@qualityprotest.com; Website: www.qualityprotest.com Tel: (852) 3956 8717; Fax: (852) 3956 3928

REPORT OF EQUIPMENT PERFORMANCE CHECK/ CALIBRATION

Test Report No. Date of Issue Page No. : R-BB040014 : 08 April 2022 : 1 of 2

PART A - CUSTOMER INFORMATION

Enovative Environmental Service Ltd. Flat 2207, Yu Fun House Yu Chui Court, Shatin New Territories (HK) Hong Kong Attn :

PART B - SAMPLE INFORMATION

Name of Equipment :	YSI ProDSS (Multi-Parameters)
Manufacturer :	YSI (a xylem brand)
Serial Number :	S/N: 21G105356
Date of Received :	08 April 2022
Date of Calibration :	08 April 2022
Date of Next Calibration :	07 July 2022

PART C - REFERENCE METHODS/ DOCUMENTS FOR THE CALIBRATION

<u>Test Parameter</u>	Reference Method
Turbidity	APHA 21e 2130B
Dissolved oxygen	APHA 21e 4500 O
pH value	APHA 21e 4500 H+
Salinity	APHA 21e 2520B
Temperature	Section 6 of international Accreditation New Zealand Technical Guide no. 3 Second edition March
	2008: Working Thermometer Calibration Procedure
Conductivity	APHA 21e 2510B

PART D - CALIBRATION RESULT

(1) Turbidity

EXPECTED READING (NTU)	DISPLAY READING (NTU)	TOLERANCE (%)	RESULT
0	0.06	, P	Satisfactory
10	9.95	-0.5	Satisfactory
20	19.88	-0.6	Satisfactory
100	98.27	-1.7	Satisfactory
800	796.82	-0.4	Satisfactory

Tolerance of Turbidity should be less than \pm 10.0 (%)

(2) Dissolved oxygen

EXPECTED READING (MG/L)	DISPLAY READING (MG/L)	TOLERANCE (MG/L)	RESULT
8.23	8.40	0.17	Satisfactory
5.61	5.74	0.13	Satisfactory
4.20	4.42	0.22	Satisfactory
0.15	0.33	0.18	Satisfactory

Tolerance of Dissolved oxygen should be less than $\pm\,0.5$ (mg/L)

(3) pH value

TARGET (PH UNIT)	DISPLAY READING (PH UNIT)	TOLERANCE	RESULT
CONTINUED	ON NEXT PAGE		

AUTHORIZED SIGNATORY:

LEE Chun-ning



Test Report No.	:R-BB040014	
Date of Issue	: 08 April 2022	
Page No.	:2 of 2	

TARGET (PH UNIT)	DISPLAY READING (PH UNIT)	TOLERANCE	RESULT
4.00	4.03	0.03	Satisfactory
7.42	7.45	0.03	Satisfactory
10.01	10.11	0.10	Satisfactory

Tolerance of pH value should be less than \pm 0.2 (pH unit)

(4) Salinity

EXPECTED READING (G/L)	DISPLAY READING (G/L)	TOLERANCE (%)	RESULT
10	10.08	0.80	Satisfactory
20	20.24	1.20	Satisfactory
30	30.16	0.53	Satisfactory

Tolerance of Salinity should be less than \pm 10.0 (%)

(5) Temperature

READING OF REF. THERMOMETER (°C)	DISPLAY READING (°C)	TOLERANCE (°C)	RESULT
10	10.0	0.0	Satisfactory
20	19.9	-0.1	Satisfactory
48	48.0	0.0	Satisfactory

Tolerance of Temperature should be less than \pm 2.0 (°C)

(6) Conductivity

EXPECTED READING (MS/CM AT 25°C)	DISPLAY READING	TOLERANCE (%)	RESULT
146.9	150.9	2.72	Satisfactory
1412	1374	-2.69	Satisfactory
12890	12254	-4.93	Satisfactory
58670	58236	-0.74	Satisfactory
111900	112346	0.40	Satisfactory

Tolerance of Conductivity should be less than \pm 10.0 (%)

Remark(s)

•The "Date of Next Calibration" is recommended according to best practice principals as practiced by QPT or quoted form relevant international standards. •The results relate only to the calibrated equipment as received

•The performance of the equipment stated in this report is checked with independent reference material and results compared against a calibrated secondary source.

"Displayed Reading" denotes the figure shown on item under calibration/ checking regardless of equipment precision or significant figures.

The "Tolerance Limit" mentioned is the acceptance criteria applicable for similar equipment used by Quality Pro Test-Consult Ltd. or quoted form relevant international standards.

--- END OF REPORT ---

Annex G2

Monitoring Schedule for Water Quality

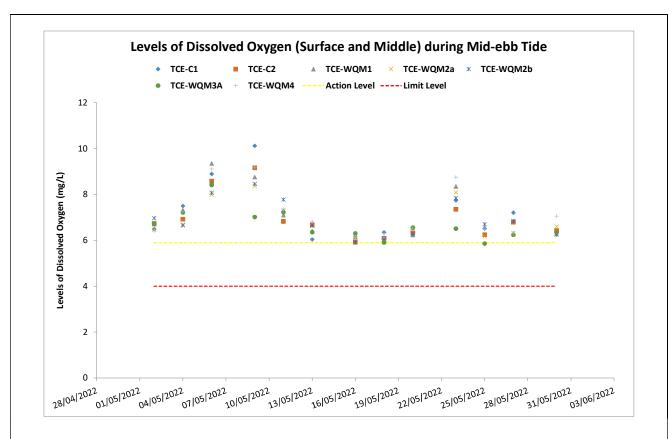
Tung Chung New Town Extension (East) Impact Marine Water Quality Monitoring (WQM) Schedule (May 2022)

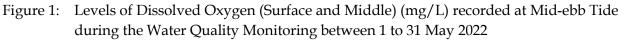
		inpact Marine Water				
Sunday	Monday					Saturday
1-May	/ 2-Ma	y 3-May	4-May	5-May	6-May	7-May
	ebb tide 12:15 - 15:45 flood tide 5:35 - 9:05		ebb tide 13:20 - 16:50 flood tide 6:20 - 9:50		ebb tide 14:35 - 18:05 flood tide 6:57 - 10:27	
8-May	/ 9-Ma	y 10-May	11-May	12-May	13-May	14-May
	ebb tide 17:22 - 20:20 flood tide 6:21 - 9:51		ebb tide 8:20 - 11:50 flood tide 13:25 - 16:55		ebb tide 9:29 - 12:59 flood tide 15:28 - 18:58	
15-May	/ 16-Ma	y 17-May	18-May	19-May	20-May	21-May
	ebb tide 11:17 - 14:47 flood tide 4:43 - 8:13		ebb tide 12:46 - 16:16 flood tide 5:51 - 9:21		ebb tide 14:28 - 17:58 flood tide 7:11 - 10:41	
22-May	/ 23-Ma	y 24-May	25-May	26-May	27-May	28-May
	ebb tide 6:40 - 9:45 flood tide 10:59 - 14:29		ebb tide 8:28 - 11:58 flood tide 13:47 - 17:17		ebb tide 9:43 - 13:13 flood tide 15:47 - 19:17	
29-May	/ 30-Ma	y 31-May				
	ebb tide 11:21 - 14:51 flood tide 4:28 - 7:58					

Remark:

Pickup time and place of 1st tide: 15 min before tidal window at Sham Tseng pier Pickup time and place of 2nd tide: 15 min before tidal window at Tung Chung pier Annex G3

Monitoring Results for Water Quality





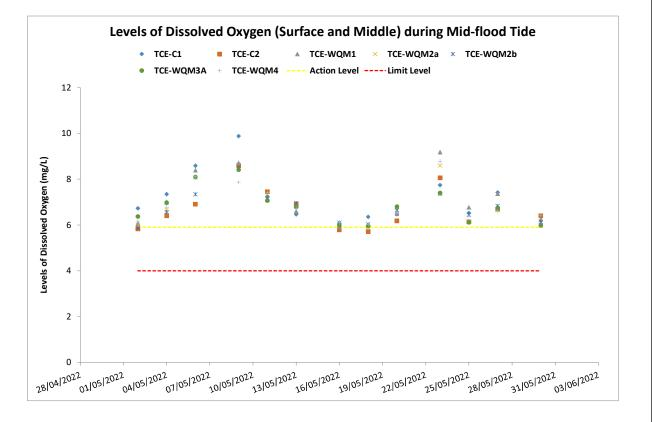


Figure 2: Levels of Dissolved Oxygen (Surface and Middle) (mg/L) recorded at Mid-flood Tide during the Water Quality Monitoring between 1 to 31 May 2022

Source:	P:\Projects\0445700 CEDD ET for Tung Chung.JT\02_Deliverable\10 Monthly EM&A Report\	Environmental Resources	2
Date:	May 2022	Management	ERM

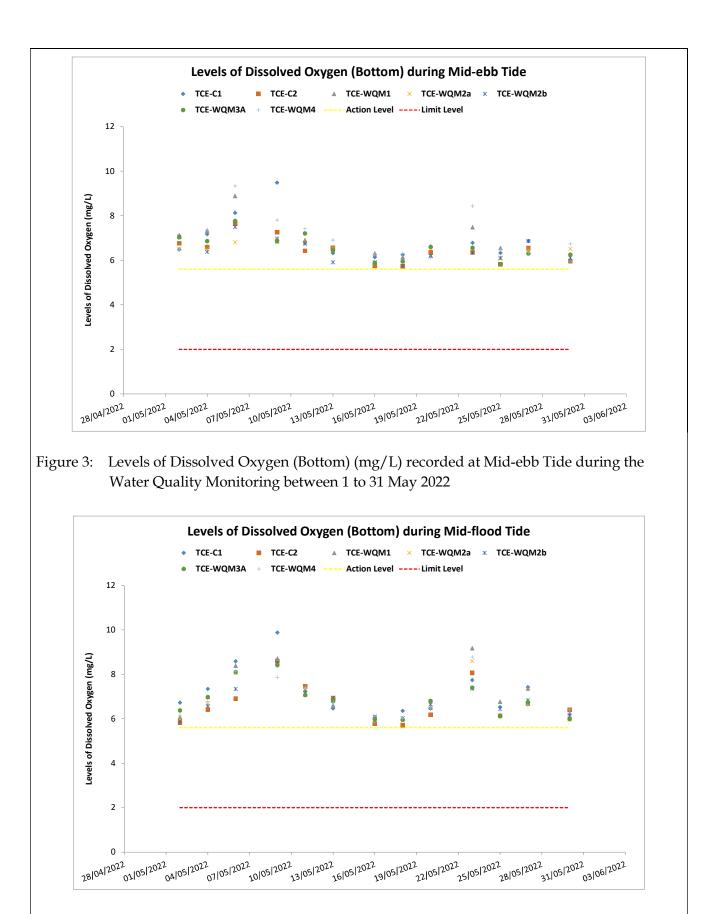


Figure 4: Levels of Dissolved Oxygen (Bottom) (mg/L) recorded at Mid-flood Tide during the Water Quality Monitoring between 1 to 31 May 2022

Source	P:\Projects\0445700 CEDD ET for Tung Chung.JT\02_Deliverable\10 Monthly EM&A Report\	Environmental Resources	9
Date:	May 2022	Management	ERM

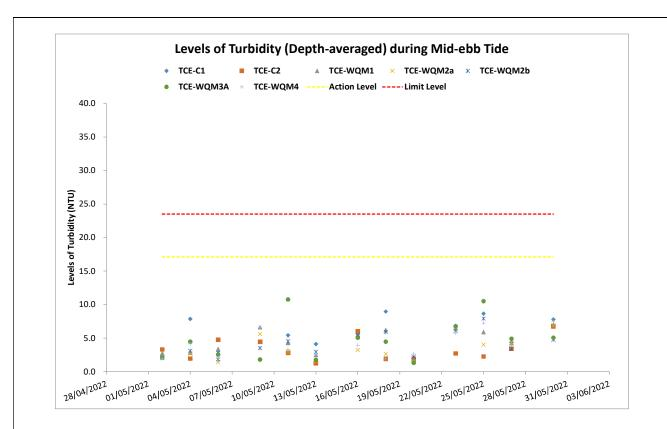
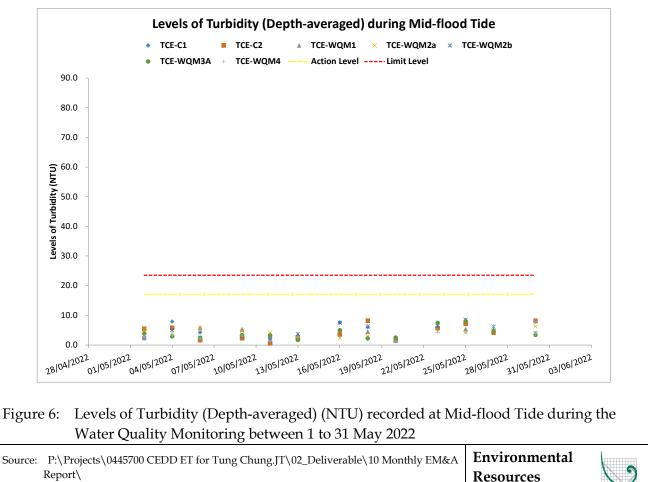


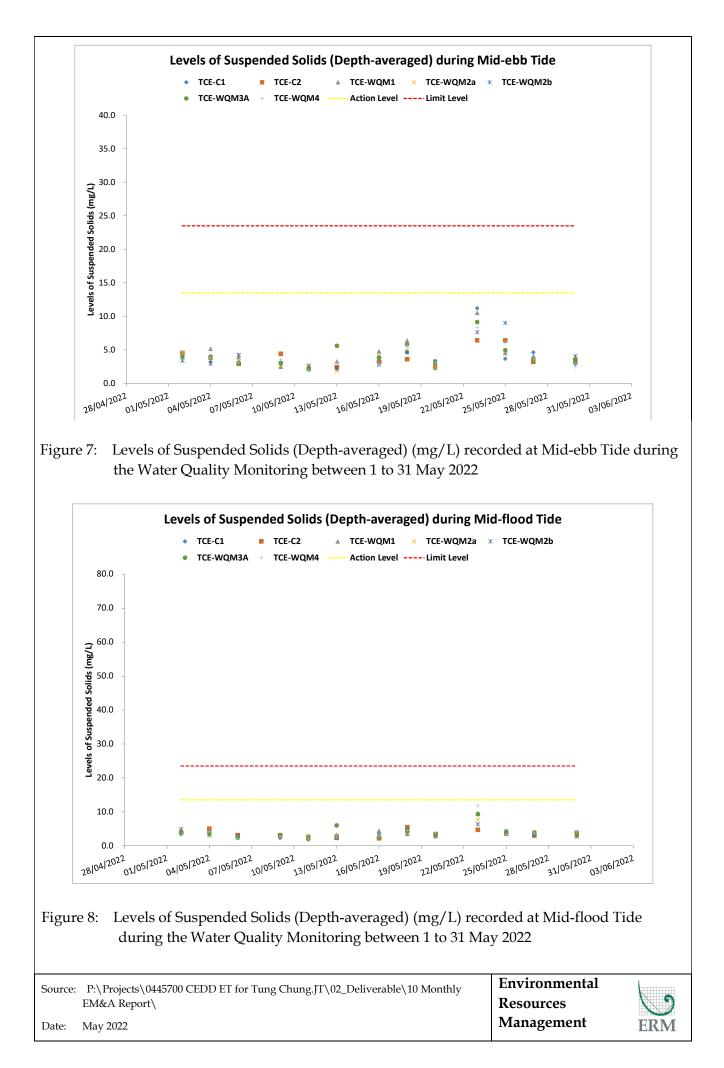
Figure 5: Levels of Turbidity (Depth-averaged) (NTU) recorded at Mid-ebb Tide during the Water Quality Monitoring between 1 to 31 May 2022



Date: May 2022

Management

ERN



			Marathan			Watan Danth		Compline doubt		Water		Salinity	Dissolved	DO Saturation	Turbidity	Suspended Solids		Depth-averaged	1
Date	Tide	Station	Weather Condition	Sea Condition	Sampling Time	Water Depth (m)	Water Level	Sampling depth (m)	Replicate	Temperature (°C)	рН	(ppt)	Oxygen (DO) (mg/L)	(%)	(NTU)	(SS) (mg/L)	DO (mg/L)	Turbidity (NTU)	SS (mg/L)
2022-05-02	Mid-Ebb	TCE-C1	Rainy	Moderate	12:16	7.8	Surface	1.0	1	24.1	7.8	24.6	6.5	90.3	1.1	5.1			
							Middle	3.9	2	24.1 24.1	7.8 7.8	24.7 24.7	6.5	90.4 90.5	1.1 2.5	4.8 4.6	6.5		
							wittene		2	24.1	7.8	24.7	6.5	90.6	2.6	4.2		2.4	4.4
							Bottom	6.8	1	24.0	7.8	24.7	6.5	90.4	3.5	3.9	6.5	1	
		TCE-C2	Rainy	Moderate	14:47	12.2	Surface	1.0	2	24.0	7.8 7.9	24.3 27.5	6.4	90.2 95.6	3.5	3.5 5.0			
		101-02	Ranty	woderate	14.47	12.2	Juliace	1.0	2	24.0	7.9	27.5	6.7	95.7	2.4	4.8	6.7		
							Middle	6.1	1	24.0	7.9	30.3	6.7	96.5	3.4	4.6	6.7	3.3	4.6
							Bottom	11.2	2	23.9 23.9	7.9 7.9	30.4 30.7	6.7	96.7 97.0	3.3 4.1	4.5 4.2			
							Dottom	11.2	2	23.9	7.9	30.6	6.8	97.0	4.1	4.2	6.8		
		TCE-WQM1	Rainy	Moderate	13:10	8.4	Surface	1.0	1	24.1	7.8	25.0	6.5	91.1	1.7	4.0			
							1611	10	2	24.1	7.8	25.0	6.6	91.7	1.6	3.8	6.7		
							Middle	4.2	1	24.1 24.1	7.8 7.8	25.0 25.0	6.8	95.6 96.4	2.9 2.8	4.2 4.5		2.7	4.3
							Bottom	7.4	1	24.1	7.8	24.9	7.1	98.5	3.8	4.7	7.1	1	
									2	24.1	7.8	24.9	7.2	100.4	3.7	4.5	7.1		
		TCE-WQM2a	Rainy	Moderate	13:59	7.0	Surface	1.0	2	23.9 23.9	7.8	24.3	6.4	89.1 89.1	1.0	5.0			
							Middle	3.5	1	23.9	7.8	24.3	6.5	89.8	2.1	4.5	6.5		
									2	23.8	7.8	24.4	6.5	90.0	2.2	4.7		2.2	4.6
							Bottom	6.0	1	23.8	7.8	24.4	6.5	90.1	3.5	4.2	6.5	7	
		TCE-WQM2b	Rainy	Moderate	14:13	10.2	Surface	1.0	2	23.8 23.7	7.8 7.9	24.3 27.9	6.5	90.1 97.9	3.5 1.6	4.1 4.0			
		TCL-WQM20	Ranty	woderate	14.15	10.2	Jurrace	1.0	2	23.7	7.9	28.0	6.9	98.1	1.8	3.7	7.0		
							Middle	5.1	1	23.8	7.9	28.1	7.0	98.9	2.0	3.6	7.0	2.0	3.4
							Bottom	9.2	2	23.8	7.9 7.9	28.2 28.3	7.0	99.1 99.7	2.1 2.3	3.2 2.8			
							Bottom	9.2	2	23.8	7.9	28.3	7.0	99.7	2.3	3.0	7.1		
		TCE-WQM3A	Rainy	Moderate	13:46	3.6	Surface	1.0	1	23.8	7.8	24.3	6.6	91.3	1.4	3.9	6.7		
									2	23.8	7.8	24.4	6.9	95.0	1.5	3.6	6.7	2.1	4.0
							Bottom	2.6	2	23.8 23.8	7.8 7.8	24.5 24.5	7.0 7.1	96.7 97.9	2.7 2.8	4.1 4.3	7.0		
		TCE-WQM4	Rainy	Moderate	13:30	4.0	Surface	1.0	1	25.8	7.8	24.5	6.4	89.5	1.2	4.5			
			. ,						2	24.1	7.8	25.0	6.4	89.7	1.3	4.8	6.4	1.9	4.7
							Bottom	3.0	1	24.1	7.8	25.0	6.5	90.1	2.6	4.6	6.5	1.5	4.7
2022-05-02	Mid-Flood	TCE-C1	Rainy	Moderate	9:02	7.8	Surface	1.0	2	24.1 24.0	7.8 7.8	25.0 24.7	6.5	90.5 91.1	2.7	4.5 3.0			
2022-00-02	Mid-1100d	icici	Ranty	woderate	5.02	7.0			2	24.0	7.8	24.7	6.6	91.6	1.8	3.0	6.7		
							Middle	3.9	1	24.0	7.8	24.7	6.9	95.5	2.1	3.3	6.7	2.3	3.4
								(0)	2	24.0	7.8	24.7	6.9	96.5	2.1	3.5			
							Bottom	6.8	2	24.0	7.8 7.8	24.7 24.8	7.1 7.2	99.0 100.8	2.9 2.8	3.6	7.2		
		TCE-C2	Rainy	Moderate	7:03	11.2	Surface	1.0	1	24.2	7.9	27.0	5.8	83.7	4.8	3.3			
									2	24.2	7.9	27.0	5.8	83.7	4.7	3.0	5.8		
							Middle	5.6	2	24.0 24.0	7.9 7.9	30.0 30.1	5.8 5.8	84.4 84.8	5.5 5.5	3.5 3.8		5.4	3.8
							Bottom	10.2	1	23.9	7.9	30.3	6.0	87.0	6.0	4.4		-	
									2	23.9	7.9	30.3	6.0	87.5	6.1	4.7	6.0		
		TCE-WQM1	Rainy	Moderate	8:22	8.4	Surface	1.0	1	24.3	7.8	25.1	6.1	86.0	1.4	3.5			
							Middle	4.2	2	24.3 24.2	7.8 7.8	25.3 26.3	6.1	85.9 85.8	1.5 2.0	3.1 3.8	6.1		
							Middle		2	24.2	7.8	26.3	6.1	85.9	2.0	3.6		2.4	3.9
							Bottom	7.4	1	24.2	7.8	28.4	6.0	86.5	3.8	4.5	6.1	1	
		TCE-WQM2a	Painy	Moderate	7:46	6.6	Surface	1.0	2	24.2 24.3	7.8	28.4 27.5	6.1	87.3 85.6	3.5 4.1	4.9 4.8			
		ICE-WQWIZa	Rainy	Nioderate	/:40	0.0	Surrace	1.0	2	24.3	7.9	27.5	6.0	85.6	4.1	4.8			
							Middle	3.3	1	24.1	7.9	28.2	6.0	86.1	5.1	4.1	6.0	E 1	4.3
									2	24.0	7.9	28.6	6.0	86.4	5.1	4.5		5.1	4.3
							Bottom	5.6	2	24.0 24.0	7.9 7.9	29.3 29.2	6.1	87.8 89.3	6.2	3.9 3.9	6.2		
		TCE-WQM2b	Rainy	Moderate	7:35	10.0	Surface	1.0	1	24.0	7.9	29.2	5.9	89.3	2.0	5.8		1	
			,						2	24.3	7.9	27.0	5.9	84.1	2.1	5.4	5.9		
							Middle	5.0	1	24.3	7.9	27.2	5.9	84.2	3.1	5.1	5.5	3.3	4.9
							Bottom	9.0	2	24.3	7.9 7.9	27.5 29.2	5.9	84.2 84.4	3.2 4.6	5.3 4.1		-	
							Dottolii	2.0	2	24.3	7.9	29.2	5.9	84.4	4.6	3.7	5.8		
		TCE-WQM3A	Rainy	Moderate	7:58	5.0	Surface	1.0	1	24.2	7.8	26.5	6.3	90.1	3.0	4.2	6.4	1	1
									2	24.2	7.8	26.6	6.4	90.9	3.1	4.8	0.1	3.8	3.7
							Bottom	4.0	2	24.0 24.1	7.8 7.8	26.7 26.7	6.8	96.4 98.2	4.7 4.6	2.9 3.0	6.9		
		TCE-WQM4	Rainy	Moderate	8:09	3.8	Surface	1.0	1	24.1	7.8	26.7	6.2	98.2	2.8	2.9	62	1	1
		-							2	24.3	7.8	27.2	6.2	87.8	2.7	3.0	6.2	2.9	3.4
							Bottom	2.8	2	24.2	7.8	27.7 27.5	6.2	88.1 88.2	3.2	3.6	6.2		
				1			1	1	2	24.2	7.8	27.5	6.2	88.2	3.1	4.0		1	1

										Water			Dissolved		T 1.111	Suspended Solids		Depth-averaged	
Date	Tide	Station	Weather Condition	Sea Condition	Sampling Time	Water Depth (m)	Water Level	Sampling depth (m)	Replicate	Temperature (°C)	pH	Salinity (ppt)	Oxygen (DO) (mg/L)	DO Saturation (%)	Turbidity (NTU)	(SS) (mg/L)	DO (mg/L)	Turbidity (NTU)	SS (mg/L)
2022-05-04	Mid-Ebb	TCE-C1	Fine	Moderate	13:31	8.0	Surface	1.0	1	23.6	8.1	30.7	7.7	108.6	9.3	3.9			
							Middle	4.0	2	23.6 23.4	8.1 8.1	30.7 33.1	7.7 7.3	108.5 103.4	9.5 5.4	3.6 3.4	7.5		
							winddie	4.0	2	23.4	8.1	33.1	7.3	103.4	5.4	3.0		7.9	3.2
							Bottom	7.0	1	23.4	8.1	33.4	7.2	102.0	9.5	2.8	7.2	1	
									2	23.4	8.1	33.4	7.2	102.1	8.1	2.5	7.2		
		TCE-C2	Fine	Moderate	15:28	13.4	Surface	1.0	2	24.4 24.4	8.0 8.0	27.9 27.9	7.4 7.4	104.0 104.0	1.4	3.1 3.2			
							Middle	6.7	1	23.6	8.0	32.8	6.4	91.5	2.4	4.2	6.9		
									2	23.6	8.0	32.8	6.4	91.6	2.4	3.8		1.9	3.8
							Bottom	12.4	1	23.7	8.0	33.1	6.6	94.0	2.0	4.2	6.6	1	
		TOT WOLD	r:-		14.10			1.0	2	23.7	8.0	33.0	6.6	94.1	2.1	4.5			
		TCE-WQM1	Fine	Moderate	14:13	8.2	Surface	1.0	2	24.0 24.0	8.0 8.0	28.4 28.4	7.4 7.4	102.7 102.6	2.8	4.3 4.6			
							Middle	4.1	1	23.9	8.0	28.4	7.3	102.0	2.9	4.9	7.3		
									2	23.9	8.0	28.4	7.3	101.8	2.9	5.3		2.8	5.2
							Bottom	7.2	1	23.9	8.0	28.4	7.3	102.3	2.8	5.7	7.3	1	
		TCE-WQM2a	Eta -	Moderate	14:47	7.7	Conferen	1.0	2	23.9 24.3	8.0 8.0	28.4 28.2	7.3	102.4 97.3	2.9	6.1		+	
		TCE-WQWI2a	Fine	woderate	14:47	1.1	Surface	1.0	2	24.3	8.0	28.2	6.9	97.3	2.4 2.4	4.4			
							Middle	3.9	1	23.8	8.0	31.1	6.4	90.8	3.1	3.9	6.7	2.7	3.8
									2	23.8	8.0	31.1	6.4	90.9	3.1	3.5		2.7	3.8
							Bottom	6.7	1	23.7	8.0	31.9	6.5	92.0	2.5	3.4	6.5		
		TCE-WQM2b	Fine	Moderate	14:59	11.8	Surface	1.0	2	23.7 24.2	8.0 8.0	31.9 28.6	6.5 7.0	92.1 97.7	2.6 2.0	3.0 3.5			
		ICE-WQWI2D	rine	woderate	14:59	11.6	Surrace	1.0	2	24.2	8.0	28.6	7.0	97.7	2.0	3.3			
							Middle	5.9	1	23.7	8.0	32.0	6.3	90.1	3.7	2.8	6.7	3.1	2.9
									2	23.7	8.0	32.0	6.4	90.1	3.7	3.0		3.1	2.9
							Bottom	10.8	1	23.7	8.0	32.5	6.4	90.7	3.5	2.6	6.4		
		TCE-WQM3A	E.z.	Madamata	14:36	5.1	Curferer	1.0	2	23.7	8.0	32.5 27.6	6.4	90.9	3.7	2.4			
		ICE-WQM5A	Fine	Moderate	14:50	5.1	Surface	1.0	2	24.0	8.0	27.6	7.2	100.4 100.3	2.7 2.8	4.5	7.2		
							Bottom	4.1	1	24.0	8.0	28.4	6.9	95.7	6.1	3.6		4.5	4.0
									2	24.0	8.0	28.4	6.9	95.8	6.3	3.9	6.9		
		TCE-WQM4	Fine	Moderate	14:25	3.5	Surface	1.0	1	24.0	8.0	28.4	7.2	101.3	3.6	3.4	7.2		
							Patta as	2.5	2	24.0	8.0	28.5	7.3	101.3	3.7	3.4		4.2	3.9
							Bottom	2.5	2	23.9 23.9	8.0	28.6	7.4	103.1 103.1	4.7	4.1 4.6	7.4		
2022-05-04	Mid-Flood	TCE-C1	Fine	Moderate	9:34	8.5	Surface	1.0	1	23.5	8.1	32.1	7.5	105.5	4.1	3.5			
									2	23.5	8.1	32.2	7.4	105.2	4.6	3.7	7.3		
							Middle	4.3	1	23.4	8.1	33.2	7.3	103.2	6.1	4.6	7.5	7.9	4.3
									2	23.4	8.1	33.2	7.3	103.1	6.0	4.1		-	
							Bottom	7.5	2	23.4 23.4	8.1	33.5 33.5	7.2	102.5 102.6	13.6	4.8	7.2		
		TCE-C2	Fine	Moderate	7:39	13.4	Surface	1.0	1	23.6	7.9	30.9	6.5	91.4	1.6	6.0			
									2	23.6	7.9	30.9	6.5	91.4	1.6	6.5	6.4		
							Middle	6.7	1	23.6	7.9	32.1	6.3	89.7	4.5	4.7		5.8	5.1
							Bottom	12.4	2	23.6 23.6	7.9 7.9	32.1 32.3	6.3 6.3	89.7 89.9	4.6	5.0		-	
							bottom	12.4	2	23.6	7.9	32.3	6.3	89.9	11.3	4.3	6.3		
		TCE-WQM1	Fine	Moderate	8:49	8.4	Surface	1.0	1	23.8	8.0	28.4	7.0	97.3	2.5	3.4			
									2	23.8	8.0	28.4	7.0	97.3	2.6	3.3	7.0		
							Middle	4.2	1 2	23.8 23.8	8.0 8.0	28.4 28.4	7.0 7.0	97.3 97.3	3.0 3.2	3.8 4.1		3.2	4.0
							Bottom	7.4	2	23.8	8.0	28.4	7.0	97.3	3.2	4.1 4.8		4	
								T.V.	2	23.8	8.0	28.4	7.0	97.9	3.9	4.6	7.0		
		TCE-WQM2a	Fine	Moderate	8:15	7.5	Surface	1.0	1	23.8	8.0	28.2	6.8	94.1	2.0	3.4		1	
									2	23.8	8.0	28.2	6.8	94.1	2.0	3.2	6.7		
							Middle	3.8	1	23.8	8.0 8.0	28.8	6.6	91.6	4.3	3.1		3.8	2.9
							Bottom	6.5	2	23.8 23.8	8.0	28.8 30.3	6.6	91.4 90.9	4.4 4.8	2.8		+	
							Dottom	0.5	2	23.8	8.0	30.3	6.5	91.0	5.5	2.4	6.5		
		TCE-WQM2b	Fine	Moderate	8:02	12.4	Surface	1.0	1	23.9	8.0	29.0	6.7	93.5	2.4	4.4		1	
									2	23.9	8.0	29.0	6.7	93.5	2.5	4.0	6.6		
							Middle	6.2	2	23.8 23.8	8.0 8.0	29.9 30.0	6.5	90.9 90.8	4.9	3.4 3.0		5.0	3.3
							Bottom	11.4	2	23.8	8.0	30.0	6.5	90.8	5.1	2.3		-	
							Dottolli	11.4	2	23.7	8.0	31.4	6.4	90.9	7.6	2.5	6.4		
		TCE-WQM3A	Fine	Moderate	8:26	5.4	Surface	1.0	1	23.9	8.0	27.4	7.0	96.8	2.0	2.4	7.0	+	
		-							2	23.9	8.0	27.4	7.0	96.8	2.0	2.6	7.0	2.9	3.6
							Bottom	4.4	1	23.8	8.0	28.2	6.7	93.7	3.8	4.5	6.7		
		TCE-WQM4	Fine	Moderate	8:36	3.8	Surface	1.0	2	23.9 23.8	8.0 8.0	28.2 28.1	6.7	93.7 94.4	3.9	4.7 3.8		+	
		1 CE-W QIVI4	rme	Nioderate	00:0	3.0	Surrace	1.0	2	23.8	8.0	28.1	6.8	94.4 94.3	2.6	3.6	6.8		
				1	1													3.2	4.1
							Bottom	2.8	1	23.8	8.0	28.6	6.8	94.6	3.7	4.7	6.8		

										Water			Dissolved	DO Saturation	Turbidity	Suspended Solids		Depth-averaged	
Date	Tide	Station	Weather Condition	Sea Condition	Sampling Time	Water Depth (m)	Water Level	Sampling depth (m)	Replicate	Temperature (°C)	pН	Salinity (ppt)	Oxygen (DO) (mg/L)	(%)	(NTU)	(SS) (mg/L)	DO (mg/L)	Turbidity (NTU)	SS (mg/L)
2022-05-06	Mid-Ebb	TCE-C1	Sunny	Rough	14:51	8.7	Surface	1.0	1	24.1	8.2	31.9	9.3	132.2	1.8	2.5			
							Middle	4.4	2	24.0 23.8	8.2 8.2	31.9 32.8	9.3 8.5	132.2 122.0	1.9 2.9	2.6 3.0	8.9		
							windule	4.4	2	23.8	8.2	32.8	8.5	122.0	2.9	2.8		3.0	3.1
							Bottom	7.7	1	23.8	8.1	33.1	8.1	116.2	4.4	3.8	8.1	1	
		TCE-C2	6		16.45	15.9		10	2	23.8	8.1	33.1	8.1	116.3 125.2	4.4	4.0	0.1		
		ICE-C2	Sunny	Moderate	16:45	15.9	Surface	1.0	2	25.7	8.1 8.1	26.7 26.7	8.8	125.2	2.8	3.6			
							Middle	8.0	1	25.3	8.1	27.9	8.4	119.3	4.9	3.0	8.6	4.8	2.9
									2	25.3	8.1	27.9	8.4	119.3	4.9	2.6		4.8	2.9
							Bottom	14.9	1 2	24.6	8.0 8.0	29.4 29.5	7.7 7.6	108.7 108.5	6.6 6.6	2.1 2.4	7.6		
		TCE-WQM1	Sunny	Moderate	15:34	10.3	Surface	1.0	1	24.8	8.2	29.5	9.5	108.5	1.9	3.4			
									2	24.8	8.2	28.2	9.5	134.3	1.9	3.2	9.4		
							Middle	5.2	1	24.8	8.2	28.4	9.2	130.7	3.5	3.7	5.4	3.4	3.9
							Bottom	9.3	2	24.8	8.2 8.2	28.4 28.9	9.2 8.9	130.6 125.8	3.5 4.7	4.0 4.6		-	
							Dottom	7.5	2	24.6	8.2	28.9	8.9	125.9	4.7	4.5	8.9		
		TCE-WQM2a	Sunny	Moderate	16:09	7.9	Surface	1.0	1	24.9	8.1	28.8	8.1	115.6	1.4	4.8			
								1.0	2	24.9	8.1	28.8	8.1	115.6	1.4	5.2	8.0		
							Middle	4.0	1	24.6	8.0 8.0	28.9 28.9	7.9 7.8	111.2 111.2	1.3	4.3 3.9		1.4	4.2
							Bottom	6.9	1	24.0	8.0	31.3	6.8	97.0	1.5	3.6		-	
									2	24.2	8.0	31.4	6.8	97.1	1.6	3.4	6.8		
		TCE-WQM2b	Sunny	Moderate	16:21	11.6	Surface	1.0	1	25.3	8.1	27.3	8.5	120.3	1.8	3.2			
							Middle	5.8	2	25.3 24.4	8.1 8.0	27.3 29.3	8.5 7.7	120.2 108.7	1.8 1.4	3.5 4.5	8.1		
							windule	5.8	2	24.4	8.0	29.3	7.7	108.8	1.4	4.0		1.8	4.3
							Bottom	10.6	1	24.4	8.0	29.5	7.5	106.2	2.3	5.3	7.5	1	
									2	24.4	8.0	29.5	7.5	106.2	2.3	5.0	7.5		
		TCE-WQM3A	Sunny	Moderate	15:57	5.0	Surface	1.0	2	24.9	8.1 8.1	27.3 27.3	8.4	118.8 118.7	2.2 2.2	2.2 2.6	8.4		
							Bottom	4.0	1	24.9	8.0	27.5	7.8	118.7	2.2	3.9		2.5	3.1
									2	24.7	8.0	28.1	7.8	109.7	2.9	3.8	7.8		
		TCE-WQM4	Sunny	Moderate	15:46	5.3	Surface	1.0	1	25.4	8.1	27.5	9.1	129.8	1.0	2.4	9.1		
							Detterr	4.3	2	25.4	8.1	27.5	9.1	129.8	1.0	2.7 3.9		2.1	3.1
							Bottom	4.5	2	25.0	8.1 8.1	28.2 28.2	9.3	132.6 132.6	3.2 3.2	3.4	9.3		
2022-05-06	Mid-Flood	TCE-C1	Fine	Moderate	9:23	7.4	Surface	1.0	1	24.1	8.2	31.6	9.0	128.1	2.5	1.7			
									2	24.1	8.2	31.6	9.0	128.1	2.5	1.9	8.6		
							Middle	3.7	2	23.8 23.8	8.1 8.1	32.9 32.9	8.2 8.2	117.1 117.1	3.4 3.4	2.1 2.4		4.3	2.3
							Bottom	6.4	1	23.8	8.1	33.1	8.1	117.1	7.0	2.4		-	
							Dottom	0.1	2	23.8	8.1	33.1	8.1	115.2	7.0	2.6	8.1		
		TCE-C2	Fine	Moderate	7:20	14.9	Surface	1.0	1	24.3	8.0	29.9	7.3	102.8	1.6	3.8			
							Middle	7.5	2	24.3 24.0	8.0 8.0	29.9 31.9	7.3	102.8 93.6	1.6	3.7	6.9		
							windule	7.5	2	24.0	8.0	31.9	6.6	93.6	1.3	2.9		1.7	3.1
							Bottom	13.9	1	23.9	8.0	33.1	6.3	90.4	2.2	2.3	6.3	1	
			-						2	23.9	8.0	33.1	6.3	90.4	2.1	2.5	0.5		
		TCE-WQM1	Fine	Calm	8:33	8.7	Surface	1.0	1	24.7 24.7	8.1 8.1	28.1 28.1	8.4 8.4	118.9 118.9	3.4 3.5	3.4 3.6			
							Middle	4.4	1	24.7	8.1	28.1	8.4	118.9	4.7	3.0	8.4		
									2	24.7	8.1	28.1	8.4	118.4	4.7	2.7		5.8	2.9
							Bottom	7.7	2	24.6	8.1	28.3	8.1	114.1	9.3	2.1	8.1		
		TCE-WQM2a	Fine	Moderate	7:58	6.6	Surface	1.0	2	24.6 24.9	8.1 8.1	28.3 26.2	8.1 8.2	114.2 115.2	9.4 4.8	2.5			
		102.1020120		moderate	1.50	0.0	Gurrace	1.0	2	24.9	8.1	26.2	8.2	115.2	4.8	1.5			
							Middle	3.3	1	24.7	8.0	27.1	7.9	111.1	6.1	2.1	8.1	5.6	2.3
									2	24.7	8.0	27.1	7.9	111.1	6.1	2.4		-	2.5
							Bottom	5.6	2	24.4 24.3	8.0 8.0	29.3 29.3	7.2 7.2	101.9 101.8	5.8 5.8	3.2 2.8	7.2		
		TCE-WQM2b	Fine	Moderate	7:45	10.8	Surface	1.0	1	24.5	8.1	29.3	7.8	110.1	1.0	2.0			
									2	24.5	8.1	28.0	7.8	110.0	1.0	2.5	7.3		
							Middle	5.4	1	24.3	8.0	29.6	6.9	96.8	2.0	2.7		2.5	2.9
							Bottom	9.8	2	24.3 24.2	8.0 8.0	29.6 30.6	6.9	96.8 95.1	2.0 4.5	3.0 3.4		-	
							Dottom	2.0	2	24.2	8.0	30.6	6.7	95.1	4.5	3.7	6.7		
		TCE-WQM3A	Fine	Calm	8:10	4.3	Surface	1.0	1	25.1	8.1	25.9	8.1	113.7	1.5	2.5	8.1		
							- D ()		2	25.0	8.1	26.0	8.1	113.7	1.6	2.7		2.4	2.4
							Bottom	3.3	2	24.9 24.9	8.1 8.1	26.3 26.3	8.1 8.1	113.4 113.4	3.3 3.2	2.3 2.1	8.1		
		TCE-WQM4	Fine	Calm	8:21	4.1	Surface	1.0	1	24.9	8.1	26.5	8.1	113.4	1.4	1.7	0.1		
			-						2	24.6	8.1	27.4	8.1	114.2	1.4	1.8	8.1	2.1	2.1
				1			Bottom	3.1	1	24.6	8.1	28.5	8.6	122.1	2.9	2.5	8.6		2.1
		1 1								24.6	8.1	28.5	8.6	122.1	2.9	2.3	0.0		

										Water			Dissolved	DO Saturation	Turbidity	Suspended Solids		Depth-averaged	1
Date	Tide	Station	Weather Condition	Sea Condition	Sampling Time	Water Depth (m)	Water Level	Sampling depth (m)	Replicate	Temperature (°C)	pH	Salinity (ppt)	Oxygen (DO) (mg/L)	(%)	(NTU)	(SS) (mg/L)	DO (mg/L)	Turbidity (NTU)	SS (mg/L)
2022-05-09	Mid-Ebb	TCE-C1	Fine	Rough	17:37	7.1	Surface	1.0	1	25.1	8.3	27.2	10.0	140.7	1.2	3.5			
						1 '	Middle	3.6	2	25.1 24.9	8.3 8.2	27.2 27.9	10.0	140.8 143.5	1.2 2.2	3.7 3.3	10.1		
						1 '	wittene		2	24.9	8.2	27.9	10.2	143.3	2.3	3.1		1.8	3.1
						1 '	Bottom	6.1	1	24.8	8.2	28.1	9.5	133.8	1.8	2.8	9.5	1	
		TCE-C2	Fine	Rough	20:07	13.6	Surface	1.0	2	24.8 24.8	8.2 8.2	28.1 28.4	9.5	133.7 138.4	1.9 3.4	2.4 5.8			
									2	24.8	8.2	28.5	9.8	138.2	3.4	5.6	9.2		
						1 '	Middle	6.8	1	24.5	8.2 8.2	30.3 30.3	8.6 8.5	122.0	4.2	4.3	5.2	4.4	4.4
						1 '	Bottom	12.6	2	24.5 24.2	8.2	30.3	7.3	121.7 104.3	4.3	4.8		-	
						<u> </u>			2	24.2	8.1	32.7	7.3	104.5	5.6	3.2	7.3		
		TCE-WQM1	Fine	Moderate	18:37	9.9	Surface	1.0	1 2	25.0 25.0	8.2 8.2	27.5 27.5	9.5 9.5	134.1 133.8	5.3 5.3	3.2 3.4			
						1 '	Middle	5.0	1	25.0	8.1	27.5	9.5	155.8	6.5	2.5	8.8		
						1 '			2	24.6	8.1	29.7	8.1	114.8	6.5	2.1		6.6	2.5
						1 '	Bottom	8.9	1 2	24.4 24.4	8.0 8.0	31.8 31.8	6.8	98.1 98.3	8.0	1.9	6.9		
		TCE-WQM2a	Fine	Moderate	19:19	6.5	Surface	1.0	1	24.4	8.2	27.8	9.8	136.6	4.7	2.8			
						1 '			2	24.7	8.2	27.8	9.8	136.6	4.7	3.0	8.4		
						1 '	Middle	3.3	1	24.4 24.4	8.0 8.0	31.2 31.2	7.0 7.0	99.6 99.8	5.3	2.5		5.6	2.6
						1 '	Bottom	5.5	1	24.4	8.0	33.0	6.9	99.0	6.8	2.6		-	
						ļ'			2	24.2	8.0	33.0	6.9	99.2	6.8	2.3	6.9		
		TCE-WQM2b	Fine	Rough	19:32	9.7	Surface	1.0	1 2	24.8 24.7	8.2 8.2	28.4 28.4	9.6	136.4 136.0	2.4	3.6 3.4			
						1 '	Middle	4.9	1	24.7	8.1	32.2	7.3	104.7	3.5	2.8	8.5		
						1 '			2	24.3	8.1	32.1	7.3	104.8	3.5	3.1		3.5	3.0
						1 '	Bottom	8.7	1 2	24.1 24.1	8.1 8.1	33.6 33.6	7.0 7.0	100.6 100.6	4.6	2.3 2.6	7.0		
		TCE-WQM3A	Fine	Moderate	19:06	4.2	Surface	1.0	1	24.1	8.0	31.1	7.0	100.8	4.6	2.6			
			-			1 ' '			2	24.4	8.0	31.3	7.0	100.5	1.5	2.4	7.0	1.8	3.1
						1 '	Bottom	3.2	1 2	24.2	8.0 8.0	33.0 33.0	6.9	98.9 99.1	2.2 2.2	3.4 3.8	6.9	1.0	5.2
		TCE-WQM4	Fine	Moderate	18:51	3.6	Surface	1.0	1	24.2 25.0	8.2	27.6	6.9 9.2	129.9	5.5	3.8			
						1 '			2	24.9	8.2	27.6	9.2	129.6	5.5	3.8	9.2	6.5	3.6
						1 '	Bottom	2.6	1 2	24.5 24.5	8.1 8.1	31.0 31.0	7.8	111.4 111.8	7.6	3.4 3.2	7.8		
2022-05-09	Mid-Flood	TCE-C1	Fine	Rough	8:28	7.5	Surface	1.0	1	24.5	8.2	27.6	9.9	139.7	4.0	1.7			
				Ŭ		1 '			2	24.9	8.2	27.5	9.9	139.9	4.1	1.9	9.9		
						1 '	Middle	3.8	2	24.8 24.8	8.2 8.2	27.8 27.9	9.9 9.8	139.4 139.0	2.9	2.1 2.4		3.1	2.3
						1 '	Bottom	6.5	1	24.0	8.2	27.9	9.7	139.0	2.9	2.4	9.7	-	
						ļ'			2	24.9	8.2	27.7	9.7	137.0	2.4	2.9	9.7		
		TCE-C2	Fine	Moderate	6:26	14.8	Surface	1.0	1 2	24.4 24.4	8.2 8.2	31.0 31.0	9.0 8.9	128.0 127.7	1.1	2.4 2.2			
						1 '	Middle	7.4	1	24.2	8.2	32.8	8.3	118.7	1.6	3.0	8.6	2.3	3.1
						1 '			2	24.2	8.2	32.8	8.2	118.6	1.5	3.3		2.5	5.1
						1 '	Bottom	13.8	2	24.1 24.1	8.1 8.2	33.6 33.6	7.6	109.9 110.1	4.2	3.6 4.0	7.6		
		TCE-WQM1	Fine	Calm	7:51	10.4	Surface	1.0	1	25.0	8.2	27.0	9.5	133.3	3.5	4.0			
						1 '			2	25.0	8.2	27.0	9.4	133.0	3.4	3.6	8.7		
						1	Middle	5.2	2	24.4 24.4	8.1 8.1	29.5 29.5	8.0	112.9 112.8	5.6 5.6	3.0 2.5		5.2	3.0
						1	Bottom	9.4	1	24.3	8.1	30.2	7.5	106.7	6.6	2.2	7.5	1	
		TCE-WQM2a	Ein -	Moderate	7:15	7.7	Surface	1.0	2	24.3 24.7	8.1 8.2	30.2 28.9	7.5	106.8 124.4	6.6 2.6	2.4 3.0			
		ICE-WQMI2a	Fine	woderate	/:15	1.7	Surface	1.0	2	24.7	8.2	28.9	8.8	124.4	2.6	3.0			
						1	Middle	3.9	1	24.3	8.1	31.7	8.2	117.9	4.9	2.7	8.5	4.8	2.7
						1	Bottom	6.7	2	24.3 24.2	8.1 8.1	31.7 32.0	8.2	117.8 108.4	4.9	2.6		-	
						1	Dottom	0./	2	24.2 24.2	8.1	32.0	7.6	108.4 108.5	6.8	2.1 2.5	7.6		
		TCE-WQM2b	Fine	Moderate	6:57	10.8	Surface	1.0	1	24.4	8.2	31.0	9.0	127.4	1.2	2.2		1	
						1	Middle	5.4	2	24.4	8.2	30.9 32.9	9.0	127.6	1.2	2.5 3.0	8.5		
						1	ivindule	3.4	2	24.2 24.2	8.1 8.1	32.9	8.1 8.1	116.1 115.9	2.1 2.0	2.8		3.1	2.9
						1	Bottom	9.8	1	24.1	8.1	33.5	7.4	106.6	5.9	3.6	7.4	1	
		TCE-WQM3A	Fine	Moderate	7:26	4.9	Surface	1.0	2	24.1 24.3	8.1 8.2	33.5 31.6	7.4 8.4	106.6 120.1	5.9	3.4 2.3			
		ICE-WQM5A	rute	mouerate	/.20	4.7	Junace		2	24.3	8.2	31.6	8.4	120.1	1.8	2.8	8.4	3.3	2.1
						1	Bottom	3.9	1	24.2	8.1	31.9	7.8	111.0	4.9	3.7	7.8	3.3	3.1
		TCE-WQM4	Fine	Calm	7:36	4.1	Surface	1.0	2	24.2 24.4	8.1 8.1	31.9 29.6	7.8	111.1 111.3	4.8	3.4 2.3			
		1CL-11Q114	rute	Cann	7.50	4.1	Junace	1.0	2	24.4 24.3	8.1	29.7	7.9	111.5	2.8	2.6	7.9	3.1	2.7
						1 '	Bottom	3.1	1	24.3	8.1	30.2	7.5	106.2	3.3	2.7	7.5	3.1	2./
										24.3	8.1	30.2	7.5	106.2	3.3	3.0	7.5		

										Water			Dissolved	DOG C C		Suspended Solids		Depth-averaged	
Date	Tide	Station	Weather Condition	Sea Condition	Sampling Time	Water Depth (m)	Water Level	Sampling depth (m)	Replicate	Temperature (°C)	pH	Salinity (ppt)	Oxygen (DO) (mg/L)	DO Saturation (%)	Turbidity (NTU)	(SS) (mg/L)	DO (mg/L)	Turbidity (NTU)	SS (mg/L)
2022-05-11	Mid-Ebb	TCE-C1	Rainy	Moderate	11:25	8.4	Surface	1.0	1	25.3	7.9	22.7	7.6	105.6	3.7	1.8			
							Middle	4.2	2	25.3 24.8	7.9 7.9	22.8 29.9	7.6	105.5 98.6	3.7 5.0	1.6 2.1	7.3		
							windule	4.2	2	24.8	7.9	30.0	6.9	98.4	5.2	2.3		5.4	2.2
							Bottom	7.4	1	24.8	7.9	30.4	6.8	97.1	7.6	2.7	6.8	-	
		TCE-C2	n ·		9:23	13.1		10	2	24.8	7.8	30.4	6.8 7.3	97.2 104.4	7.5	2.5	0.0		
		TCE-C2	Rainy	Moderate	9:23	13.1	Surface	1.0	2	25.1 25.1	8.1 8.1	28.0	7.3	104.4 103.9	2.6	1.9			
							Middle	6.6	1	24.7	8.0	30.7	6.3	90.6	2.9	2.1	6.8	2.8	2.2
									2	24.7	8.0	30.8	6.3	90.7	2.9	2.4		2.8	2.2
							Bottom	12.1	1 2	24.8 24.8	8.0 8.0	31.1 31.1	6.4	92.4 92.4	2.9 2.8	2.9 2.5	6.4		
		TCE-WQM1	Rainy	Moderate	10:43	8.2	Surface	1.0	1	24.8	7.9	21.6	7.3	100.5	3.8	2.5			
									2	25.4	7.9	21.7	7.3	100.1	3.9	2.5	7.1		
							Middle	4.1	1	25.3	7.9	27.3	6.9	98.5	4.1	2.2	7.1	4.3	2.2
							Bottom	7.2	2	25.3 25.3	7.9 7.9	27.4 27.7	6.9	98.4 98.2	4.1	2.1 1.6		-	
							bottom	1.2	2	25.3	7.9	27.7	6.9	98.2	4.0	1.8	6.9		
		TCE-WQM2a	Rainy	Moderate	10:07	7.5	Surface	1.0	1	25.3	8.0	25.9	7.6	106.5	2.9	2.9			
									2	25.3	8.0	25.9	7.6	106.5	2.9	3.4	7.3		
							Middle	3.8	1	25.0 25.0	8.0 8.0	28.6 28.6	7.1 7.1	101.2	2.8	2.6		2.9	2.8
							Bottom	6.5	1	23.0	8.0	29.5	6.8	97.0	3.1	2.5		-	
									2	24.9	8.0	29.5	6.8	97.1	3.0	2.3	6.8		
		TCE-WQM2b	Rainy	Moderate	9:55	11.3	Surface	1.0	1	25.4	8.0	21.9	7.8	107.5	3.1	2.3			
							Middle	5.7	2	25.4 25.3	8.0 8.0	21.9 24.4	7.8 7.8	107.7 108.6	3.1 3.8	2.1 2.7	7.8		
							windule	5.7	2	25.3	8.0	24.4	7.8	108.4	4.3	2.5		4.5	2.6
							Bottom	10.3	1	25.0	7.8	26.9	6.9	96.7	6.6	3.1	6.7	1	
					10.10			1.0	2	25.0	7.8	27.0	6.6	93.8	6.3	2.8	0.7		
		TCE-WQM3A	Rainy	Moderate	10:18	4.2	Surface	1.0	2	25.2 25.2	7.9	26.5	7.2	102.1 102.1	9.7 9.9	3.0	7.2		
							Bottom	3.2	1	25.2	7.9	27.0	7.2	102.0	11.6	1.6	7.0	10.8	2.2
									2	25.1	7.9	27.1	7.2	101.8	12.0	1.4	7.2		
		TCE-WQM4	Rainy	Moderate	10:29	3.5	Surface	1.0	1	25.4	8.0	25.0	7.4	103.3	3.2	1.2	7.3		
							Bottom	2.5	2	25.4 25.4	8.0 8.0	25.1 25.2	7.3 7.4	103.1 104.2	3.2 3.3	1.5 2.4		3.3	2.0
							Dottoin	2.3	2	25.4	8.0	25.2	7.4	104.2	3.5	2.4	7.4		
2022-05-11	Mid-Flood	TCE-C1	Rainy	Moderate	13:30	8.5	Surface	1.0	1	25.3	8.0	22.7	7.6	105.3	0.7	2.1			
							Middle		2	25.2	8.0	22.6	7.6	105.2	0.7	2.4	7.3		
							Middle	4.3	2	24.8 24.8	8.0 8.0	29.8 29.8	6.9 6.9	98.5 98.4	3.6 3.7	2.7		2.6	2.7
							Bottom	7.5	1	24.8	8.0	30.1	6.9	98.5	3.4	3.0		-	
									2	24.8	8.0	30.0	6.9	98.6	3.4	3.5	6.9		
		TCE-C2	Rainy	Moderate	15:28	13.6	Surface	1.0	1	25.4	8.0	23.1	7.6	105.8	0.5	1.6			
							Middle	6.8	2	25.4 25.2	8.0 8.0	23.2 26.8	7.6	105.7 103.3	0.6	1.9 2.6	7.5		
								0.0	2	25.2	8.0	26.8	7.3	103.2	0.5	2.4		0.5	2.4
							Bottom	12.6	1	24.8	7.9	30.3	6.5	92.9	0.5	3.2	6.5	1	
		TCE-WQM1	Rainy	Moderate	14:16	7.6	Surface	1.0	2	24.9 25.4	7.9 8.0	30.3 25.0	6.5 7.1	93.0 100.2	0.5	2.9 2.4			
		ICE-WQWII	Kainy	woderate	14:10	7.6	Surrace	1.0	2	25.4	8.0	25.0	7.1	100.2	1.1	2.4			
							Middle	3.8	1	25.4	8.0	27.2	7.1	100.5	0.7	2.7	7.1	2.3	2.8
									2	25.4	8.0	27.2	7.1	100.3	0.7	2.9		2.3	2.0
							Bottom	6.6	1	25.3 25.3	7.9 7.9	27.8 27.8	6.7	95.0 95.1	5.1 5.2	3.2 3.2	6.7		
		TCE-WQM2a	Rainy	Moderate	14:46	7.8	Surface	1.0	1	25.3	8.1	25.0	7.5	104.5	0.5	2.1			
		-							2	25.3	8.1	25.0	7.5	104.5	0.6	2.3	7.3		
							Middle	3.9	1	25.3	8.1	25.9	7.2	102.0	0.3	2.6		4.2	2.8
							Bottom	6.8	2	25.3 25.2	8.1 8.0	25.9 27.8	7.2 7.0	101.9 99.8	0.3	2.8 3.7		-	
							bottom	0.0	2	25.2	8.0	27.6	7.0	100.1	11.5	3.3	7.0		
		TCE-WQM2b	Rainy	Moderate	15:01	11.6	Surface	1.0	1	25.4	7.9	22.7	7.4	102.4	0.6	2.6			
							NG 1 II	5.0	2	25.4	7.9	22.7	7.4	102.4	0.6	3.0	7.1		
							Middle	5.8	2	25.1 25.0	7.9 7.9	27.1 27.1	6.9	97.2 97.0	1.9 2.1	2.4 2.2		1.6	2.2
							Bottom	10.6	1	25.0	7.8	29.9	6.2	88.7	2.3	1.5	6.2	1	
									2	25.0	7.8	29.9	6.2	88.7	2.3	1.6	0.2		
		TCE-WQM3A	Rainy	Moderate	14:39	4.2	Surface	1.0	1	25.2	8.0 8.0	26.9 27.0	7.1 7.1	100.1 99.9	1.3	2.1 2.3	7.1		
							Bottom	3.2	2	25.2 25.2	8.0	27.0	7.1	99.9	1.4 5.0	2.3	= 0	3.2	1.9
							Dottom		2	25.2	8.0	27.2	7.0	99.7	5.1	1.5	7.0		
		TCE-WQM4	Rainy	Moderate	14:28	3.7	Surface	1.0	1	25.5	8.1	23.7	7.4	103.5	0.5	1.5	7.4		
							Patta as	2.7	2	25.5	8.1	23.7 25.3	7.4 7.3	103.5 102.4	0.5	1.2		1.3	2.0
							Bottom	2.7	2	25.4 25.4	8.0	25.3	7.3	102.4	2.0 2.3	2.4 2.9	7.3		
				-		I			-	20.7	0.0	20.0	7.7	1.12.7	2.0	/			

										Water			Dissolved	DO Saturation	Turbidity	Suspended Solids		Depth-averaged	
Date	Tide	Station	Weather Condition	Sea Condition	Sampling Time	Water Depth (m)	Water Level	Sampling depth (m)	Replicate	Temperature (°C)	pH	Salinity (ppt)	Oxygen (DO) (mg/L)	(%)	(NTU)	(SS) (mg/L)	DO (mg/L)	Turbidity (NTU)	SS (mg/L)
2022-05-13	Mid-Ebb	TCE-C1	Rainy	Moderate	12:51	10.2	Surface	1.0	1	24.9	8.1	19.2	6.4	85.9	3.1	2.7			
							Middle	5.1	2	24.9 24.9	8.1 8.1	19.3 27.3	6.3 5.7	85.6 80.5	3.2 4.1	2.9 2.1	6.0		
							withthe		2	24.9	8.1	27.0	5.7	80.5	4.1	2.4		4.1	2.3
							Bottom	9.2	1	24.9	8.1	27.4	6.3	88.8	5.0	1.9	6.3	1	
		TCE-C2	Rainy	Moderate	10:54	11.4	Surface	1.0	2	24.9	8.1 7.7	27.4 17.4	6.4	90.1 90.2	5.0	1.6			
									2	25.0	7.7	17.4	6.7	90.0	1.0	1.7	6.7		
							Middle	5.7	1	25.0	7.7 7.7	18.9 18.9	6.6	89.1	1.2	2.2	0.7	1.2	2.4
							Bottom	10.4	1	25.0	7.7	22.6	6.6	89.1 90.0	1.1	3.3		-	
									2	25.0	7.6	22.6	6.6	90.4	1.6	3.0	6.6		
		TCE-WQM1	Rainy	Moderate	12:14	8.2	Surface	1.0	2	25.1 25.1	8.0 8.0	17.3 17.4	6.4	85.1 85.3	1.6	2.8 3.1			
							Middle	4.1	1	25.1	8.0	17.4	6.4	86.3	2.3	3.3	6.4		
									2	25.1	8.0	17.9	6.4	86.4	2.3	3.2		2.5	3.3
							Bottom	7.2	1 2	25.1 25.1	7.9 7.9	19.4 19.3	6.5	87.8 88.1	3.4 3.5	3.8 3.5	6.5		
		TCE-WQM2a	Rainy	Moderate	11:42	6.0	Surface	1.0	1	25.1	8.0	19.5	6.6	89.0	1.4	1.2			
									2	25.1	8.0	17.6	6.6	89.0	1.4	1.4	6.6		
							Middle	3.0	1	25.1 25.1	7.9 7.9	17.7	6.6 6.6	88.8 88.8	1.6	1.9		1.6	1.8
							Bottom	5.0	1	25.3	7.9	19.9	6.5	88.9	1.0	2.5		-	
									2	25.4	7.9	19.8	6.5	89.1	1.7	2.3	6.5		
		TCE-WQM2b	Rainy	Moderate	11:26	10.0	Surface	1.0	2	25.0	7.9 7.9	17.0	6.7	89.3 89.2	1.4	2.6			
							Middle	5.0	1	24.9	7.9	17.0	6.6	88.3	3.1	2.2	6.6	2.0	
									2	24.9	7.9	17.2	6.6	87.9	3.2	2.5		2.9	2.2
							Bottom	9.0	1 2	25.0 25.0	7.9 7.9	28.8 28.8	5.9 5.9	84.1 84.3	4.2 4.2	1.5	5.9		
		TCE-WQM3A	Rainy	Moderate	11:52	4.0	Surface	1.0	1	25.0	7.9	16.7	6.3	84.9	4.2	5.9	6.4		
									2	25.1	7.9	17.6	6.4	85.2	1.5	6.2	6.4	1.8	5.6
							Bottom	3.0	2	25.2 25.2	7.9 7.9	20.4 20.4	6.4	87.5 87.9	2.1 2.0	5.0	6.4	1.0	5.0
		TCE-WQM4	Rainy	Moderate	12:02	3.4	Surface	1.0	1	25.2	8.0	16.1	6.5	90.7	2.0	3.4			
									2	25.1	8.0	16.0	6.8	90.5	2.1	3.6	6.8	2.6	3.1
							Bottom	2.4	2	25.1 25.1	7.9 7.9	17.2	6.9	92.0 92.7	3.1 3.1	2.5	6.9		
2022-05-13	Mid-Flood	TCE-C1	Rainy	Moderate	15:31	10.4	Surface	1.0	1	25.1	8.2	17.1	6.5	87.5	2.0	2.5			
									2	25.0	8.2	17.6	6.5	87.2	1.9	2.7	6.5		
							Middle	5.2	2	25.0 25.0	8.2 8.1	19.8 20.1	6.4	86.8 87.0	3.1 3.2	2.9 3.1		3.0	3.0
							Bottom	9.4	1	25.0	8.1	26.9	6.4	89.5	4.0	3.7	6.4	-	
									2	25.0	8.1	26.8	6.4	90.7	4.0	3.3	6.4		
		TCE-C2	Rainy	Moderate	17:17	12.0	Surface	1.0	2	25.2 25.2	8.2 8.2	15.8 15.9	7.2 7.2	95.7 95.1	1.5 1.5	1.6			
							Middle	6.0	1	25.1	8.2	20.1	6.7	90.5	2.5	2.4	6.9	2.4	2.3
									2	25.1	8.2	20.2	6.7	90.7	2.5	2.4		2.4	2.5
							Bottom	11.0	2	25.1 25.1	8.2	22.9 22.5	6.7	92.3 93.2	3.1 3.2	2.7 2.8	6.7		
		TCE-WQM1	Rainy	Moderate	16:12	6.8	Surface	1.0	1	25.2	8.2	15.7	6.8	90.7	1.2	3.9			
								2.1	2	25.2 25.1	8.2	15.5	6.8	90.1	1.1 2.2	3.5 3.2	6.6		
							Middle	3.4	2	25.1	8.2 8.1	16.9 16.9	6.4	85.1 85.0	2.2	3.2		2.2	3.2
							Bottom	5.8	1	25.2	8.2	18.2	6.3	84.6	3.1	2.8	6.3	1	
		TCE-WQM2a	Painy	Moderate	16:43	6.4	Surface	1.0	2	25.2 25.3	8.1 8.2	18.2 17.3	6.3	84.6 92.5	3.2	2.5 3.9			
		ICE-WQMI2a	Rainy	Moderate	10:43	0.4	Surface	1.0	2	25.3	8.2	17.3	6.9	92.5	1.3	3.9			
							Middle	3.2	1	25.3	8.2	17.6	6.9	92.6	2.9	2.9	6.9	2.6	2.9
							Bottom	5.4	2	25.3 25.3	8.2 8.2	17.7	6.9	92.7 92.7	2.8 3.5	2.6			2.5
							Dottom	5.4	2	25.3	8.2	17.7	6.9	92.7	3.5	2.2 2.4	6.9		
		TCE-WQM2b	Rainy	Moderate	16:53	9.2	Surface	1.0	1	25.4	8.2	14.9	7.2	95.2	1.8	2.9		1	
							Middle	14	2	25.4	8.2 8.2	15.0	7.2	94.9 90.4	1.8	3.3 2.6	7.0		
							winddie	4.6	2	25.1 25.1	8.2	16.5 16.5	6.8	90.4 89.4	4.2	2.6		3.7	2.4
							Bottom	8.2	1	25.1	8.1	28.1	6.0	85.9	5.1	1.9	6.1]	
		TCE-WQM3A	Rainy	Moderate	16:34	3.6	Surface	1.0	2	25.1 25.3	8.1 8.2	28.1 16.2	6.2	87.8 90.6	5.1	1.5 5.8			
		ICE-WQWIA	кашу	wouerate	10.34	5.0	Junace		2	25.3	8.2	16.2	6.8	90.8	1.2	5.8	6.8	1.7	6.0
							Bottom	2.6	1	25.3	8.2	18.7	6.8	91.9	2.2	6.2	6.9	1./	0.0
		TCE-WQM4	Rainy	Moderate	16:25	3.6	Surface	1.0	2	25.3 25.4	8.2 8.2	18.6	6.9	93.0 90.0	2.2 2.1	6.5 2.1			
		101-1100114	Ranty	wouerate	10.25	5.0	Junace	1.0	2	25.4	8.2	16.3	6.7	89.9	2.1	2.1	6.7	2.6	2.5
							Bottom	2.6	1	25.3	8.1	17.7	6.7	90.6	3.1	2.6	6.8	2.0	2.5
										25.4	8.2	17.6	6.8	92.0	3.2	3.0	6.8		

			TAT - + Ih			Watan Danth		Compliand on the		Water		Calinita	Dissolved	DO Saturation	Turbidity	Suspended Solids		Depth-averaged	
Date	Tide	Station	Weather Condition	Sea Condition	Sampling Time	Water Depth (m)	Water Level	Sampling depth (m)	Replicate	Temperature (°C)	pH	Salinity (ppt)	Oxygen (DO) (mg/L)	(%)	(NTU)	(SS) (mg/L)	DO (mg/L)	Turbidity (NTU)	SS (mg/L)
2022-05-16	Mid-Ebb	TCE-C1	Rainy	Moderate	11:19	8.4	Surface	1.0	1	24.3	8.0	21.7	6.3	85.2	4.3	3.0			
							Middle	4.2	2	24.4 24.5	8.0 8.0	21.7 29.7	6.3 6.1	85.1 86.0	4.6	2.6 3.7	6.2		
									2	24.5	8.0	29.8	6.1	86.2	6.4	3.5		5.6	3.5
							Bottom	7.4	1	24.5	8.0	30.4	6.1	87.4	6.0	4.2	6.1		
		TCE-C2	Rainy	Moderate	13:11	13.8	Surface	1.0	2	24.5 24.7	8.0 8.0	30.4 22.4	6.1	87.6 82.1	6.0	4.0 3.6			
		101-02	Ranty	woderate	15.11	15.6	Junace	1.0	2	24.7	8.0	22.5	6.0	82.1	2.8	3.6	5.9		
							Middle	6.9	1	24.7	7.9	24.2	5.9	80.8	5.7	3.1	5.9	6.0	3.2
							D. //	12.8	2	24.7	7.9	24.3 29.2	5.8 5.7	80.7	6.1 9.7	3.3 2.5			
							Bottom	12.8	1 2	24.7 24.7	8.0 7.9	29.2	5.8	81.4 81.7	9.7	2.5	5.7		
		TCE-WQM1	Rainy	Moderate	12:09	8.5	Surface	1.0	1	24.4	8.0	22.9	6.1	83.5	4.4	4.2			
			-						2	24.4	8.0	22.9	6.1	83.5	4.5	4.1	6.1		
							Middle	4.3	2	24.3	8.0	23.1 23.1	6.2	83.9	5.9	4.5		5.5	4.8
							Bottom	7.5	1	24.3 24.3	8.0	23.1	6.2	84.0 85.8	6.0	4.9 5.2		-	
							Dottoin	7.0	2	24.3	8.0	23.1	6.3	86.0	6.1	5.7	6.3		
		TCE-WQM2a	Rainy	Moderate	12:40	7.8	Surface	1.0	1	24.7	7.8	23.9	6.2	85.1	2.8	3.4			
							Middle	3.9	2	24.7 24.7	7.8 7.8	23.9 24.4	6.2	85.1 83.3	2.8 3.0	3.8 4.1	6.1		
							Nilddie	5.9	2	24.7	7.8	24.4	6.0	83.3	3.0	4.1		3.2	4.1
							Bottom	6.8	1	24.7	7.9	28.0	5.9	82.4	3.9	4.5	5.9	1	
									2	24.6	7.9	28.0	5.9	82.7	4.0	4.9	3.9		
		TCE-WQM2b	Rainy	Moderate	12:52	11.5	Surface	1.0	1	24.6	7.9 7.8	20.5	6.0	81.6 81.4	2.1 2.5	2.5			
							Middle	5.8	1	24.0	7.8	20.5	5.8	80.2	6.6	2.5	5.9		
									2	24.7	7.8	24.0	5.8	80.3	6.6	2.6		5.4	2.8
							Bottom	10.5	1	24.6	7.8	24.3	5.9	81.4	7.6	3.5	5.9	1	
		TCE-WQM3A	Deine	Madamata	12:29	4.4	Currente ere	1.0	2	24.6	7.9	24.3	5.9	81.6	7.3	3.1			
		ICE-WQM3A	Rainy	Moderate	12:29	4.4	Surface	1.0	2	24.7 24.7	8.1 8.1	21.5	6.3	85.6 85.6	4.9 5.1	3.4	6.3		
							Bottom	3.4	1	24.6	8.1	23.9	5.9	80.6	5.1	4.1	5.9	5.0	3.9
									2	24.6	8.1	23.9	5.9	81.1	5.2	4.3	5.9		
		TCE-WQM4	Rainy	Moderate	12:20	3.4	Surface	1.0	2	24.4 24.4	8.1 8.0	21.3 21.3	6.2	83.6 83.6	1.4	2.3 2.7	6.2		
							Bottom	2.4	2	24.4	8.0	21.3	6.3	83.6	6.5	3.3		3.9	3.0
							Dottom	2.1	2	24.5	8.0	22.0	6.3	85.4	6.5	3.6	6.3		
2022-05-16	Mid-Flood	TCE-C1	Rainy	Moderate	7:48	8.1	Surface	1.0	1	24.5	8.1	22.0	6.2	84.2	5.1	3.1			
) C 1 II	4.1	2	24.5	8.1	22.0 30.0	6.2	84.1	5.3	3.2	6.1		
							Middle	4.1	1	24.6 24.6	8.1 8.1	30.0	6.0	84.8 84.9	8.2 8.3	3.6 4.0		7.6	3.9
							Bottom	7.1	1	24.5	8.1	30.4	6.0	85.2	9.2	4.6	6.0	1	
									2	24.5	8.1	30.4	6.0	85.2	9.5	4.9	6.0		
		TCE-C2	Rainy	Moderate	5:55	13.9	Surface	1.0	1	24.4	7.9	27.9	6.0	84.0	1.2	2.6			
							Middle	7.0	1	24.4 24.7	7.9	27.9 29.4	6.0 5.6	84.1 79.7	1.2	2.6 2.1	5.8		
							Middle	7.0	2	24.7	7.9	29.5	5.6	79.7	3.8	2.4		3.5	2.2
							Bottom	12.9	1	24.7	7.8	29.9	5.6	80.1	5.6	1.5	5.6	1	
		TCE-WQM1	Rainy	Moderate	7:07	8.7	Surface	1.0	2	24.7 24.7	7.8 8.2	29.9 22.6	5.6 5.9	80.2 80.8	5.6 4.1	1.7 2.8			
		ICE-WQWII	Kainy	woderate	7:07	0.7	Surrace	1.0	2	24.7	8.2	22.6	5.9	80.8	4.1	3.2			
							Middle	4.4	1	24.6	8.2	22.7	5.9	81.0	5.0	4.1	5.9	5.0	4.4
									2	24.6	8.2	22.7	5.9	81.0	5.1	4.4		5.0	4.4
							Bottom	7.7	1	24.6 24.6	8.2 8.2	22.8	6.0	81.8	6.1 5.9	5.9 5.8	6.0		
		TCE-WQM2a	Rainy	Moderate	6:34	7.4	Surface	1.0	1	24.6	7.9	22.8	6.3	81.9	1.3	3.2		1	+
			, i i i i i i i i i i i i i i i i i i i						2	24.7	7.9	24.2	6.3	87.2	1.3	3.6	6.0		
							Middle	3.7	1	24.8	7.9	26.0	5.8	81.2	1.8	2.5	0.0	2.3	2.8
							Bottom	6.4	2	24.8 24.8	7.9 7.9	26.1 27.0	5.8	81.2 80.6	1.9 3.8	2.8		-	
							Dottom	0.4	2	24.8	7.9	27.0	5.7	80.6	3.8	2.1	5.7		
		TCE-WQM2b	Rainy	Moderate	6:22	11.4	Surface	1.0	1	24.8	8.0	25.0	6.2	86.6	3.1	3.4			
									2	24.8	8.0	25.0	6.2	86.6	3.5	3.2	6.1		
							Middle	5.7	1	24.8	8.0	28.0 28.0	6.0	84.6 84.6	8.7 8.8	2.8		7.5	2.9
							Bottom	10.4	1	24.8	8.0	28.0	5.7	84.6	10.3	2.7		1	
									2	24.8	8.0	28.2	5.7	80.6	10.3	2.5	5.7		
		TCE-WQM3A	Rainy	Moderate	6:45	4.6	Surface	1.0	1	24.5	7.8	20.6	6.0	80.7	3.8	2.9	6.0		
							Bottom	3.6	2	24.5 24.6	7.8 7.8	20.7 21.3	6.0	80.6 80.8	3.9 6.0	2.6 2.5		5.0	2.5
							Bottom	3.0	2	24.6	7.8	21.3	6.0	80.8	6.5	2.5	6.0		
		TCE-WQM4	Rainy	Moderate	6:55	3.6	Surface	1.0	1	24.5	7.8	21.8	6.1	83.0	2.0	2.5	6.1		
									2	24.5	7.8	21.9	6.1	83.1	2.1	2.4	0.1	2.8	2.8
							Bottom	2.6	1	24.5 24.5	7.8 7.8	22.1 22.1	6.2	84.0 84.1	3.5 3.5	3.2 3.1	6.2		

			TAT th			Water Death		Compliane doubt		Water		Salinity	Dissolved	DO Saturation	Turbidity	Suspended Solids		Depth-averaged	1
Date	Tide	Station	Weather Condition	Sea Condition	Sampling Time	Water Depth (m)	Water Level	Sampling depth (m)	Replicate	Temperature (°C)	pH	(ppt)	Oxygen (DO) (mg/L)	(%)	(NTU)	(SS) (mg/L)	DO (mg/L)	Turbidity (NTU)	SS (mg/L)
2022-05-18	Mid-Ebb	TCE-C1	Fine	Moderate	12:47	8.6	Surface	1.0	1	24.5	8.0	25.5	6.5	89.5	3.7	5.6			
							Middle	4.3	2	24.5 24.5	8.0 8.0	25.5 29.6	6.5	89.5 88.8	4.0 10.0	5.0 4.8	6.4		
							windune	1.0	2	24.5	8.0	29.6	6.3	88.8	10.3	4.5		9.0	4.6
							Bottom	7.6	1	24.6	8.0	30.0	6.3	89.0	12.8	3.8	6.3	1	
		TCE-C2	r.,	N. L. I	11.11	12.4	0.6	1.0	2	24.6	8.0	30.0	6.3	89.0	13.0	4.1			
		ICE-C2	Fine	Moderate	14:44	13.4	Surface	1.0	2	24.9 24.8	8.1 8.1	24.0 24.0	6.4	88.5 88.4	1.2	3.9 4.2			
							Middle	6.7	1	24.7	8.1	27.9	5.8	81.6	1.8	3.5	6.1	1.9	3.6
									2	24.7	8.1	27.9	5.8	81.6	1.9	3.6		1.5	5.0
							Bottom	12.4	1 2	24.6 24.6	8.2 8.2	29.5 29.5	5.7 5.7	81.5 81.5	2.6	3.4 3.1	5.7		
		TCE-WQM1	Fine	Moderate	13:37	8.7	Surface	1.0	1	24.6	8.1	29.5	6.1	81.5	4.3	5.5			
									2	24.7	8.1	24.3	6.1	84.9	4.5	5.9	6.1		
							Middle	4.4	1	24.7	8.1	25.1	6.1	84.8	6.6	6.4	0.1	6.2	6.4
								7.7	2	24.7 24.7	8.1 8.1	25.2 25.4	6.1	84.8 85.3	6.7 7.6	6.8			
							Bottom	1.1	2	24.7	8.1	25.4	6.1	85.3	7.6	7.0	6.1		
		TCE-WQM2a	Fine	Moderate	14:10	7.2	Surface	1.0	1	24.7	7.9	24.0	6.0	82.8	3.2	3.8			
									2	24.7	7.9	24.0	6.0	82.8	3.2	4.0	5.9		
							Middle	3.6	1	24.6	7.9	25.7	5.9	81.3	2.0	4.6	5.5	2.7	5.1
							Bottom	6.2	2	24.6 24.6	7.9 7.9	25.6 28.2	5.8 5.8	81.2 81.1	2.1	4.7 6.8		-	
							Dottoin	0.2	2	24.6	7.9	28.2	5.8	81.2	2.7	6.4	5.8		
		TCE-WQM2b	Fine	Moderate	14:21	12.8	Surface	1.0	1	25.0	7.9	24.5	6.2	85.5	2.8	4.3			
									2	25.0	7.9	24.5	6.2	85.5	2.8	4.2	6.0		
							Middle	6.4	1	24.7 24.7	7.9 7.9	25.1 25.1	5.9 5.9	81.5 81.4	2.9 2.9	4.4 4.7		5.9	4.6
							Bottom	11.8	1	24.7	7.8	26.5	5.7	80.3	11.7	5.3		-	
									2	24.7	7.8	26.5	5.8	80.4	12.5	4.9	5.7		
		TCE-WQM3A	Fine	Moderate	14:00	5.2	Surface	1.0	1	24.7	8.0	22.7	5.9	80.9	4.3	5.4	5.9		
							Bottom	4.2	2	24.7 24.7	8.0 8.0	22.7 22.9	5.9	81.0 81.5	4.3 4.7	5.6		4.5	5.8
							bottom	4.2	2	24.7	8.0	22.9	6.0	81.5	4.7	6.2	5.9		
		TCE-WQM4	Fine	Moderate	13:48	3.9	Surface	1.0	1	24.7	8.0	23.0	6.3	86.5	1.8	6.0	6.3		
									2	24.7	8.0	23.0	6.3	86.5	1.9	6.4	6.3	1.9	5.7
							Bottom	2.9	1	24.7	8.0	23.1	6.3	86.3	2.0	4.9 5.3	6.3		
2022-05-18	Mid-Flood	TCE-C1	Fine	Moderate	9:07	8.4	Surface	1.0	1	24.7 24.4	8.0	23.1 24.2	6.3	86.3 88.8	3.3	5.5			
2022 00 10	inia rioda	i i i i i i i i i i i i i i i i i i i	The	moderate	5.07	0.1			2	24.4	8.0	24.1	6.5	88.8	3.5	5.8	6.4		
							Middle	4.2	1	24.6	8.0	29.4	6.2	88.6	6.0	4.6	0.4	6.1	4.7
								7.4	2	24.6	8.0	29.5	6.2	88.6	5.2	4.2			
							Bottom	7.4	2	24.5 24.5	8.0 8.0	30.1 30.1	6.2	88.8 88.8	9.5 9.0	3.8 4.1	6.2		
		TCE-C2	Fine	Moderate	7:12	13.1	Surface	1.0	1	24.5	8.0	25.2	5.8	80.8	5.3	4.3			
									2	24.5	8.0	25.2	5.8	80.5	6.6	4.7	5.7		
							Middle	6.6	1 2	24.6	8.0 8.0	28.9 28.9	5.6	79.5	8.8 8.8	5.2 5.6		8.2	5.5
							Bottom	12.1	1	24.6 24.6	8.0	28.9	5.6	79.5	10.7	6.3		-	
							Dottoin	12.1	2	24.6	8.0	28.9	5.6	79.6	8.9	6.7	5.6		
		TCE-WQM1	Fine	Moderate	8:22	8.4	Surface	1.0	1	24.5	8.0	23.1	6.0	82.3	3.7	3.0			
									2	24.5	8.0	23.1	6.0	82.3	3.7	3.0	6.0		
							Middle	4.2	2	24.5 24.5	8.0 8.0	23.2 23.2	6.0	82.1 82.1	4.6	3.3 3.5		4.5	3.5
							Bottom	7.4	1	24.5	8.0	23.2	6.0	82.5	5.0	3.9	<i>c</i> •	1	
									2	24.5	8.0	23.2	6.0	82.7	5.1	4.3	6.0		
		TCE-WQM2a	Fine	Moderate	7:48	8.1	Surface	1.0	1	24.6	8.0	22.7	6.0	81.2	1.9	4.1			
							Middle	4.1	2	24.6 24.7	8.0 8.0	22.7 23.2	6.0 5.9	81.2 80.1	1.9 2.8	4.5 3.7	5.9		
							windule	7.1	2	24.7	8.0	23.2	5.9	80.1	3.0	3.9		3.0	3.8
							Bottom	7.1	1	24.7	8.0	25.1	5.7	79.6	4.3	3.5	5.7	1	
									2	24.7	8.0	25.2	5.7	79.8	4.2	3.3	5.7		
		TCE-WQM2b	Fine	Moderate	7:36	12.0	Surface	1.0	1	24.6	7.9	24.0	6.0	82.7 82.7	3.6	3.9			
							Middle	6.0	1	24.6	7.9	24.0	6.0	82.7	7.2	4.2	6.0		
									2	24.6	7.9	24.6	6.1	83.7	7.5	4.9		6.3	4.7
							Bottom	11.0	1	24.5	7.9	24.6	6.2	85.8	8.0	5.2	6.2]	
		TCE WOMPA	E:	Madanata	7:59	4.6	Curfe	1.0	2	24.5	7.9 7.9	24.6	6.2	86.0	7.8	5.5			
		TCE-WQM3A	Fine	Moderate	/:59	4.0	Surface	1.0	2	24.5 24.5	7.9	22.3	6.0	81.1 81.0	2.2	4.6	6.0		
							Bottom	3.6	1	24.5	8.0	22.3	5.9	80.6	2.2	3.7	5.9	2.2	4.2
									2	24.5	8.0	22.4	5.9	80.7	2.3	3.4	5.7		
		TCE-WQM4	Fine	Moderate	8:10	3.6	Surface	1.0	1	24.5	8.0	22.7 22.6	6.0	82.0	2.7	5.0 4.6	6.0		
		1	1	1	1	1	1	1	2	24.5	8.0	22.6	6.0	82.1	2.8	4.6		6.7	4.5
							Bottom	2.6	1	24.5	8.0	23.0	6.0	82.2	10.4	4.4	6.0	0.7	

			X 47 - 41							Water			Dissolved	DO Saturation	Turbidity	Suspended Solids		Depth-averaged	
Date	Tide	Station	Weather Condition	Sea Condition	Sampling Time	Water Depth (m)	Water Level	Sampling depth (m)	Replicate	Temperature (°C)	pH	Salinity (ppt)	Oxygen (DO) (mg/L)	(%)	(NTU)	(SS) (mg/L)	DO (mg/L)	Turbidity (NTU)	SS (mg/L)
2022-05-20	Mid-Ebb	TCE-C1	Fine	Calm	14:31	10.4	Surface	1.0	1	24.8	8.1	22.1	6.6	89.7	1.0	2.7			
							Middle	5.2	2	24.7 24.6	8.1 8.1	22.2 22.5	6.6	89.6 89.9	1.0	3.2 3.5	6.6		
							Middle	5.2	2	24.6	8.1	22.5	6.6	90.0	1.4	3.2		1.5	3.4
							Bottom	9.4	1	24.6	8.1	23.1	6.6	90.4	2.0	3.6	6.6	1	
			7 .			10.0		1.0	2	24.6	8.1	22.8	6.6	90.6	2.0	3.9			
		TCE-C2	Fine	Calm	16:16	12.0	Surface	1.0	2	24.5 24.5	8.0 8.0	22.3 22.4	6.4	87.2 86.9	1.0	2.9 2.6			
							Middle	6.0	1	24.5	8.0	22.5	6.3	85.4	1.7	2.5	6.3		
									2	24.4	8.0	22.5	6.2	84.9	1.7	2.8		1.9	2.6
							Bottom	11.0	1	24.6	8.0	26.2	6.2	86.5	3.0	2.1	6.3		
		TCE-WQM1	Fine	Calm	15:12	6.8	Surface	1.0	2	24.7 24.5	8.0 8.0	26.1 22.5	6.5	90.7 85.8	2.9	2.4 3.0			
		Tel: (Quili	The	Cuint	10.12	0.0	Surface	1.0	2	24.5	8.0	22.5	6.3	85.6	1.0	2.7	6.2		
							Middle	3.4	1	24.6	8.0	23.2	6.2	84.9	1.2	2.4	0.2	1.7	2.3
									2	24.7	8.0	22.9 24.5	6.2	84.7	1.3	2.2			
							Bottom	5.8	1 2	24.9 24.9	8.1 8.1	24.5	6.2	85.9 85.9	2.8	1.9	6.2		
		TCE-WQM2a	Fine	Calm	15:42	6.4	Surface	1.0	1	24.7	8.0	22.3	6.5	89.5	1.0	2.5			-
									2	24.7	8.0	22.3	6.5	89.5	1.0	2.8	6.5		
							Middle	3.2	1	24.6	8.0	22.5 22.5	6.5	89.4	1.2	2.4		1.5	2.4
							Bottom	5.4	2	24.6	8.0	22.5	6.6	89.4 90.2	1.2	2.2 2.4		-	
							Dottolit	0.4	2	24.0	8.0	25.1	6.5	90.7	2.3	2.1	6.5		
		TCE-WQM2b	Fine	Calm	15:53	9.2	Surface	1.0	1	24.4	8.0	22.4	6.5	88.7	1.2	2.4			-
									2	24.3	8.0	22.4	6.5	87.9	1.1	2.7	6.3		
							Middle	4.6	1 2	24.4 24.4	8.0 8.0	26.2 26.3	6.1	84.2 84.4	2.2 2.1	3.5 3.2		2.2	3.3
							Bottom	8.2	1	24.4	8.0	26.7	6.2	86.3	3.3	3.8		-	
									2	24.6	8.0	26.6	6.2	86.8	3.3	4.0	6.2		
		TCE-WQM3A	Fine	Calm	15:33	3.6	Surface	1.0	1	24.7	8.0	22.2	6.5	89.3	1.2	3.0	6.5		
							Bottom	2.6	2	24.7 25.1	8.0 8.0	22.2 22.1	6.6 6.6	89.5 90.4	1.1 1.4	2.6 3.3		1.3	3.1
							Dottom	2.0	2	25.1	8.0	22.1 21.8	6.6	90.4	1.4	3.6	6.6		
		TCE-WQM4	Fine	Calm	15:24	3.6	Surface	1.0	1	24.6	8.0	22.1	6.5	88.9	2.0	3.1	6.5		
									2	24.5	8.0	22.1	6.5	88.7	2.1	3.6	0.5	2.6	3.1
							Bottom	2.6	1	24.4	8.0 8.0	27.5 27.0	6.1	85.0	3.2	2.9	6.1		
2022-05-20	Mid-Flood	TCE-C1	Fine	Calm	10:36	10.2	Surface	1.0	2	24.5 24.5	8.0	27.0	6.2	86.6 90.4	3.2 1.3	3.4			
2022 00 20	inia rioda	iel ei	The	Cuint	10.00	10.2	Surface	1.0	2	24.4	8.0	22.0	6.7	90.4	1.3	3.6	6.5		
							Middle	5.1	1	24.4	8.0	22.6	6.3	85.7	1.4	3.0	0.5	1.4	2.9
									2	24.5	8.0	22.6	6.3	85.5	1.4	2.7			
							Bottom	9.2	2	24.8 24.9	8.1 8.1	27.0 27.0	6.1	85.9 86.5	1.7	2.4	6.1		
		TCE-C2	Fine	Calm	8:40	11.4	Surface	1.0	1	24.5	8.1	21.4	6.6	89.6	1.1	4.0			
									2	24.4	8.1	21.4	6.6	89.2	1.1	3.8	6.2		
							Middle	5.7	1	24.0	8.1	27.9	5.8	80.4	1.6	3.1	0.2	1.8	3.3
							Bottom	10.4	2	24.0 24.2	8.1 8.1	27.8 29.5	5.7 5.8	80.7 81.8	1.6 2.8	3.4 2.9		-	
							Dottoin	10.1	2	24.2	8.1	29.5	5.8	81.9	2.8	2.5	5.8		
		TCE-WQM1	Fine	Calm	9:59	8.2	Surface	1.0	1	24.5	8.1	21.7	6.6	89.5	1.1	3.4			
							Middle	41	2	24.5	8.1 8.1	21.8 22.4	6.6	89.1 87.8	1.0	3.8	6.5		
							Middle	4.1	2	24.6 24.6	8.1	22.4	6.4	87.8	1.2	2.8		1.4	2.9
							Bottom	7.2	1	24.8	8.1	26.4	6.4	90.0	2.0	2.2	6.4	1	
									2	24.8	8.1	26.3	6.4	89.9	2.0	2.1	6.4		
		TCE-WQM2a	Fine	Calm	9:27	6.0	Surface	1.0	1 2	24.7 24.7	8.1 8.1	21.2 21.2	6.8 6.8	92.8 92.8	1.4	2.9 2.6			
							Middle	3.0	2	24.7	8.1 8.1	21.2 21.5	6.8	92.8 87.5	1.4	2.6	6.6		
									2	24.7	8.1	21.5	6.4	87.1	1.9	3.2		1.8	3.4
							Bottom	5.0	1	24.9	8.1	26.9	6.3	88.4	2.0	4.4	6.4]	
		TCE WOLD	Б.		0.77	10.0	Curl	10	2	25.0	8.1	26.6	6.4	90.1	2.0	3.9		+	+
		TCE-WQM2b	Fine	Calm	9:11	10.0	Surface	1.0	2	24.8 24.8	8.1 8.1	21.2 21.2	6.7	91.3 91.3	1.4	4.3 4.0			
							Middle	5.0	1	24.0	8.1	21.2	6.6	90.0	1.4	3.4	6.6	1.0	
									2	24.9	8.1	21.4	6.6	89.6	1.8	3.9		1.9	3.5
							Bottom	9.0	1	24.9	8.1	23.6	6.4	88.5	2.5	2.6	6.4		
		TCE-WQM3A	Fine	Calm	9:37	4.0	Surface	1.0	2	24.9 24.5	8.1 8.1	22.8 21.2	6.4	89.0 92.3	2.4 2.0	2.9		+	+
		I CE-WQNISA	rine	Caim	7:5/	4.0	Jurrace	1.0	2	24.5	8.1	21.2	6.8	92.3	2.0	2.2	6.8	25	2.0
							Bottom	3.0	1	24.8	8.1	28.8	6.1	86.6	3.0	3.6	6.2	2.5	3.0
									2	24.9	8.1	28.5	6.3	88.3	3.0	3.8			
		TCE-WQM4	Fine	Calm	9:47	3.4	Surface	1.0	1	24.5 24.4	8.1 8.1	21.4 21.4	6.5	88.4 88.5	1.3 1.3	3.4 3.8	6.5		
				1	1	1	1	1		24.4	0.1		6.5	06.5	1.3			1.4	3.8
							Bottom	2.4	1	24.2	8.1	27.7	6.5	90.1	1.5	4.2	6.5	1.4	0.0

Date	Tide					Mater Death		Compliand anth		Water		Salinity	Dissolved	DO Saturation	Turbidity	Suspended Solids		Depth-averaged	
		Station	Weather Condition	Sea Condition	Sampling Time	Water Depth (m)	Water Level	Sampling depth (m)	Replicate	Temperature (°C)	pH	(ppt)	Oxygen (DO) (mg/L)	(%)	(NTU)	(SS) (mg/L)	DO (mg/L)	Turbidity (NTU)	SS (mg/L)
2022-05-23	Mid-Ebb	TCE-C1	Cloudy	Moderate	9:42	7.7	Surface	1.0	1	25.0	8.2	27.0	8.3	116.4	5.3	10.6			
							Middle	3.9	2	25.0 24.8	8.2 8.1	27.0 29.9	8.2 7.3	116.1 103.6	5.2 5.6	10.2 11.2	7.7		
							withere		2	24.8	8.1	29.9	7.3	103.6	5.6	11.2		6.8	11.2
							Bottom	6.7	1	24.6	8.1	32.0	6.8	97.6	9.2	11.9	6.8		
		TCE-C2	Cloudy	Moderate	7:35	13.4	Surface	1.0	2	24.6 25.1	8.1 8.1	32.0 25.0	6.8 7.9	97.9 110.4	2.6	11.6 5.6			
		TCE-C2	Cloudy	woderate	7.55	13.4	Surface	1.0	2	25.1	8.1	25.1	7.9	110.4	2.5	5.6	7.4		
							Middle	6.7	1	24.8	8.0	28.7	6.8	96.8	2.6	6.2	7.4	2.7	6.4
							Bottom	12.4	2	24.8 24.6	8.0 8.0	28.7 31.3	6.8 6.4	96.7 91.4	2.6 3.0	5.9 7.8		_	-
							bottom	12,4	2	24.6	8.0	31.3	6.4	91.4	3.1	7.4	6.4		
		TCE-WQM1	Cloudy	Moderate	8:50	8.1	Surface	1.0	1	25.1	8.2	23.8	8.8	121.4	4.9	8.3			
							Middle	4.1	2	25.1 25.1	8.2 8.2	23.8 24.6	8.7 8.0	121.2 111.0	5.0 5.9	8.8 11.0	8.4		
							winddie	4.1	2	25.1	8.2	24.6	8.0	111.0	5.9	11.0		6.5	10.5
							Bottom	7.1	1	25.0	8.1	25.6	7.5	104.6	8.5	11.7	7.5	1	
		TOT WOLD	<u>(1)</u>		0.15	7.2		10	2	25.0	8.1	25.6	7.5	104.6	8.6	12.0	7.5		
		TCE-WQM2a	Cloudy	Moderate	8:15	7.2	Surface	1.0	2	25.1 25.1	8.2	24.4	8.4	116.3 116.3	5.1 5.1	10.6			
							Middle	3.6	1	25.1	8.2	24.7	7.8	109.1	5.6	9.3	8.1	6.4	9.1
									2	25.0	8.2	24.7	7.8	108.8	5.5	9.0		0.4	5.1
							Bottom	6.2	1 2	24.8 24.8	8.0 8.0	29.5 29.5	6.5	92.7 92.6	8.5 8.6	7.4 7.9	6.5		
		TCE-WQM2b	Cloudy	Moderate	8:03	11.7	Surface	1.0	1	25.1	8.2	23.9	8.2	113.6	3.2	7.0			
									2	25.1	8.2	23.9	8.2	113.5	3.2	6.8	7.8		
							Middle	5.9	1 2	25.1 25.1	8.1 8.1	25.2 25.1	7.5	105.0 105.1	3.1 3.2	7.8 7.4		6.1	7.6
							Bottom	10.7	1	25.1	8.0	31.0	6.3	90.7	5.2 11.6	8.2		-	
									2	24.6	8.0	31.0	6.3	90.9	12.2	8.6	6.3		
		TCE-WQM3A	Cloudy	Moderate	8:27	4.1	Surface	1.0	2	25.1 25.1	8.0	26.0 26.1	6.5	91.5 91.4	6.5 6.5	9.5 9.8	6.5		
							Bottom	3.1	2	25.0	8.0	26.1	6.6	91.4 92.3	7.1	9.8		6.8	9.2
									2	25.0	8.1	26.7	6.6	92.5	7.0	8.9	6.6		
		TCE-WQM4	Cloudy	Moderate	8:38	3.1	Surface	1.0	1	25.1	8.3	23.5	8.8	121.3	5.6	9.0	8.8		
							Bottom	2.1	2	25.1 25.1	8.3 8.3	23.5 23.5	8.8 8.4	121.2 116.9	5.7 5.9	9.4 7.2		5.8	8.4
							Dottoin		2	25.1	8.3	23.5	8.4	116.7	5.9	7.8	8.4		
2022-05-23	Mid-Flood	TCE-C1	Cloudy	Moderate	11:00	8.4	Surface	1.0	1	25.0	8.2	26.1	8.5	118.7	5.4	11.0			
							Middle	4.2	2	25.0 24.7	8.2 8.1	26.1 30.3	8.5	118.7 100.6	5.4 5.1	11.3 9.1	7.7		
							windule	4.2	2	24.7	8.1	30.3	7.0	100.5	5.3	8.6		5.6	9.2
							Bottom	7.4	1	24.6	8.1	32.2	6.6	94.6	6.2	7.8	6.6	1	
		TCE-C2	Cloudy	Moderate	12:57	13.4	Surface	1.0	2	24.6 25.1	8.1 8.3	32.2 25.4	6.6 9.8	94.6 137.0	6.2 2.3	7.4 4.5			
		ICE-C2	Cloudy	Moderate	12:57	15.4	Surrace	1.0	2	25.1	8.3	25.4	9.8	137.0	2.3	4.5			
							Middle	6.7	1	24.6	8.0	31.3	6.4	91.3	4.2	4.6	8.1	5.6	4.7
								12.4	2	24.6	8.0	31.4	6.3	91.2	4.7	4.9			
							Bottom	12.4	2	24.6	8.0 8.0	32.4 32.4	6.3 6.3	91.3 91.5	10.0 10.3	5.1 4.8	6.3		
		TCE-WQM1	Cloudy	Moderate	11:43	8.2	Surface	1.0	1	25.2	8.3	23.5	9.6	133.4	5.4	8.8			
									2	25.2	8.3	23.5	9.6	133.2	5.3	9.2	9.2		
							Middle	4.1	2	25.1 25.1	8.3 8.3	23.7 23.8	8.8	121.9 120.9	6.0 6.1	9.3 9.8		6.3	9.5
							Bottom	7.2	1	25.0	8.1	25.7	7.4	104.1	7.5	10.0	7.4	1	
		TOP WOR	<u> </u>		10.55			1.0	2	25.0	8.1	25.7	7.4	104.2	7.5	9.7	7.4		
		TCE-WQM2a	Cloudy	Moderate	12:15	7.4	Surface	1.0	2	25.1 25.1	8.2 8.2	24.8 24.8	8.9 8.9	124.9 124.9	3.4 3.4	8.7 9.0			
							Middle	3.7	1	25.0	8.2	25.2	8.3	115.5	4.9	7.4	8.6	4.7	7.8
									2	25.0	8.2	25.2	8.2	115.1	4.9	7.7		4./	/.8
							Bottom	6.4	1	24.9 24.9	8.1 8.1	28.0 27.9	7.0 7.0	98.8 99.0	5.6 5.6	6.7 7.0	7.0		
		TCE-WQM2b	Cloudy	Moderate	12:29	11.8	Surface	1.0	1	24.9	8.1	27.9	8.5	99.0	3.4	5.7			
		~ * *							2	25.1	8.2	25.1	8.5	118.7	3.4	6.1	7.4		
							Middle	5.9	1 2	24.8 24.8	8.0 8.0	29.1 29.1	6.2	88.8 88.8	5.4 5.6	6.5 6.1		6.4	6.3
							Bottom	10.8	2	24.8	8.0	29.1 31.3	6.2	88.8	5.6	6.1		1	
									2	24.6	8.0	31.3	6.2	89.0	10.4	6.8	6.2		
		TCE-WQM3A	Cloudy	Moderate	12:07	4.6	Surface	1.0	1	25.0	8.1	25.3	7.4	103.1	8.3	9.9	7.4		
							Bottom	3.6	2	25.0 25.0	8.1 8.0	25.2 27.2	7.4 6.5	103.5 91.7	8.6 6.3	10.0 8.5		7.5	9.3
									2	25.0	8.0	27.1	6.8	95.6	6.6	8.9	6.6		
		TCE-WQM4	Cloudy	Moderate	11:54	3.6	Surface	1.0	1	25.1	8.3	24.3	8.8	122.1	3.9	11.3	8.8		
				1					2	25.1	8.2	24.3	8.8	122.1	3.9	11.6		4.3	11.8
							Bottom	2.6	1	25.1	8.2	24.4	8.3	115.8	4.6	12.0	8.3		

			XAZ-ath-m			Watan Danth		Compliant doubt		Water		Calinita	Dissolved	DO Saturation	Turbidity	Suspended Solids		Depth-averaged	
Date	Tide	Station	Weather Condition	Sea Condition	Sampling Time	Water Depth (m)	Water Level	Sampling depth (m)	Replicate	Temperature (°C)	pH	Salinity (ppt)	Oxygen (DO) (mg/L)	(%)	(NTU)	(SS) (mg/L)	DO (mg/L)	Turbidity (NTU)	SS (mg/L)
2022-05-25	Mid-Ebb	TCE-C1	Cloudy	Moderate	11:01	8.3	Surface	1.0	1	24.8	8.1	26.7	6.7	93.7	5.7	4.0			
							Middle	4.2	2	24.8 24.6	8.1 8.1	26.7 28.6	6.7	93.6 89.9	6.2 7.1	4.4 3.6	6.5		
							Middle	4.2	2	24.6	8.1	28.6	6.4	89.8	7.0	3.6		8.6	3.7
							Bottom	7.3	1	24.5	8.1	29.2	6.3	89.6	12.9	3.4	6.3	1	
		TCE-C2				13.4		1.0	2	24.5	8.1	29.2	6.3	89.6 87.3	13.0	3.1	0.5		
		TCE-C2	Rainy	Moderate	9:02	13.4	Surface	1.0	2	24.7	8.0 8.0	25.0 25.0	6.3	87.3 87.2	1.8	5.1			
							Middle	6.7	1	24.5	8.0	26.7	6.2	86.6	1.3	6.5	6.2		
									2	24.5	8.0	26.7	6.2	86.5	1.3	6.7		2.3	6.4
							Bottom	12.4	1	24.4	8.0	28.3	5.8	81.8	3.5	7.4	5.8		
		TCE-WQM1	Rainy	Moderate	10:24	8.6	Surface	1.0	2	24.4 25.0	8.0 8.1	28.3 24.5	5.8	81.7 92.2	3.8 3.5	7.6			
		TCL-WQMI	Ranny	woderate	10.24	0.0	Jurrace	1.0	2	24.9	8.1	24.6	6.6	92.1	3.6	3.6			
							Middle	4.3	1	24.8	8.1	25.1	6.5	90.6	5.6	4.3	6.6	5.9	4.5
									2	24.8	8.1	25.1 25.5	6.5	90.5	5.8	4.7			4.5
							Bottom	7.6	2	25.0 25.1	8.1 8.1	25.5	6.5	91.6 92.0	8.5 8.4	5.4	6.6		
		TCE-WQM2a	Rainy	Moderate	9:49	7.5	Surface	1.0	1	24.7	8.1	25.4	6.2	86.3	2.7	3.8			
		-	,						2	24.7	8.1	25.4	6.2	86.3	2.7	3.5	6.2		
							Middle	3.8	1	24.7	8.1	25.7	6.1	85.5	2.9	5.2	0.2	4.0	4.9
							Bottom	6.5	2	24.7 24.6	8.1 8.1	25.7 26.4	6.1	85.4 84.7	3.0	4.8 6.1		4	
							bottom	0.5	2	24.6	8.1	26.4	6.1	84.7	6.5	5.8	6.1		
		TCE-WQM2b	Rainy	Moderate	9:35	12.6	Surface	1.0	1	25.0	8.2	20.8	7.4	100.5	2.3	4.4			
									2	25.0	8.2	20.8	7.4	100.2	2.6	3.5	6.7		
							Middle	6.3	1	24.6	8.0 8.0	25.6 25.6	6.0	84.0 84.0	8.3 8.8	5.7 7.5		7.9	9.0
							Bottom	11.6	1	24.6 24.6	8.0	25.5	6.1	84.8	12.8	9.9		-	
							Dottoin	11.0	2	24.6	8.0	25.5	6.1	84.9	12.6	23.2	6.1		
		TCE-WQM3A	Rainy	Moderate	10:01	4.5	Surface	1.0	1	24.8	8.0	22.2	5.9	80.8	6.7	5.6	5.9		
									2	24.8	8.0	23.7	5.9	80.8	6.9	5.2	5.5	10.5	5.0
							Bottom	3.5	1	24.7 24.8	8.0 8.0	25.6 25.5	5.8 5.8	81.1 81.3	14.9 13.5	4.6	5.8		
		TCE-WQM4	Rainy	Moderate	10:11	3.4	Surface	1.0	1	24.8	8.1	20.0	6.5	89.7	5.4	5.4			
		-	,						2	24.8	8.1	24.5	6.5	89.7	5.8	5.0	6.5	7.2	6.1
							Bottom	2.4	1	24.8	8.1	24.7	6.5	89.8	8.8	7.1	6.5	7.2	0.1
2022-05-25	Mid-Flood	TCE-C1	Cloudy	Moderate	13:50	8.2	Surface	1.0	2	24.8 24.8	8.1 8.1	24.7 26.6	6.5	89.8 94.6	8.9 2.7	6.8 4.7			
2022-03-23	Mid-Flood	ici-ci	Cloudy	woderate	15.50	0.2	Junace	1.0	2	24.8	8.1	26.6	6.7	94.5	2.7	4.7			
							Middle	4.1	1	24.5	8.1	29.1	6.3	89.4	9.4	4.1	6.5	7.2	4.2
									2	24.5	8.1	29.1	6.3	89.3	9.8	4.4		7.2	4.2
							Bottom	7.2	1	24.5 24.5	8.1 8.1	29.2 29.2	6.3	89.4 89.5	9.6 9.1	3.9 3.7	6.3		
		TCE-C2	Rainy	Moderate	16:05	13.5	Surface	1.0	1	24.5	8.1	29.2	6.5	90.5	2.7	4.2			
									2	25.0	8.1	25.4	6.5	90.4	2.7	4.0	6.1		
							Middle	6.8	1	24.4	8.1	29.2	5.8	82.3	8.6	3.7	0.1	7.1	3.5
								12.5	2	24.4 24.3	8.1 8.1	29.2 30.0	5.8 5.8	82.3 82.1	8.6 10.0	3.3		4	
							Bottom	12.5	2	24.3	8.1	30.0	5.8	82.2	10.0	2.7 3.0	5.8		
		TCE-WQM1	Cloudy	Moderate	14:38	9.0	Surface	1.0	1	25.1	8.1	24.4	7.0	96.9	3.1	2.9		1	1
ļ			-						2	25.1	8.1	24.5	7.0	96.9	3.2	2.8	6.8		
							Middle	4.5	2	24.9 24.9	8.1 8.1	24.7 24.7	6.6	91.7 91.6	4.1 4.1	3.4 3.9	2.0	5.3	3.6
							Bottom	8.0	1	24.9	8.1	24.7	6.6	91.6	4.1 8.7	3.9		-	
ļ									2	24.9	8.1	24.8	6.6	91.5	8.7	4.0	6.6		
		TCE-WQM2a	Rainy	Moderate	15:19	7.1	Surface	1.0	1	24.8	8.1	25.5	6.2	86.3	3.4	3.5			
ļ							Malu	2.5	2	24.8	8.1	25.5	6.2	86.3	3.4	3.3	6.1		
							Middle	3.6	2	24.7 24.7	8.1	25.9 25.9	6.1	84.9 84.9	4.5 4.5	3.8 4.2		4.2	4.2
							Bottom	6.1	1	24.7	8.1	26.0	6.2	85.9	4.5	4.2	6.2	1	
									2	24.7	8.1	26.0	6.2	86.1	4.7	5.2	b.2		
		TCE-WQM2b	Rainy	Moderate	15:31	11.0	Surface	1.0	1	25.3	8.1	24.1	6.8	94.5	2.1	5.3			
ļ							Middle	5.5	2	25.3 24.8	8.1 8.1	24.1 26.2	6.8 6.1	94.4 85.6	2.3 10.6	5.0	6.4		
ļ							windule	5.5	2	24.8	8.1	26.2	6.1	85.5	10.8	4.4		8.5	4.3
							Bottom	10.0	1	24.6	8.1	26.9	5.9	83.0	12.6	3.1	5.9	1	
ļ									2	24.6	8.1	26.9	6.0	83.3	12.8	3.4	5.5		
		TCE-WQM3A	Rainy	Moderate	15:06	4.5	Surface	1.0	2	25.3 25.3	8.1 8.1	24.2 24.2	6.1	85.3 85.3	4.7	3.3 3.7	6.1		
1							Bottom	3.5	1	25.3	8.1	24.2	6.1	85.3 79.8	4.8	3.7		8.1	4.0
							Dottom		2	24.7	8.1	25.5	5.7	79.9	11.4	4.4	5.7		
		TCE-WQM4	Cloudy	Moderate	14:51	3.4	Surface	1.0	1	25.1	8.1	24.8	6.4	88.9	3.3	3.6	6.4		
		TCE-WQM4	Cloudy	Moderate	14:51	3.4	Bottom	2.4	2	25.1 25.1 24.8	8.1 8.1 8.1	24.8 24.8 25.8	6.4 6.4 6.2	88.9 88.9 86.4	3.3 3.3 5.4	3.6 3.5 3.1	6.4	4.3	3.3

			X47 - 41					6 H 1 A		Water			Dissolved	DO Saturation	Turbidity	Suspended Solids		Depth-averaged	
Date	Tide	Station	Weather Condition	Sea Condition	Sampling Time	Water Depth (m)	Water Level	Sampling depth (m)	Replicate	Temperature (°C)	pН	Salinity (ppt)	Oxygen (DO) (mg/L)	(%)	(NTU)	(SS) (mg/L)	DO (mg/L)	Turbidity (NTU)	SS (mg/L)
2022-05-27	Mid-Ebb	TCE-C1	Rainy	Moderate	13:07	10.0	Surface	1.0	1	25.8	8.0	16.3	7.4	98.9	3.3	5.3			
							Middle	5.0	2	25.8 25.8	8.0 8.0	15.6 21.5	7.4 7.1	98.6 98.0	3.3 4.6	4.9 4.6	7.2		
							withdute		2	25.9	8.0	21.5	7.0	97.9	4.8	4.7		4.3	4.7
							Bottom	9.0	1	25.9	8.0	24.6	6.9	97.9	5.0	4.3	6.9	1	
		TCE-C2	Rainy	Moderate	11:10	11.6	Surface	1.0	2	26.0	8.0 7.9	26.2 17.5	6.8 7.1	99.1 96.2	5.0	4.1 3.8			
		ICE-C2	Rainy	wouerate	11.10	11.0	Surrace	1.0	2	25.8	7.9	17.5	7.1	95.9	2.9	3.7	6.8		
							Middle	5.8	1	25.8	7.8	22.4	6.5	90.7	3.0	3.1	6.8	3.4	3.2
							Bottom	10.6	2	25.8 25.8	7.8 7.8	22.4 22.3	6.5 6.5	90.7 91.2	3.1 4.3	3.4 2.5		-	
							bottom	10.6	2	25.9	7.8	22.3	6.6	91.2	4.5	2.5	6.6		
		TCE-WQM1	Rainy	Moderate	12:29	8.0	Surface	1.0	1	25.9	8.0	24.9	6.3	89.1	3.0	4.7			
								1.0	2	25.9	8.0	24.9	6.3	89.1	3.0	5.1	6.3		
							Middle	4.0	2	25.9 25.9	8.0 8.0	25.2	6.3 6.3	89.3 89.4	4.0	4.6 4.1		4.3	4.1
							Bottom	7.0	1	25.9	8.0	25.3	6.3	90.0	5.8	3.1	6.4	-	
									2	25.9	8.0	25.2	6.4	90.4	5.7	2.8	6.4		
		TCE-WQM2a	Rainy	Moderate	11:57	6.2	Surface	1.0	2	25.9	8.0	25.0	6.3	89.6 89.6	3.0	3.9			
							Middle	3.1	1	25.9	8.0	25.3	6.3	89.8	4.2	3.4	6.3	4.3	3.5
									2	25.9	8.0	25.3	6.3	89.8	4.2	3.7		4.3	3.5
							Bottom	5.2	1	25.9	8.0	25.4	6.4	90.1	5.7	2.8	6.5		
		TCE-WQM2b	Rainy	Moderate	11:42	10.2	Surface	1.0	2	25.9 25.9	8.0 7.9	25.4 17.8	6.6	93.6 93.7	5.7	3.1 4.3		-	
									2	25.9	7.9	17.9	6.9	93.7	2.2	4.0	6.8		
							Middle	5.1	1	25.9	7.9	20.5	6.8	94.0	4.0	3.7	0.8	3.4	3.6
							Bottom	9.2	2	25.9	7.9 7.9	20.7 21.9	6.8	94.2 95.1	4.0	3.4 3.2		-	
							bottom	9.2	2	25.9	7.9	21.9	6.9	95.5	4.1	3.0	6.9		
		TCE-WQM3A	Rainy	Moderate	12:08	4.0	Surface	1.0	1	25.9	8.0	24.9	6.2	88.4	4.0	3.4	6.2		
									2	25.9	8.0	24.9	6.2	88.5	4.1	3.5	0.2	4.9	3.6
							Bottom	3.0	2	25.9 25.9	8.0 8.0	25.3 25.2	6.3 6.3	89.4 89.4	5.8 5.7	3.6 3.9	6.3		
		TCE-WQM4	Rainy	Moderate	12:18	3.8	Surface	1.0	1	25.9	8.0	24.6	6.3	89.2	3.5	4.2	6.3		
									2	25.9	8.0	24.6	6.3	89.4	3.5	3.9	6.3	3.9	3.7
							Bottom	2.8	2	25.9	8.0	24.6 24.5	6.4	89.7 89.9	4.3	3.1 3.5	6.4		
2022-05-27	Mid-Flood	TCE-C1	Rainy	Moderate	15:51	10.2	Surface	1.0	1	25.8	8.0	11.3	7.6	99.8	3.1	2.7			
									2	25.7	8.0	11.3	7.6	99.5	3.1	3.0	7.4		
							Middle	5.1	1	25.5	8.0	18.3	7.2	98.1	4.2	4.0	7.4	4.1	3.7
							Bottom	9.2	2	25.5 25.4	8.0 8.0	18.5 29.6	7.2	97.7 95.0	4.2 5.1	3.6 4.7		-	
							Bottom		2	25.5	8.0	29.4	6.9	99.3	5.1	4.4	6.7		
		TCE-C2	Rainy	Moderate	17:36	12.2	Surface	1.0	1	25.7	8.0	19.9	6.8	92.7	3.1	3.8			
							Middle	6.1	2	25.7 25.8	8.0	20.4 23.3	6.7	92.6 92.8	3.2 4.1	3.6 3.2	6.7		
							winddie	0.1	2	25.9	8.0	23.3	6.6	92.8	4.1	2.8		4.2	3.0
							Bottom	11.2	1	26.1	8.0	23.1	6.7	93.9	5.3	2.2	6.7	1	
		TOT 1100 (1						1.0	2	26.2	8.0	22.9	6.7	94.3	5.2	2.4	0.7		
		TCE-WQM1	Rainy	Moderate	16:32	6.4	Surface	1.0	2	25.9 25.9	8.0 8.0	11.2 11.4	7.6 7.5	99.1 98.9	4.2 4.2	4.8 4.4			
							Middle	3.2	1	25.9	8.0	18.6	7.2	98.2	5.1	3.5	7.4	5.1	3.7
									2	25.9	8.0	18.7	7.2	98.0	5.0	3.8		5.1	3.7
							Bottom	5.4	2	26.0	8.0 8.0	24.7 24.6	6.8	96.8 97.9	6.1 6.2	2.7	6.8		
		TCE-WQM2a	Rainy	Moderate	17:02	6.2	Surface	1.0	1	25.8	8.0	24.0	6.7	93.4	3.6	4.5			1
			-						2	25.8	8.0	21.7	6.7	93.4	3.6	4.3	6.7		
							Middle	3.1	1	25.8	8.0	22.3	6.6	92.4 92.2	4.6	4.0 3.7		4.7	3.9
							Bottom	5.2	2	25.8 25.8	8.0	22.4 23.3	6.6	92.2	4.5	3.7		-	
							Dottom		2	25.8	8.0	23.3	6.6	94.3	5.8	3.1	6.6		
		TCE-WQM2b	Rainy	Moderate	17:13	9.0	Surface	1.0	1	25.8	8.0	16.3	7.1	95.8	5.1	2.7			
							Middle	4.5	2	25.8	8.0 8.0	16.4	7.1	95.2	5.1	2.4	6.8		
							winddie	4.3	2	25.7	8.0	21.6	6.6	91.0 91.1	6.4	3.1		6.2	3.0
							Bottom	8.0	1	25.2	8.0	29.1	6.3	90.0	7.0	3.3	6.3	1	
		TOT WORK	n :		1/	2.2		1.2	2	25.3	8.0	29.0	6.3	91.0	7.0	3.5			
		TCE-WQM3A	Rainy	Moderate	16:54	3.8	Surface	1.0	2	25.9 25.9	8.0 8.0	22.9 22.8	6.7	94.3 94.3	4.2	3.3 3.1	6.7		
							Bottom	2.8	1	25.9	8.0	22.6	6.7	94.3	5.2	4.8	6.7	4.7	3.9
		1 1															0./	1	1
									2	25.9	8.0	22.6	6.7	94.4	5.1	4.4			
		TCE-WQM4	Rainy	Moderate	16:44	4.0	Surface	1.0	1	26.0	8.0	22.6	6.7	94.1	5.8	4.4	6.6		
		TCE-WQM4	Rainy	Moderate	16:44	4.0	Surface Bottom	1.0										6.4	3.7

										Water		0.11.11	Dissolved	DO Saturation	Turbidity	Suspended Solids		Depth-averaged	
Date	Tide	Station	Weather Condition	Sea Condition	Sampling Time	Water Depth (m)	Water Level	Sampling depth (m)	Replicate	Temperature (°C)	pH	Salinity (ppt)	Oxygen (DO) (mg/L)	(%)	(NTU)	(SS) (mg/L)	DO (mg/L)	Turbidity (NTU)	SS (mg/L)
2022-05-30	Mid-Ebb	TCE-C1	Fine	Moderate	11:24	9.5	Surface	1.0	1	26.6	8.1	16.5	6.7	92.2	2.9	2.6			
							Middle	4.8	2	26.7 24.7	8.1 8.1	16.6 29.3	6.8 5.9	92.7 84.1	3.0 8.8	2.3 2.8	6.3		
							windule	4.0	2	24.7	8.1	29.3	5.9	83.9	8.8	3.1		7.8	2.9
							Bottom	8.5	1	25.0	8.0	30.0	6.0	85.7	11.6	3.3	6.0	1	
					10.1.(10.0		1.0	2	25.1	8.0	29.9	6.0	86.1	11.6	3.5	0.0		
		TCE-C2	Fine	Moderate	13:16	10.8	Surface	1.0	2	26.6 26.6	8.0 8.0	17.8 17.8	6.8	93.1 92.8	3.5	3.1 2.8			
							Middle	5.4	1	25.8	8.0	19.8	6.1	83.9	7.1	3.3	6.4		
									2	25.7	8.0	19.9	6.1	83.8	7.2	3.5		6.7	3.4
							Bottom	9.8	1	25.8	8.0	25.9	6.0	84.6	9.5	3.6	6.0		
		TCE-WQM1	Fine	Moderate	12:10	8.6	Surface	1.0	2	26.0 26.5	8.0 8.0	25.8 17.4	6.0	85.1 89.7	9.3 4.8	3.9 2.8			
		ICE-WQMI	rine	woderate	12.10	0.0	Junace	1.0	2	26.4	8.0	17.4	6.5	89.5	4.0	3.0			
							Middle	4.3	1	26.1	8.0	18.8	6.1	83.3	9.0	3.2	6.3	7.0	3.3
									2	26.0	8.0	18.8	6.1	83.1	9.1	3.4		,	5.5
							Bottom	7.6	1 2	26.2 26.2	8.0 8.0	21.0 21.0	6.0	83.3 83.6	7.2 7.1	3.5 3.8	6.0		
		TCE-WQM2a	Fine	Moderate	12:42	7.0	Surface	1.0	1	26.2	8.0	18.5	6.6	91.8	3.0	3.6			
									2	26.7	8.0	18.5	6.6	91.8	3.0	3.2	6.6		
							Middle	3.5	1	26.7	8.0	18.8	6.6	91.3	7.2	4.4	0.0	6.9	4.1
							Bottom	6.0	2	26.7 26.5	8.0	18.8	6.6	91.1 90.6	7.1 10.7	4.1			
							Bottom	6.0	2	26.5	8.0	19.5	6.5	90.6	10.7	4.7	6.5		
		TCE-WQM2b	Fine	Moderate	12:55	9.6	Surface	1.0	1	26.4	8.0	17.2	6.4	87.2	3.1	4.8			
		-							2	26.3	8.0	17.2	6.4	87.6	3.3	4.6	6.2		
							Middle	4.8	1	26.1	8.0	18.5	6.1	83.4	5.0	4.1	0.2	4.8	4.1
							Bottom	8.6	2	26.1 26.1	8.0	18.5 19.1	6.1	83.5 83.8	5.1 6.1	4.3 3.5		-	
							bottom	8.0	2	26.1	8.0	19.1	6.1	84.1	6.1	3.1	6.1		
		TCE-WQM3A	Fine	Moderate	12:31	4.6	Surface	1.0	1	26.8	8.0	18.5	6.4	88.0	4.5	2.8	6.3		
									2	26.8	8.0	18.5	6.3	87.9	4.4	2.9	0.3	5.1	3.6
							Bottom	3.6	1	26.7	8.0	18.5	6.3	86.7	5.6	4.1	6.3		
		TCE-WQM4	Fine	Moderate	12:21	4.0	Surface	1.0	2	26.7 26.8	8.0	18.6	6.2	86.4 98.2	5.7	4.4			
		I CL-WQM4	The	woderate	12.21	4.0	Jurrace	1.0	2	26.8	8.0	17.9	7.0	96.9	6.0	2.3	7.1		
							Bottom	3.0	1	26.7	8.0	18.1	6.7	93.1	9.0	2.8	6.7	7.5	2.5
									2	26.8	8.0	18.1	6.7	93.2	9.0	2.7	6.7		
2022-05-30	Mid-Flood	TCE-C1	Fine	Moderate	6:51	10.0	Surface	1.0	1	26.6	8.1	14.7	6.8	92.1	3.3	3.8			
							Middle	5.0	1	26.7 24.8	8.1 8.1	14.7 28.8	6.8	91.7 84.4	3.5 8.2	4.2 3.2	6.4		
							Middle	0.0	2	24.7	8.1	28.8	5.9	84.1	8.2	3.4		8.1	3.4
							Bottom	9.0	1	24.6	8.0	30.2	5.9	84.6	12.7	2.6	5.9		
								1.0	2	24.6	8.0	30.1	5.9	84.8	12.6	3.0			
		TCE-C2	Fine	Moderate	4:38	11.3	Surface	1.0	1	26.7 26.7	8.0 8.0	14.2 14.2	6.9 6.8	92.7 92.2	4.5 4.4	4.3 4.6			
							Middle	5.7	1	24.7	8.0	28.1	6.0	84.7	7.4	3.9	6.4	8.2	3.8
									2	24.7	8.0	30.1	5.9	84.6	7.4	3.5		8.2	3.8
							Bottom	10.3	1	24.8	8.0	30.2	6.0	85.2	12.9	3.3	6.0		
		TCE-WQM1	Fine	Moderate	5:53	8.9	Surface	1.0	2	24.9 26.5	8.0 8.0	30.2 17.4	6.0	85.5 86.7	12.8 5.0	3.0 3.9			
		ICE-WQMI	rine	woderate	5.55	0.9	Juliace	1.0	2	26.5	8.0	17.4	6.3	86.5	5.1	3.5			
							Middle	4.5	1	26.3	8.0	17.9	6.2	84.6	8.8	3.3	6.2	8.0	3.2
									2	26.3	8.0	17.9	6.2	84.4	8.7	3.0		8.0	3.2
							Bottom	7.9	1	26.3 26.3	8.0 8.0	20.0 20.0	6.1 6.2	85.1 85.6	10.2	2.7 2.9	6.2		
		TCE-WQM2a	Fine	Moderate	5:17	7.6	Surface	1.0	2	26.3	8.0	20.0	6.2	85.6	2.6	2.9			1
									2	26.1	7.9	18.4	6.2	84.5	2.6	2.6	6.0		
							Middle	3.8	1	25.4	7.9	23.0	5.8	80.3	7.3	2.9	6.0	6.2	3.1
									2	25.3	7.9	23.1	5.8	80.1	7.3	3.1			
							Bottom	6.6	1	25.3 25.3	7.9 7.9	26.3 26.2	5.7	80.1 80.2	8.9 8.8	3.8 3.6	5.7		
		TCE-WQM2b	Fine	Moderate	5:03	10.2	Surface	1.0	1	25.3	7.9	18.5	6.2	85.5	2.3	3.4			
				1					2	26.1	7.9	18.5	6.2	85.2	2.4	3.2	6.1		
							Middle	5.1	1	25.9	7.9	20.0	6.0	82.9	4.4	2.7	0.1	4.0	2.7
							Bottom	9.2	2	25.9 25.7	7.9 7.9	20.1 26.9	6.1 5.9	83.9 84.4	4.5 5.3	2.4 2.3		-	
							Dottom	9.2	2	25.7	7.9	26.9	5.9	84.4	5.3	2.3	5.9		
		TCE-WQM3A	Fine	Moderate	5:28	4.8	Surface	1.0	1	26.2	7.9	18.2	6.0	82.1	3.1	3.4	6.0		
									2	26.2	7.9	18.3	6.0	82.0	3.2	3.8	0.0	3.4	3.2
							Bottom	3.8	1	26.2	7.9	18.6	6.0	81.6	3.7	2.8	6.0		
		TCE-WQM4	Fine	Moderate	5:40	4.2	Surface	1.0	2	26.2 26.6	7.9 8.0	18.6	6.0	81.7 88.6	3.7	2.8 4.7			
		101-110/14	1110	woderate	5.40	7.4	Junace		2	26.6	7.9	17.6	6.4	88.2	2.9	4.4	6.4	3.8	4.2
	1	1		1	1													- 3.8	4.2
							Bottom	3.2	1	26.4 26.4	8.0 8.0	18.0 18.0	6.2	85.5 85.3	4.7	3.7 3.8	6.2		

Annex G4

Event and Action Plan for Water Quality

Event			Action	
Event	ЕТ	IEC	ER	Contractor
Action level exceedance for	1. Inform IEC, Contractor and ER;	1. Discuss with ET, ER and	1. Discuss with IEC, ET and	1. Identify source(s) of impact;
one sampling day	2. Check monitoring data, all plant, equipment and	Contractor on the implemented mitigation measures;	Contractor on the implemented mitigation measures;	2. Inform the ER and confirm notification of the non-compliance in writing;
	Contractor's working methods;	2. Review proposals on remedial	2. Make agreement on the remedial	Rectify unacceptable practice;
	and	measures submitted by Contractor	measures to be implemented;	4. Check all plant and equipment;
	3. Discuss remedial measures	and advise the ER accordingly;	3. Supervise the implementation of	5. Consider changes of working methods;
	with IEC and Contractor and ER.	and 3. Review and advise the ET and ER	agreed remedial measures.	6. Discuss with ER, ET and IEC and purpose remedial measures to IEC and ER; and
		on the effectiveness of the implemented mitigation measures.		7. Implement the agreed mitigation measures.
Action level exceedance for more than one consecutive sampling days	 Repeat in-situ measurement on next day of exceedance to confirm findings; 	 Discuss with ET, Contractor and ER on the implemented mitigation measures; 	 Discuss with ET, IEC and Contractor on the proposed mitigation measures; 	 Identify source(s) of impact; Inform the ER and confirm notification of the non-compliance in writing;
	2. Inform IEC, contractor and ER;	2. Review the proposed remedial	2. Make agreement on the remedial	3. Rectify unacceptable practice;
	 Check monitoring data, all plant, equipment and Contractor's working methods; 	measures submitted by Contractor and advise the ER accordingly;	0	
	 Discuss remedial measures with IEC, contractor and ER Ensure remedial measures are 	3. Review and advise the ET and ER on the effectiveness of the implemented mitigation	the implemented remedial measures.	proposal of remedial measures to ER and IEC within 3 working days of notification; and
	implemented	measures.		6. Implement the agreed mitigation measures.

Annex G4 Event and Action Plan for Water Quality

Event			Action	
Event	ET	IEC	ER	Contractor
Limit level exceedance for one sampling day	 Repeat measurement on next day of exceedance to confirm findings; Inform IEC, contractor and ER; 	 Discuss with ET, Contractor and ER on the implemented mitigation measures; Review the proposed remedial 	 Discuss with ET, IEC and Contractor on the implemented remedial measures; Request Contractor to critically 	 Identify source(s) of impact; Inform the ER and confirm notification of the non-compliance in writing; Rectify unacceptable practice;
	 Rectify unacceptable practice; Check monitoring data, all plant, equipment and Contractor's working methods; Consider changes of working methods; Discuss mitigation measures with IEC, ER and Contractor; and Ensure the agreed remedial measures are implemented 	measures submitted by Contractor and advise the ER accordingly; and	 a. An equation to contractor to contractory review the working methods; 3. Make agreement on the remedial measures to be implemented; and 4. Discuss with ET, IEC and Contractor on the effectiveness of the implemented remedial measures. 	 Check all plant and equipment and consider changes of working methods; Discuss with ET, IEC and ER and submit proposal of additional mitigation measures to ER and IEC within 3 working days of notification; and Implement the agreed remedial measures.
Limit level exceedance for more than one consecutive sampling days	3. Discuss mitigation measures with IEC, ER and Contractor; and	 Discuss with ET, Contractor and ER on the implemented mitigation measures; Review the proposed remedial measures submitted by Contractor and advise the ER accordingly; and Review and advise the ET and ER on the effectiveness of the implemented mitigation measures. 	 Discuss with ET, IEC and Contractor on the implemented remedial measures; Request Contractor to critically review the working methods; Make agreement on the remedial measures to be implemented; Discuss with ET and IEC on the effectiveness of the implemented mitigation measures; and Consider and instruct, if necessary, the Contractor to slow down or to stop all or part of the dredging activities until no exceedance of Limit level. 	

Annex H

Preserved/Transplanted Plant Species of Conservation Importance Monitoring Annex H1

Preserved Plant Species of Conservation Importance Monitoring

Contract No.: NL/2020/02 Tung Chung New Town Extension - Salt Water Supply System Monthly Report (27 May 2022) In-situ Plant Species of Conservation Importance - Photographic Records



G01_30-R001



G01_30-R002





G01_30-R003


Page 1 of 7

G01_30-R004

Contract No.: NL/2020/02 Tung Chung New Town Extension - Salt Water Supply System Monthly Report (27 May 2022) In-situ Plant Species of Conservation Importance - Photographic Records



G01_30-R005



G01_39-R01_Inaccessible



G01_39-R02_Inaccessible



G01_81-RT-01

Contract No.: NL/2020/02 Tung Chung New Town Extension - Salt Water Supply System Monthly Report (27 May 2022) In-situ Plant Species of Conservation Importance - Photographic Records




G01_81-RT-02 (T1535)



G02_29-R007





Page 3 of 7

G03_44-R014



G03_44-R015



G03_44-R017





G04_21-R03

G04_45-R011



G04_83_84_85-R04 (T1788)



G04_83_84_85-R05 (T1572)





G04_83_84_85-R06

Page 5 of 7

G04_83_84_85-R07



G04_83_84_85-R08



G04_83_84_85-R09





G04_83_84_85-R010

G04_83_84_85-R011



G05_9-R04



G05_67-R008





G06-66-R009

Drawing no.	Tree group no.	Tree No.	Botanical Name	Chinese Name	nese Name			Amenity Value	Form	Health	Structural Condition	Conservation Status	Recommendation in Detailed Preservation and/or Translocation Plan for Plant Species of Conservation	Justification	Remarks
					Height (m)	DBH (mm)	Spread (m)		(Good/ Fair/ Poor				Importance for Tung Chung East (Retain/ Transplant/ Fell)		
1	G01/39	R01	Gmelina chinensis	石梓	-	-	-	-	-	-	-	Yes	Retain	-	On Slope, Inaccessible
		R02	Gmelina chinensis	石梓	-	-	-	-	-	-	-	Yes	Retain	-	On Slope, Inaccessible
	G06/59	R018	Gmelina chinensis	石梓	-	-	-	-	-	-	-	Yes	Retain	-	Missing
	G03/61	R019	Gmelina chinensis	石梓	-	-	-	-	-	-	-	Yes	Retain	-	Missing
	G05/62	RT06	Gmelina chinensis	石梓	-	-	-	-	-	-	-	Yes	Transplant	Direct conflict with proposed works	Missing
	G01/81	RT-01	Gmelina chinensis	石梓	5	160	3	Good	Poor	Fair	Fair	Yes	Retain	-	On slope, Strangled by Epiphytes
	001/81	RT-02 (T1535)	Gmelina chinensis	石梓	8	110	3	Good	Poor	Fair	Fair	Yes	Retain	-	On slope, Co-dominant Branches, Strangled by Epiphytes.
	G02/82	RT03	Gmelina chinensis	石梓	-	-	-	-	-	-	-	Yes	Transplant	Direct conflict with proposed works	Missing
60507694/C2/1721		R04 (T1788)	Gmelina chinensis	石梓	9	260	8	Good	Poor	Fair	Fair	Yes	Retain	-	On slope, Multiple Trunks
		R05 (T1572)	Gmelina chinensis	石梓	8	120	5	Good	Poor	Fair	Fair	Yes	Retain	-	On slope
		R05	Gmelina chinensis	石梓	-	-	-	-	-	-	-	Yes	Retain	-	Missing
		R06	Gmelina chinensis	石梓	5	100	3	Good	Fair	Fair	Fair	Yes	Retain	-	On slope
	G04/83/84/85	R07	Gmelina chinensis	石梓	8	166	5	Good	Poor	Fair	Fair	Yes	Retain	-	On slope, Co-dominant Trunks
		R08	Gmelina chinensis	石梓	7	160	5	Good	Poor	Fair	Fair	Yes	Retain	-	On slope, Broken Leader, Epicormics, Imbalanced Crown
		R09	Gmelina chinensis	石梓	5	140	4	Good	Poor	Fair	Fair	Yes	Retain	-	On slope, Broken Leader wih Epiphyte, Broken Leader with Epicormics
		R010	Gmelina chinensis	石梓	8	110	3	Good	Poor	Fair	Fair	Yes	Retain	-	On slope, Broken Leader with Epicormics
		R011	Gmelina chinensis	石梓	9	130	4	Good	Poor	Fair	Poor	Yes	Retain	-	On slope, Multiple Branches, Leaning without Self- correction
60507694/C2/1722	G04/21	R03	Gmelina chinensis	石梓	5	120	2	Good	Fair	Fair	Fair	Yes	Retain	-	Undersized, On Slope
00307094/C2/1722	G05/9	R04	Gmelina chinensis	石梓	5	100	2	Good	Fair	Fair	Fair	Yes	Retain	-	On Slope
	G01/30	R001	Gmelina chinensis	石梓	7	110	2	Good	Poor	Fair	Fair	Yes	Retain	-	On Slope
		R002	Gmelina chinensis	石梓	8	120	5	Good	Poor	Fair	Fair	Yes	Retain	-	On slope, Co-dominant Branches, Root Flare was Partially Buried, Dead Stub
		R003	Gmelina chinensis	石梓	5	140	2	Good	Poor	Fair	Fair	Yes	Retain	-	On slope, Bulge at Trunk, Root Flare was Partially Buried, Climber
		R004	Aquilaria sinensis	土沉香	10	150	3	Good	Fair	Fair	Fair	Yes	Retain	-	On slope
		R005	Aquilaria sinensis	土沉香	8	130	3	Good	Fair	Fair	Fair	Yes	Retain	-	On slope
		R006	Aquilaria sinensis	土沉香	-	-	-	-	-	-	-	Yes	Retain	-	Missing
	G02/29	R007	Gmelina chinensis	石梓	10	170	5	Good	Poor	Fair	Fair	Yes	Retain	-	On slope, Co-dominant Branches with Included Bark, Crossed Branches
	002/29	R013	Gmelina chinensis	石梓	8	150	7	Good	Poor	Fair	Fair	Yes	Retain	-	On slope, Co-dominant Branches, Epicormics at Branch, Broken Leader with Epiphyte
60507694/C2/1732		R014	Gmelina chinensis	石梓	7	160	5	Good	Poor	Fair	Fair	Yes	Retain	-	On slope, Co-dominant Branches
	002/44	R015	Gmelina chinensis	石梓	6	110	2	Good	Poor	Poor	Fair	Yes	Retain	-	On slope, Broken Leader, Epiphytes
	G03/44 G04/45	R016	Gmelina chinensis	石梓	-	-	-	-	-	-	-	Yes	Retain	-	Missing
		R017	Gmelina chinensis	石梓	8	130	4	Good	Poor	Fair	Fair	Yes	Retain	-	On slope, Broken Leader with Epicormics
		R010	Gmelina chinensis	石梓	-	-	-	-	-	-	-	Yes	Retain	-	Missing
		R011	Gmelina chinensis	石梓	8	140	7	Good	Poor	Fair	Fair	Yes	Retain	-	On slope, Co-dominant Branches
		R012	Gmelina chinensis	石梓	-	-	-	-	-	-	-	Yes	Retain	-	Missing
	G05/67	R008	Gmelina chinensis	石梓	6	120	4	Good	Fair	Fair	Fair	Yes	Retain	-	On slope
	G06/66	R009	Gmelina chinensis	石梓	7	120	5	Good	Poor	Fair	Fair	Yes	Retain	-	On slope, Epicormic at Broken Stump

Annex H2

Transplanted Plant Species of Conservation Importance Monitoring





Inspection date: 11 May 2022



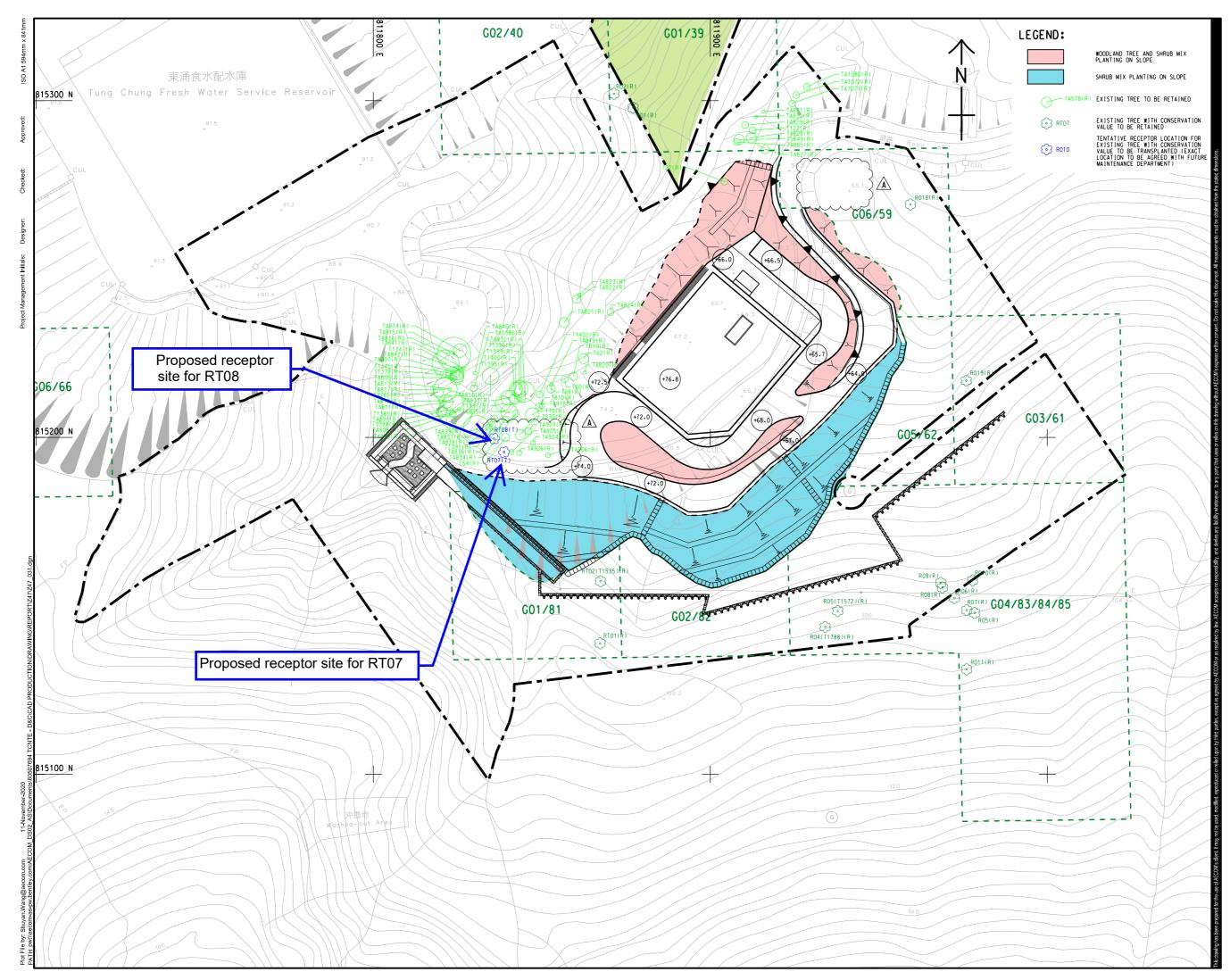














PROJECT

TUNG CHUNG NEW TOWN EXTENSION (EAST) -DESIGN AND CONSTRUCTION

CLIENT



土木工程拓展署 CEDD Civil Engineering and Development Department

CONSULTANT

AECOM Asia Company Ltd. www.aecom.com

SUB-CONSULTANTS

ISSUE/REVISION

Α	NOV. 20	REVISED LAYOUT	CC
-	OCT. 20	FIRST ISSUE	CC
l/R 修訂	DATE ^{日期}	DESCRIPTION 内容摘要	CHK. 複核

STATUS

DIMENSION UNIT

SCALE A11:500

METRES

KEY PLAN A1 1:20000



PROJECT NO.

CONTRACT NO.

60507694

CE 69/2015 (CE)

SHEET TITLE

LOCATION OF RECEPTOR SITE FOR THE TRANSPLANTED PLANTS OF CONSERVATION IMPORTANCE

SHEET NUMBER

60507694/Z47/FIGURE 3

Annex I

Cumulative Statistics on Exceedances, Environmental Complaints, Notification of Summons and Status of Prosecutions

Table I1Cumulative Statistics on Exceedances

		Total No. recorded in this reporting period (1)	Total No. recorded since project commencement
Air Quality (1-hr TSP)	Action	0	0
	Limit	0	0
Noise	Action	2	61
	Limit	0	0
Water Quality	Action	0	0
	Limit	0	0
Marine Ecology	Action	0	0
	Limit	0	0

Remark:

(1) Exceedances, which are not project related, are not shown in this table.

Table I2Cumulative Statistics on Complaints, Notifications of Summons and
Successful Prosecutions

Contract No.	Reporting Period		Cumulative Statistic	5
	-	Complaints	Notifications of	Prosecutions
			Summons	
Contract 1	This Reporting	0	0	0
	Period (1 – 31			
	May 2022)			
	Total no. received	106	0	0
	since project			
	commencement			
Contract 2	This Reporting	0	0	0
	Period (1 - 31			
	May 2022)			
	Total no. received	0	0	0
	since project			
	commencement			
Contract 3	This Reporting	3	0	0
	Period (1 – 31			
	May 2022)			
	Total no. received	18	0	0
	since project			
	commencement			
Contract 7	This Reporting	0	0	0
	Period (1 - 31			
	May 2022)			
	Total no. received	0	0	0
	since project			
	commencement			

Annex J

Monitoring Schedule for the Next Reporting Period

Tung Chung New Town Extension (East) Air Quality and Noise Monitoring Schedule (June 2022)

Sunday	Monday			Thursday		Saturday
			1-Jun	2-Jun	3-Jun	4-Jun
						Air Quality and Noise Monitoring
5-Jun	6-Jun	7-Jun	8-Jun	9-Jun	10-Jun	11-Jun
					Air Quality and Noise Monitoring	
12-Jun	13-Jun	14-Jun	15-Jun	16-Jun	17-Jun	18-Jun
				Air Quality and Noise Monitoring		
19-Jun	20-Jun	21-Jun	22-Jun	23-Jun	24-Jun	25-Jun
			Air Quality and Noise Monitoring			
26-Jun	27-Jun	28-Jun	29-Jun	30-Jun		
		Air Quality and Noise Monitoring				

Tung Chung New Town Extension (East) Impact Marine Water Quality Monitoring (WQM) Schedule (June 2022)

Impact Marine Water Quality Monitoring (WQM) Schedule (June 2022)								
Sunday	Monday	Tuesday			Friday	Saturday		
			1-Jun	2-Jun	3-Jun	4-Jun		
			ebb tide 12:28 - 15:58 flood tide 5:19 - 8:49		ebb tide 13:38 - 17:08 flood tide 6:12 - 9:42			
5-Jun	6-Jun	7-Jun	8-Jun	9-Jun	10-Jun	11-Jun		
	ebb tide 15:45 - 18:45 flood tide 3:22 - 6:52		ebb tide 6:45 - 9:54 flood tide 11:11 - 14:41		ebb tide 8:07 - 11:37 flood tide 14:03 - 17:33			
12-Jun	13-Jun	14-Jun	15-Jun	16-Jun	17-Jun	18-Jun		
	ebb tide 10:14 - 13:44 flood tide 3:27 - 6:57		ebb tide 11:49 - 15:19 flood tide 4:46 - 8:16		ebb tide 13:29 - 16:59 flood tide 6:17 - 9:47			
19-Jun	20-Jun	21-Jun	22-Jun	23-Jun	24-Jun	25-Jun		
	ebb tide 4:19 - 7:49 flood tide 9:15 - 12:45		ebb tide 6:45 - 10:15 flood tide 12:03 - 15:33		ebb tide 8:31 - 12:01 flood tide 14:40 - 18:10			
26-Jun	27-Jun	28-Jun	29-Jun	30-Jun				
	ebb tide 10:27 - 13:57 flood tide 17:34 - 21:04		ebb tide 11:38 - 15:08 flood tide 18:52 - 22:22					

Remark:

Pickup time and place of 1st tide: 15 min before tidal window at Sham Tseng pier Pickup time and place of 2nd tide: 15 min before tidal window at Tung Chung pier

Tung Chung New Town Extension (East) Soft Shore Ecological Monitoring Schedule (June 2022)

Sunday	Monday	Tuesday		Thursday	Friday	Saturday
Ounday	Monday	Tucsuay	1-Jun	2-Jun		4-Jun
5 hus	C. hur	7	0 hur	0. hu	40 hu	14 hm
5-Jun	6-Jun	7-Jun	8-Jun	9-Jun	10-Jun	11-Jun
12-Jun	13-Jun	14-Jun	15-Jun	16-Jun	17-Jun	18-Jun
		Soft Shore Monitoring at	Soft Shore Monitoring at			
		Tung Chung Bay	Tung Chung Bay			
19-Jun	20-Jun	21-Jun	22-Jun	23-Jun	24-Jun	25-Jun
	07.1	00.1	00.1	00.1		
26-Jun	27-Jun	28-Jun	29-Jun	<u> 30-Jun</u>		
	Soft Shore Monitoring at	Soft Shore Monitoring at				
	Tai Ho Bay	Tung Chung Bay				
	i ai no Bay	Tung Chung Bay				